Abbreviated Notice of Resource Area Delineation (ANRAD)

for 1 Paddock Lane, Franklin, MA 02038

DATE:

March 2, 2023

PREPARED FOR (APPLICANT):

Nabih Younis 1 Paddock Lane Franklin, MA 02038

PREPARED BY (REPRESENTATIVE):

Goddard Consulting LLC 291 Main Street, Suite 8 Northborough, MA 01532

ADDRESSED TO:

Franklin Conservation Commission 355 E. Central Street Franklin, MA 02038 Franklin Conservation Commission 355 E. Central Street Franklin, MA 02038 March 2, 2023

RE: Abbreviated Notice of Resource Area Delineation (ANRAD) 1 Paddock Lane, Franklin MA 02038 (Map: 211, Lot: 118)

Dear Franklin Conservation Commission,

Goddard Consulting, LLC is pleased to submit this Abbreviated Notice of Resource Area Delineation (ANRAD) on behalf of the applicant, Nabih Younis, for the property addressed as 1 Paddock Lane, Franklin MA 02038 (Map: 211, Lot: 118). This ANRAD is being filed under the MA Wetlands Protection Act (the WPA) and the Franklin Wetlands Protection Bylaw (the Bylaw).

One original and one hard copy of the ANRAD application are enclosed, including two full-sized sets of plans, and six 11x17 sets of the site plans. The titles of all the documents enclosed are as follows:

- ANRAD (WPA Form 4a) Application Form
- ANRAD Wetland Fee Transmittal Form
- Copy of Checks
- Property Access Signature Form
- Affidavit of Service
- Notification to Abutters
- Certified Abutters List
- Wetland Border Report, Goddard Consulting, LLC, 3/10/2022
- USGS of Site Locus, Goddard Consulting LLC, 3/10/2022
- Orthophoto of the Locus Site, Goddard Consulting LLC, 3/10/2022
- A.N.R.A.D. Plan of Land in Franklin, MA, Colonial Engineering, Inc., 2/16/2023

On March 10, 2022, the wetland resources were delineated on land located at 1 Paddock Lane in Franklin, MA 02038 (Map: 211, Lot: 118). The wetland border was flagged using the criteria in the most recent edition of MA Wetland Protection Act (WPA) and Regulations 310 CMR 10.00 et al and the local Wetland Protection Bylaw. Hydric soil indicators, vegetation changes, hydrological indicators, and topography were all considered for delineation purposes. The attached Wetland Border Report provides a description of the wetland resource areas and contains DEP Bordering Vegetated Wetland Delineation Field Data Forms (reference *Wetland Border Report*, Goddard Consulting LLC, 3/10/2022).

Existing Conditions

One Bordering Vegetated Wetland (BVW) and one enclosed upland island were delineated on site. The BVW was delineated with flag series WF 1-50. This wetland is dominant in red maple, highbush blueberry, arrowwood, spicebush, sweet pepperbush, poison ivy, skunk cabbage, and wetland ferns. Department of Environmental Protection BVW field data forms were documented

at wetland flag # GC-24. The upland island was delineated with flag series UA 1-15. This area contained more than 50% upland vegetation dominant in oak and white pine.

According to the Mass GIS data layers for NHESP, this site is not located within Estimated and/or Priority Habitat of Rare Wildlife. The site is not located in an Area of Critical Environmental Concern (ACEC), within 200-ft of a mapped river or within a FEMA flood zone. There are no mapped potential or certified vernal pools on site; however, there is one mapped potential vernal pool located north of the property (off-site).

Please feel free to contact us if you have any questions.

Sincerely,

Goddard Consulting, LLC

With Maslanka

Mitch Maslanka

Wetland Scientist

Cc:

- MassDEP Central Regional Office, Wetlands Division. 8 New Bond Street, Worcester, MA 01606
- Nabih Younis, 1 Paddock Lane, Franklin MA 02038



Important: When filling out forms on the computer, use only the tab key to move your cursor - do not use the return

key.

Massachusetts Department of Environmental ProtectionBureau of Resource Protection - Wetlands

WPA Form 4A – Abbreviated Notice of **Resource Area Delineation**

Massachusetts Wetlands Protection Act M.G.L. c. 131, §40 & Franklin Wetland Protection Bylaw (Codebook, Chapter 181)

Prov	ided by MassDEP:
	MassDEP File Number
	Document Transaction Number
	Franklin
	City/Town

A. General Information

1 Paddock Lane	Franklin	MA
a. Street Address	b. City/Town	c. Zip Code
Lagge day and Lagarge day	42.12837	71.44142
Latitude and Longitude:	d. Latitude	e. Longitude
211	118	
f. Assessors Map/Plat Number	g. Parcel /Lot Numb	er
. Applicant:		
Nabih	Younis	
a. First Name	b. Last Name	
c. Organization		
1 Paddock Lane		
d. Mailing Address		
Franklin	MA	02038
e. City/Town	f. State	g. Zip Code
(508) 259-5148	yes4solar@aol.com	
h. Phone Number i. Fax Number	j. Email Address	
h. Phone Number i. Fax Number . Property owner (if different from applicant):	. Check if more	e than one owner (attach additional and contact information)
	. Check if more	
. Property owner (if different from applicant)	. Check if more sheet with names	
a. First Name	. Check if more sheet with names	
a. First Name c. Organization	. Check if more sheet with names	
a. First Name c. Organization d. Mailing Address	Check if more sheet with names b. Last Name	and contact information)
a. First Name c. Organization d. Mailing Address e. City/Town	Check if more sheet with names b. Last Name f. State	and contact information)
a. First Name c. Organization d. Mailing Address e. City/Town h. Phone Number i. Fax Number	Check if more sheet with names b. Last Name f. State	and contact information)
a. First Name c. Organization d. Mailing Address e. City/Town h. Phone Number i. Fax Number Representative (if any):	check if more sheet with names b. Last Name f. State j. Email Address	g. Zip Code
a. First Name c. Organization d. Mailing Address e. City/Town h. Phone Number i. Fax Number Representative (if any): Mitch	Theck if more sheet with names b. Last Name f. State j. Email Address Maslanka	g. Zip Code
a. First Name c. Organization d. Mailing Address e. City/Town h. Phone Number i. Fax Number Representative (if any): Mitch a. Contact Person First Name	Theck if more sheet with names b. Last Name f. State j. Email Address Maslanka	g. Zip Code
a. First Name c. Organization d. Mailing Address e. City/Town h. Phone Number i. Fax Number Representative (if any): Mitch a. Contact Person First Name Goddard Consulting LLC c. Organization 291 Main Street, Suite 8	Theck if more sheet with names b. Last Name f. State j. Email Address Maslanka	g. Zip Code
a. First Name c. Organization d. Mailing Address e. City/Town h. Phone Number i. Fax Number Representative (if any): Mitch a. Contact Person First Name Goddard Consulting LLC c. Organization 291 Main Street, Suite 8 d. Mailing Address	f. State j. Email Address Maslanka b. Contact Person Last N	g. Zip Code
a. First Name c. Organization d. Mailing Address e. City/Town h. Phone Number i. Fax Number Representative (if any): Mitch a. Contact Person First Name Goddard Consulting LLC c. Organization 291 Main Street, Suite 8 d. Mailing Address Northborough	Theck if more sheet with names b. Last Name f. State j. Email Address Maslanka b. Contact Person Last N	g. Zip Code
a. First Name c. Organization d. Mailing Address e. City/Town h. Phone Number Representative (if any): Mitch a. Contact Person First Name Goddard Consulting LLC c. Organization 291 Main Street, Suite 8 d. Mailing Address Northborough e. City/Town	f. State Maslanka b. Contact Person Last N MA f. State	g. Zip Code ame 01532 g. Zip Code
a. First Name c. Organization d. Mailing Address e. City/Town h. Phone Number i. Fax Number Representative (if any): Mitch a. Contact Person First Name Goddard Consulting LLC c. Organization 291 Main Street, Suite 8 d. Mailing Address Northborough	Theck if more sheet with names b. Last Name f. State j. Email Address Maslanka b. Contact Person Last N	g. Zip Code ame 01532 g. Zip Code

Note: Before completing this form consult your local Conservation Commission

regarding any municipal bylaw or ordinance.

Fees will be calculated for online users.

Total WPA Fee Paid (from attached ANRAD Wetland Fee Transmittal Form):

\$200 + \$625 (Bylaw) \$87.50 \$112.50 + \$625 (Bylaw) a. Total Fee Paid b. State Fee Paid c. City/Town Fee Paid



Massachusetts Department of Environmental Protection Bureau of Resource Protection - Wetlands

WPA Form 4A – Abbreviated Notice of Resource Area Delineation

Massachusetts Wetlands Protection Act M.G.L. c. 131, §40 & Franklin Wetland Protection Bylaw (Codebook, Chapter 181)

Provide	ed by MassDEP:
M	assDEP File Number
D	ocument Transaction Number
F	ranklin
С	ity/Town

B. Area(s) Delineated

1.	Rordering \	√egetated Wetland (BVW)	1,250 Linear Feet	
١.	Bordering	vegetated vveitarid (DVVV)	Linear Feet of Boundary Deline	ated
2.	2. Check all methods used to delineate the Bordering Vegetated Wetland (BVW) boun			
	a. Ma	ssDEP BVW Field Data Form (attach	ned)	
	b. Oth	ner Methods for Determining the BVV	V boundary (attach docum	entation):
	1. 🗌	50% or more wetland indicator plan	ts	
	2. 🗌	Saturated/inundated conditions exis	st	
	3.	Groundwater indicators		
	4.	Direct observation		
	5. 🗌	Hydric soil indicators		
	6.	Credible evidence of conditions price	or to disturbance	
3.	Indicate an	y other resource area boundaries tha	at are delineated:	
a. F	Resource Area			b. Linear Feet Delineated
c. F	Resource Area			d. Linear Feet Delineated

C. Additional Information

Applicants must include the following plans with this Abbreviated Notice of Resource Area Delineation. See instructions for details. **Online Users:** Attach the Document Transaction Number (provided on your receipt page) for any of the following information you submit to the Department.

- ANRAD (Delineation Plans only)
- 2. SGS or other map of the area (along with a narrative description, if necessary) containing sufficient information for the Conservation Commission and the Department to locate the site. (Electronic filers may omit this item.)
- 3. Plans identifying the boundaries of the Bordering Vegetated Wetlands (BVW) (and/or other resource areas, if applicable).
- 4. 🖂 List the titles and final revision dates for all plans and other materials submitted with this Abbreviated Notice of Resource Area Delineation.

wpaform4a.doc • rev. 12/11 Page 2 of 4



Massachusetts Department of Environmental ProtectionBureau of Resource Protection - Wetlands

WPA Form 4A – Abbreviated Notice of Resource Area Delineation

Massachusetts Wetlands Protection Act M.G.L. c. 131, §40 & Franklin Wetland Protection Bylaw (Codebook, Chapter 181)

Pro	vided by MassDEP:
	MassDEP File Number
	Document Transaction Number
	Franklin City/Town

D. Fees

The fees for work proposed under each Abbreviated Notice of Resource Area Delineation must be calculated and submitted to the Conservation Commission and the Department (see Instructions and Wetland Fee Transmittal Form).
1. Tee Exempt: No filing fee shall be assessed for projects of any city, town, county, or district of the Commonwealth, federally recognized Indian tribe housing authority, municipal housing authority, or the Massachusetts Bay Transportation Authority.
Applicants must submit the following information (in addition to the attached Wetland Fee Transmittal Form) to confirm fee payment:

120	2/24/23
2. Municipal Check Number	3. Check date
122	2/24/23
4. State Check Number	5. Check date
Nabih	Younis
6. Payor name on check: First Name	7. Payor name on check: Last Name

wpaform4a.doc • rev. 12/11 Page 3 of 4



Massachusetts Department of Environmental Protection Bureau of Resource Protection - Wetlands

WPA Form 4A – Abbreviated Notice of Resource Area Delineation

Massachusetts Wetlands Protection Act M.G.L. c. 131, §40 & Franklin Wetland Protection Bylaw (Codebook, Chapter 181)

ΌV	ided by MassDEP:
	MassDEP File Number
	Document Transaction Number
	Franklin
	City/Town

E. Signatures

I certify under the penalties of perjury that the foregoing Abbreviated Notice of Resource Area Delineation and accompanying plans, documents, and supporting data are true and complete to the best of my knowledge. I understand that the Conservation Commission will place notification of this Notice in a local newspaper at the expense of the applicant in accordance with the wetlands regulations, 310 CMR 10.05(5)(a).

I further certify under penalties of perjury that all abutters were notified of this application, pursuant to the requirements of M.G.L. c. 131, § 40. Notice must be made in writing by hand delivery or certified mail (return receipt requested) to all abutters within 100 feet of the property line of the project location.

I hereby grant permission, to the Agent or member of the Conservation Commission and the Department of Environmental Protection, to enter and inspect the area subject to this Notice at reasonable hours to evaluate the wetland resource boundaries subject to this Notice, and to require the submittal of any data deemed necessary by the Conservation Commission or Department for that evaluation.

I acknowledge that failure to comply with these certification requirements is grounds for the Conservation Commission or the Department to take enforcement action.

Mpi	2/23/23
Signature of Applicant (Nabih Younis)	2. Daté /
3. Signature of Property Owner (if different)	4. Date
Mitch Mosburka	2/23/23
Signature of Representative (Mitch Maslanka of Goddard Consulting LLC)	6. Date

For Conservation Commission:

Two copies of the completed Abbreviated Notice of Resource Area Delineation (Form 4A), including supporting plans and documents; two copies of the ANRAD Wetland Fee Transmittal Form; and the city/town fee payment must be sent to the Conservation Commission by certified mail or hand delivery.

For MassDEP:

One copy of the completed Abbreviated Notice of Resource Area Delineation (Form 4A), including supporting plans and documents; one copy of the ANRAD Wetland Fee Transmittal Form; and a copy of the state fee payment must be sent to the MassDEP Regional Office (see Instructions) by certified mail or hand delivery. (E-filers may submit these electronically.)

The original and copies must be sent simultaneously. Failure by the applicant to send copies in a timely manner may result in dismissal of the Notice of Intent.

Important: When filling out forms on the computer, use only the tab key to move your cursor do not use the



return key.



□ Online users: check box if fee exempt.

Massachusetts Department of Environmental ProtectionBureau of Resource Protection - Wetlands

ANRAD Wetland Fee Transmittal Form

Massachusetts Wetlands Protection Act M.G.L. c. 131, §40

Α.	App	licant Inform	nation		
1.	Location	on of Project:			
	1 Pado	dock Lane		Franklin	
		t Address		b. City/Town	
	\$87.50)		122	
	c. Fee a	mount		d. Check number	
2.	Applic	ant:			
	Nabih Younis				
	a. First l	Name	b. Last Name	C.	Company
		dock Lane			
		ng Address			
	Frankl			MA	02038
	e. City/T			f. State	g. Zip Code
		59-5148 e Number			
	11. 1 11011	e Number			
3.	Prope	rty Owner (if differ	ent):		
	a. First l	Name	b. Last Name		Company
	d. Mailir	ng Address			
	e. City/1	own		f. State	g. Zip Code
	h. Phon	e Number			
B	Fees				
٠.		•			
app Are	olicable	project type). The	maximum fee for eac	e Area Delineation include h ANRAD, regardless of th a single-family house a	the number of Resource
	Borde	ring Vegetated We	etland Delineation Fee	:	
	1. 🛛	single family	1,250 Liner Feet	x \$2.00 =	\$200 (Max Fee Reached)
	2. 🗌	house project all other	a. feet of BVW	x \$2.00 =	b. Fee for BVW
		projects	a. feet of BVW	x \$2.00 =	b. Fee for BVW
	Other	Resource Area (e.	.g., bank, riverfront are	ea, etc.):	
	3. 🗌	single family			
	4. 🗍	house project all other	a. linear feet	x \$2.00 =	b. Fee
	4. 🗀	projects	a. linear feet	x \$2.00 =	b. Fee
			Total Fee	for all Resource Areas:	\$200 + \$625 (Bylaw) Fee
			5	State share of filing fee:	\$87.50 5. 1/2 of total fee less \$12.50
			City/T	own share of filing fee:	\$112.50 + \$625 (Bylaw)
			Oity/ i	Stril Silais of filling 155.	C 1/2 of total for mine \$10 FO

6. 1/2 of total fee **plus** \$12.50



Massachusetts Department of Environmental Protection

Bureau of Resource Protection - Wetlands

ANRAD Wetland Fee Transmittal Form

Massachusetts Wetlands Protection Act M.G.L. c. 131, §40

C. Submittal Requirements

a.) Send a copy of this form, with a check or money order for the state share of the fee, payable to the Commonwealth of Massachusetts, to:

Department of Environmental Protection Box 4062 Boston, MA 02211

- b.) **To the Conservation Commission:** Send the Abbreviated Notice of Resource Area Delineation; a **copy** of this form; and the city/town fee payment.
- c.) **To DEP Regional Office**: Send one copy of the Abbreviated Notice of Resource Area Delineation (and any additional documentation required as part of a Simplified Review Buffer Zone Project); a **copy** of this form; and a **copy** of the state fee payment. (E-filers of Notices of Intent may submit these electronically.)

LOCAL FILING FEE CALCULATION WORKSHEET

1.	NOTICE OF INTENT (NOI)
1.1.	New Individual Single Family Home (SFH) \$200.00 This includes all projects associated with a SFH
1.2.	Work Associated with Existing Residential Property \$50.00 Above-ground pools, fences or other incidental projects involving land distruptors that are not envered by the MP74
1.3.	involving land disturbance that are not covered by the MBZA Control of Nuisance Vegetation \$50.00 This category shall not apply to any non-natural deposition of material e.g. vegetative debris
1.4.	Subdivisions
	Base Fee \$600.00 Infrastructure in Buffer Zone or Resource Area Roads linear feet x \$2.00 = *Drainage Structures X \$10.00 each = Wetland Resource Area Disturbedsquare feet x \$0.50=
	(If single family homes are proposed as part of a subdivision application, for each house in jurisdiction, individual NOI fees will apply.)
1.5. I	Multifamily Dwellings, including Condominium Units:MFDU x \$100.00
1.6.	Commercial/Industrial
	Base Fee \$600.00 Infrastructure in Buffer Zone or Resource Area

	*Drainage Structures X \$10.0 Wetland Resource Area Disturbed square to		= = = =
2.	REQUEST FOR DETERMINATION (RDA)		\$100.00
3.	MINOR BUFFER ZONE ACTIVITY (MBZA)		\$50.00
4.	ABBREVIATED NOTICE OF RESOURCE AREA DE (ANRAD) \$0.50/foot/resource		ION = \$625
_		e area.	<u> </u>
5.	OTHER PERMITS/SERVICES		
	Order of Conditions Extension Certificate of Compliance Request Certificate Re-Inspection Status Letter for Financial Institution Permit Amendment	\$50.00 \$50.00 \$50.00 \$100.00 \$100.00	
6.	FILING FEE CALCULATION		
	Town Share of State Fees (See NOI Wetland Fee Transmittal Form) Local Filing Fee Calculated Above TOTAL Due Town of Franklin (Check No.1)	\$_ <u>\$</u>	112.50 6625 6737.50
	State Share of Filing Fee (See NOI Wetland Fee Transmittal Form) TOTAL Due DEP (Check No. 2)	\$	\$87.50

7. ADVERTISING FEE (Check No. 3)

TBD

The fee will be the exact amount the newspaper charges for that specific advertisement. Once the advertisement is placed with the paper, by the Conservation Commission, the applicant will be notified of the cost and will be expected to submit a check for that exact amount, payable to the Town of Franklin, to the Conservation Department prior to the first hearing.

^{*}Drainage structures: catch basins, manholes, leaching basins, gutter inlet or any other man-made structure (other than a pipe) for purposes of controlling drainage.

PROPERTY ACCESS SIGNATURE FORM

I hereby request that the Franklin Conservation Commission review this NOI/RDA/ANRAD application. I (we) grant authority to the Franklin Conservation Commission members and agents to go onto my (our) property solely for purposes directly related to the inspection and approval of this application and for follow-up compliance with the permit conditions.

Signature of Property Owner

AFFIDAVIT OF SERVICE

Under the Massachusetts Wetlands Protection Act And the Franklin Wetlands Protection Bylaw

(To be submitted to the Massachusetts Department of Environmental Protection and the Franklin Conservation Commission when filing an Abbreviated Notice of Resource Area Delineation)

I, <u>Mitch Maslanka</u> hereby certify under the pains and penalties of perjury that on <u>3/2/2023</u>, I gave Notification to Abutters in compliance with second paragraph of Massachusetts General Laws Chapter 131, Section 40 in connection with the following matter:

An Abbreviated Notice of Resource Area Delineation filed under the Massachusetts Wetlands Protection Act by <u>Nabih Younis</u> with the Franklin Conservation Commission on <u>3/2/2022</u> for property located at <u>1 Paddock Lane (Map: 211, Lot: 118)</u>, Franklin, MA.

The Notification to Abutters form and list of the abutters to whom it was given and their addresses are attached to the Affidavit of Service.

Mitch Mashrba	3/2/2023
Signature	Date

NOTIFICATION TO ABUTTERS

Under the Massachusetts Wetlands Protection Act And The Franklin Wetlands Protection Bylaw

In accordance with the second paragraph of Massachusetts General Laws Chapter 131, Section 40, you are hereby notified of the following proposed project:

Nabih Younis has filed an Abbreviated Notice of Resource Area Delineation with the Franklin Conservation Commission on 3/2/2023 for the confirmation of wetland resource area boundaries at 1 Paddock Lane (Map: 221, Lot: 118), under the Wetlands Protection Act (M.G.L c.131 §40).

Copies of the Abbreviated Notice of Resource Area Delineation may be examined during regular office hours at 291 Main Street, Suite 8, Northborough, MA 01532.

Copies may also be examined by contacting the Franklin Conservation Department located at 355 East Central Street, Franklin, MA, (508) 520-4929.

Notice of the public hearing including the date, time, and place will be published at least five (5) days in advance in the Milford Daily News.

Notice of the public hearing including the date, time, and place will be posted in the Franklin Town Hall at least forty eight (48) hours in advance of the public hearing.

The public hearing will be held on Wednesday, March 22, 2023, at 7pm, via Zoom, and can be accessed through the Conservation Commission agenda for that night, which will be posted on the Town's website 48 hours prior to the meeting. Please call the Conservation Department at (508) 520-4929 if you have any questions.

You may also contact the Massachusetts Department of Environmental Protection, Central Regional Office, Worcester, MA at (508) 792-7650.

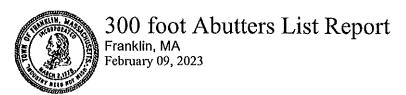




This information is believed to be correct but is subject to change and is not warrantied.

1 PADDOCK LN - 300' ABUTTERS





Subject Property:

Parcel Number:

211-118-000

CAMA Number:

211-118-000-000

Property Address: 1 PADDOCK LN

Mailing Address: YOUNIS NABIH

1 PADDOCK LN

FRANKLIN, MA 02038

Δ	hı	ıŧ	ŧσ	rs	
л	_	4.	ᇿ	13	١

Parcel Number:

211-001-000

CAMA Number:

211-001-000-000

Property Address: 140 BEECH ST

Parcel Number: CAMA Number: 211-001-001 211-001-001-000

Property Address: 2 JOSEPH CIR

Parcel Number:

211-006-000

CAMA Number:

211-006-000-000

Property Address: 3 JOSEPH CIR

Parcel Number:

211-007-000

CAMA Number:

211-007-000-000

Property Address: 1 JOSEPH CIR

Parcel Number:

211-008-000 211-008-000-000

CAMA Number:

Property Address: 150 BEECH ST

Parcel Number: **CAMA Number:** 211-009-000

Property Address: 152 BEECH ST

211-009-000-000

Parcel Number:

211-010-000

CAMA Number: Property Address: BEECH ST

211-010-000-000

Parcel Number: CAMA Number:

211-011-000 211-011-000-000

Property Address: 154 BEECH ST

Parcel Number:

211-012-000

CAMA Number: Property Address: 160 BEECH ST

211-012-000-000

Parcel Number:

211-013-000

CAMA Number: Property Address: 166 BEECH ST

211-013-000-000

Mailing Address: HARTY WILLIAM HARTY KAREN

140 BEECH ST

FRANKLIN, MA 02038

Mailing Address: OLEARY BUILDERS INC

65 KIM PLACE

HOLLISTON, MA 01746

Mailing Address: DICKINSON CHARLES W DICKENSON

KERI L

3 JOSEPH CIR

FRANKLIN, MA 02038

Mailing Address: RIU MICHAEL J CARLUCCI LAURIE A

1 JOSEPH CIR

FRANKLIN, MA 02038

Mailing Address: SALEK CLEMENT 150 BEECH ST

FRANKLIN, MA 02038

Mailing Address: QUINBY DEAN B QUINBY ELIZABETH R

152 BEECH ST FRANKLIN, MA 02038

Mailing Address: DEVINE WILLIAM

152 A BEECH ST FRANKLIN, MA 02038

Mailing Address: QUINN ROBERT

154 BEECH ST

FRANKLIN, MA 02038

Mailing Address: DIGIACOMO STEPHEN DIGIACOMO

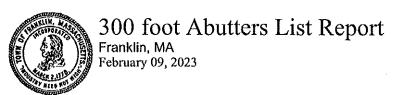
BLANCA

160 BEECH ST FRANKLIN, MA 02038

Mailing Address: PAGE MATTHEW J & KRISTEN M

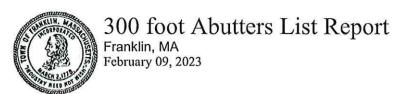
42 CYPRESS ST MEDFIELD, MA 02052





Parcel Number: 211-014-000 Mailing Address: FITZGERALD DAVID S & SARA D B TRS CAMA Number: 211-014-000-000 DAVID & SARA FITZGERALD TRUST Property Address: BEECH ST 9 LAUREL AVENUE NORTHBORO, MA 01532 Parcel Number: 211-015-000 Mailing Address: SABBELLA SYAM K SABBELLA CAMA Number: 211-015-000-000 SANDHYA R Property Address: 171 BEECH ST 171 BEECH ST FRANKLIN, MA 02038 Parcel Number: 211-016-000 FRANKLIN TOWN OF Mailing Address: CAMA Number: 211-016-000-000 355 EAST CENTRAL STREET Property Address: PADDOCK LN FRANKLIN, MA 02038 Parcel Number: 211-017-000 Mailing Address: HOWARD EDDA V **CAMA Number:** 211-017-000-000 58 PALOMINO DR Property Address: 58 PALOMINO DR FRANKLIN, MA 02038 Parcel Number: 211-018-000 Mailing Address: SAXENA AKHIL SAXENA NIDHI CAMA Number: 211-018-000-000 62 PALOMINO DR Property Address: 62 PALOMINO DR FRANKLIN, MA 02038 Parcel Number: 211-019-000 Mailing Address: FRANKLIN TOWN OF CAMA Number: 211-019-000-000 355 EAST CENTRAL STREET Property Address: PALOMINO DR FRANKLIN, MA 02038 Parcel Number: 211-088-000 GILAR MARTIN GILAROVA RENATA Mailing Address: **CAMA Number:** 211-088-000-000 38 PALOMINO DR Property Address: 38 PALOMINO DR FRANKLIN, MA 02038 Parcel Number: 211-089-000 Mailing Address: BOKIL MANGESH M JOSHI AMRUTA J CAMA Number: 211-089-000-000 40 PALOMINO DR Property Address: 40 PALOMINO DR FRANKLIN, MA 02038 Parcel Number: 211-090-000 Mailing Address: JAMMULA GEETA CAMA Number: 211-090-000-000 **42 PALOMINO DR** Property Address: 42 PALOMINO DR FRANKLIN, MA 02038 Parcel Number: 211-105-000 Mailing Address: TIRUVEEDI VENKAT R TIRUVEEDI KALI **CAMA Number:** 211-105-000-000 **52 PALOMINO DR** Property Address: 52 PALOMINO DR FRANKLIN, MA 02038 Parcel Number: 211-116-000 Mailing Address: PITKE SAMEER PITKE VANDANA S **CAMA Number:** 211-116-000-000 54 PALOMINO DR Property Address: 54 PALOMINO DR FRANKLIN, MA 02038 Parcel Number: 211-118-000 Mailing Address: YOUNIS NABIH **CAMA Number:** 211-118-000-000 1 PADDOCK LN Property Address: 1 PADDOCK LN FRANKLIN, MA 02038





Parcel Number:

211-119-000

CAMA Number:

211-119-000-000

Property Address: 153 BEECH ST

Parcel Number:

211-120-000

CAMA Number: Property Address:

211-120-000-000 149 BEECH ST

Parcel Number:

211-121-000 CAMA Number:

Property Address: 145 BEECH ST

211-121-000-000

Parcel Number:

211-122-000

CAMA Number:

211-122-000-000 Property Address: 141 BEECH ST

Parcel Number:

211-123-000

CAMA Number:

211-123-000-000 139 BEECH ST

Property Address:

Parcel Number: CAMA Number:

211-127-000 211-127-000-000

Property Address: BEECH ST

Mailing Address:

GOODELL ROLAND J GOODELL SHERRI

153 BEECH ST

FRANKLIN, MA 02038

Mailing Address:

MIGA CHRISTOPHER P MIGA JOANNE

149 BEECH ST

FRANKLIN, MA 02038

Mailing Address:

BURKETT CHRISTINA M

145 BEECH ST

FRANKLIN, MA 02038

Mailing Address:

DEVERIX RICHARD DEVERIX BEVERLY

141 BEECH ST

FRANKLIN, MA 02038

ROY LAURIE A Mailing Address:

139 BEECH ST

FRANKLIN, MA 02038

Mailing Address:

FRANKLIN TOWN OF

355 EAST CENTRAL STREET

FRANKLIN, MA 02038

March 10, 2022

Nabih Younis 1 Paddock Lane Franklin, MA 02038

Re: Wetland Border Report 1 Paddock Lane, Franklin

Dear Client:

On March 10, 2022, the wetland resources were delineated on land located at the above referenced site (refer to enclosed locus maps). The wetland border was flagged using the criteria in the most recent edition of MA Wetland Protection Act (WPA) and Regulations 310 CMR 10.00 et al and the local Wetland Protection Bylaw. Hydric soil indicators, vegetation changes, hydrological indicators, and topography were all considered for delineation purposes.

One Bordering Vegetated Wetland (BVW) and two enclosed upland islands were delineated on site. The BVW was delineated with series GC 1-50. This wetland is dominant in red maple, highbush blueberry, arrowwood, spicebush, sweet pepperbush, poison ivy, skunk cabbage, and wetland ferns. Department of Environmental Protection BVW field data forms were documented at wetland flag # GC-24. The upland islands were flagged with series U1-5 and UA1-15. These areas contained more than 50% upland vegetation dominant in oak and white pine.

According to the Mass GIS data layers for NHESP, this site is not located within Estimated and/or Priority Habitat of Rare Wildlife and has no mapped vernal pools. The site is not located in an ACEC, within 200-ft of a mapped river or within a FEMA flood zone.

The Local Wetland Protection Bylaw and the MA Wetlands Protection Act take jurisdiction over BVW resources. In addition, these resource areas have a jurisdictional 100-foot Buffer Zone. Any work within the resource areas and/or 100-foot buffer zone requires a Request for Determination (RDA) or Notice of Intent (NOI) be filed with the Conservation Commission.

Goddard Consulting, LLC.

Mude Hayes

Nicole Hayes, PWS

Senior Wetland Scientist

Section I. Vegetation	than dominance test used (attach additional information) Observation Plot Number: GC-24	Transect Num	ber: Upgradient	Date of Delineat	ion: 10-Mar-22
Sample Layer and Plant Species	Scientific name	% Cover	% Dominance	Dominant Plant (yes or no)	Wetland Indicate Category*
Tree Layer				W	- · · · · · · · · · · · · · · · · · · ·
Shagbark hickory	Carya ovata	20%	29.0%	Yes	FACU
Red Maple	Acer rubrum	10%	14.5%	No	FAC*
Red Oak	Quercus rubra	36%	52.2%	Yes	FACU
Northern white oak	Quercus alba	3%	4.3%	No	FACU
<u>Sapling Layer</u>					
Shagbark hickory	Carya ovata	10%	100.0%	Yes	FACU
Shrub Layer					
Witch hazel	Hamamelis virginiana	36%	78.3%	Yes	FACU
Black birch	Betula lenta	10%	21.7%	Yes	FACU
Climbing Woody Vine					
<u>Ground Cover</u>					
Cinnamon fern	Osmundastrum cinnamomeum	10%	100.0%	Yes	FACW*
	after common plant name indicates stunted growth; ** indicates extrem	nely stunted growth			
Morphological Adaptations: 0	Description:				
* An asterisk after indicator status denotes wetlan	ds plants: plants listed in the Wetlands Protection Act (MGL c.131, s.40);	plants in the genus Sphagnum; o	or plants listed as FAC, FACW,	or OBL.	
Vegetation conclusion:					

Section II. Indi	icators of Hydro	logy		
Hydric Soil Inter	pretation			
1. Soil Survey				
		Soil Survey of No.: Woodbridge	yes rfolk and Suffolk Co	
Are field observa Remarks:	tions consistent w	ith soil survey?	√ yes	no
2. Soil Description Horizon A B	Depth (inches) 0-8 8-20	<u>Matrix Color</u> 10YR2/2 10YR5/4	Mottles Color or T	<u>Cexture</u>
Remarks:				
3. Other:				
Conclusion: Is so	oil hydric?	□ yes	s vno	,

Other Indicators of Hydrology: (check all that apply and describe) Site inundated:	
Depth to free water in observation hole:	
Depth to soil saturation in observation hole:	
Water marks:	
Drift Lines:	
Sediment deposits:	
Drainage patterns in BVW:	
Oxidized rhizoshperes:	
Water-stained leaves:	
Recorded data (stream, lake, or tidal gauge; aerial ph	oto; other):
Other:	
Vegetation and Hydrology Conclusion for Upgradient of GC-24 <u>yes</u>	<u>no</u>
Number of wetland indicator plants >= number of non-wetland plants	X
Wetland hydrology present:	¥
hydric soils present	X
other indicators of hydrology present	X
Sample location is in a BVW	X

Submit this form with the Request for Determination of Applicability or Notice of Intent

DEP Bordering Vegetated Wetland (310 CMR 10.55) Delineation Field Data Form

Prepared by: Goddard Consulting LLC Applicant: Younis Project location: 1 Paddock lane, Franklin DEP File #: Vegetation alone presumed adequate to delineate BVW boundary: fill out Section I only Check all that apply: Vegetation and other indicators of hydrology used to delineate BVW boundary: fill out Sections I and II Method other than dominance test used (attach additional information) Section I. Vegetation Observation Plot Number: GC-24 Transect Number: Downgradient Date of Delineation: 10-Mar-22 **Dominant Plant** Wetland Indicator Sample Layer and Plant Species Scientific name % Cover % Dominance (yes or no) Category* Tree Layer Red Maple Acer rubrum 63% 100.0% Yes FAC* Sapling Layer Red Maple Acer rubrum 10% 100.0% Yes FAC* Shrub Layer Elderberry Sambucus nigra 20% 87.0% Yes FACW* Highbush blueberry Vaccinium corymbosum 3% 13.0% No FACW* Climbing Woody Vine 20% FAC* Eastern poison ivy Toxicodendron radicans 100.0% Yes Ground Cover Cinnamon fern Osmundastrum cinnamomeum 20% 50.0% Yes FACW* skunk cabbage Symplocarpus foetidus 20% 50.0% Yes OBL* Remarks: * An asterisk after common plant name indicates stunted growth; ** indicates extremely stunted growth Morphological Adaptations: 0 Description: * An asterisk after indicator status denotes wetlands plants: plants listed in the Wetlands Protection Act (MGL c.131, s.40); plants in the genus Sphagnum; or plants listed as FAC, FACW, or OBL **Vegetation conclusion:**

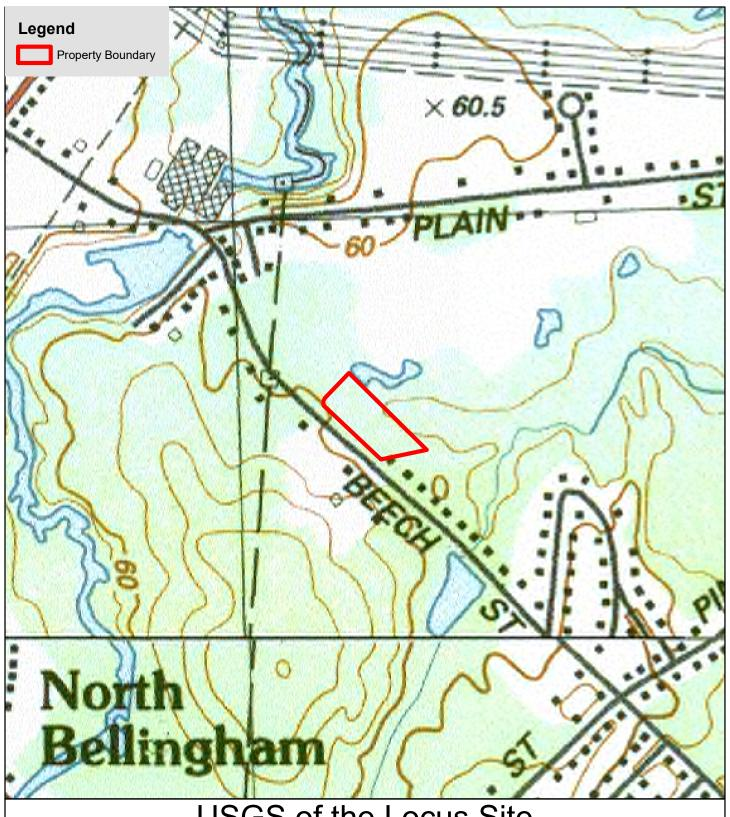
Number of dominant non-wetland indicator plants: 0

Is the number of dominant wetland plants equal to or greater than the number of dominant non-wetland plants? yes

Number of dominant wetland indicator plants: 6

Section II. Indi	icators of Hydro	logy		
Hydric Soil Inter	pretation			
1. Soil Survey				
	ed soil survey for title/date: map number: soil type mapped: ric soil inclusions:	Soil Survey of No Woodbridge	yes rfolk and Suffolk Co	
Are field observa Remarks:	tions consistent wi	ith soil survey?	/ yes	no
2. Soil Description Horizon O	Depth (inches) 0-10 10-20	<u>Matrix Color</u> 10YR2/1 10YR6/1	Mottles Color or T	<u>Cexture</u>
Remarks:				
3. Other:				
Conclusion: Is so	oil hydric?	-/ ye:	s no	

Other Indicators of Hydrology: (check all that apply and describe) Site inundated:				
Depth to free water in observation hole:				
Depth to soil saturation in observation hole:				
Water marks:				
Drift Lines:				
Sediment deposits:				
Drainage patterns in BVW:				
Oxidized rhizoshperes: within 6 inches				
Water-stained leaves:				
Recorded data (stream, lake, or tidal gauge; aerial photo; other):				
Other:				
_				
Vegetation and Hydrology Conclusion for Downgradient of GC-24				
Number of wetland indicator plants	<u>10</u>			
>= number of non-wetland plants X				
Wetland hydrology present:				
hydric soils present X				
other indicators of hydrology				
present X				
Sample location is in a BVW X Submit this form with the Request for Determination of Applicability or Notice of Intent				



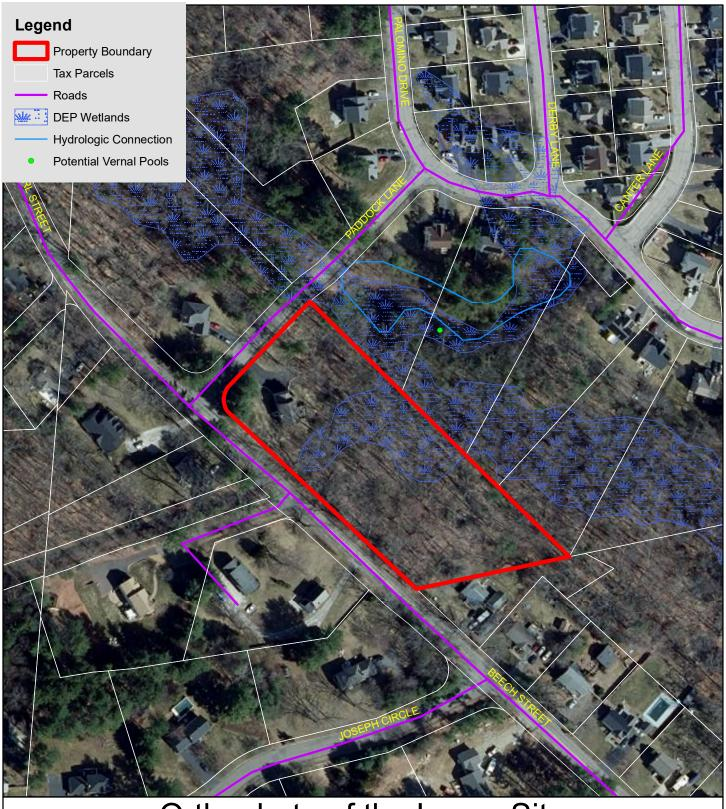
USGS of the Locus Site 1 Paddock Lane - Franklin, MA

(Map: 211, Parcel: 118)

Ν Date: 3/10/2022 Feet 175 350 700 1 inch = 500 feet

GIS Data Source: "Office of Geographic Information (MassGIS), Commonwealth of Massachusetts, MassIT"

GODDARD CONSULTING
Strategic Wetland Permitting



Orthophoto of the Locus Site 1 Paddock Lane - Franklin, MA

addock Lane - Franklin, M*F* (Map: 211, Parcel: 118)

N Date: 3/10/2022 Feet 0 50 100 200 1 inch = 150 feet

GIS Data Source: "Office of Geographic Information (MassGIS), Commonwealth of Massachusetts, MassIT"

GODDARD CONSULTING
Strategic Wetland Permitting