TRI-COUNTY REGIONAL VOCATIONAL TECHNICAL HIGH SCHOOL 147 POND ST FRANKLIN, MA 02038



NOTICE OF INTENT

Pursuant to M.G.L c. 131 **§40** & Franklin Wetland Protection Bylaws Chapter 181

Submitted to:

Town of Franklin Conservation Commission Massachusetts Department of Environmental Protection

Prepared for:

Karen Maguire-School Superintendent Tri-county Regional Vocational Technical High School 147 Pond St Franklin, MA 02038

Prepared by:

Stephen Powers PE Samiotes Consultants, Inc. 20 A Street Framingham, MA 01701

Architect:

Drummey Rosane Anderson, Inc. 260 Charles Street Studio 300 Waltham, MA 02453

Land Surveyor:

Samiotes Consultants, Inc. 20 A Street Framingham, MA 01701

Wetland Scientist:

Environmental Consulting & Restoration, LLC 26 Union St Plymouth, MA 02360



TRI-COUNTY VOCATIONAL HIGH SCHOOL PROJECT NARRATIVE

1.0 Introduction

The existing Tri-County Regional Vocational school site, located at 147 Pond Street in Franklin, The existing school building, constructed in 1977, is a multi-level steel framed, masonry clad building of approximately 285,000 square feet. The site is approximately 60.5 acres. There have been no additions.

The property is abutted by single family residences to the North and West. Larger condominium complex is located to the South/Southeast of the existing site. An open, wooded lot owned by the Town's Affordable Housing Trust is located to the east. The existing site has frontage along both Pond and Old West Central Street. The site slopes downgradient 80-100 feet in height from north/northwest to south/southwest, with the high point northeast of the property and the low point(s) at the bordering vegetated wetlands resource areas along the south and southwest portions of the site. All proposed development will occur on the northern/eastern sides of the wetlands delineation.

The Tri-County High School development will include a new a compact, three-story, rectangular design fitting into the available buildable area into the sloping behind the existing school. The building will be located on a newly created level area and will be accessed by both the existing driveway and a new access drive from the existing access road. The main entrance will be the focal point of the new entrance drive; framed by the three-story vertical stair tower and sloping roof of the library/learning commons. The proposed site include reconfigured athletic fields, parking/drive aisles, pedestrian connectivity (via sidewalks), landscaping, new utilities and a proposed stormwater management system designed in accordance with the Massachusetts DEP Stormwater Standards, as well as the Town of Franklin Stormwater Bylaw.

1.1 Existing Conditions

The Plan entitled T-1 "Topographic Plan of Land" (by Samiotes Consultants, Inc. last revised March 18, 2024 illustrates the existing conditions, topography, wetland resource areas, vegetation/trees, and hardscape areas using field survey data.

1.2 Regional Context

Land use surrounding the property is a single-family and multi-home residential area, with an open wooded lot located to the East of the school. SKCE-001 (Site Locus Plan) in the Appendix depicts the context of the property in relation to the neighborhood.

1.3 Resource Areas

On March 23, 2023 and February 1, 2024, Brad Holmes of ECR delineated the wetland resource areas throughout the property. The limits of the wetland resource areas are represented on the Topographic Plan of Land, noted in Section 1.1, and was used as the base plan in developing the proposed site improvements.

Wetlands were delineated in accordance with the procedures established in the Massachusetts Wetlands Protection Act Regulations (310 CMR 10.00) and the Town of Franklin Wetlands Bylaw. Numbered and sequence flags were placed in the field to identify the limit of wetland resource area.

A copy of the reports and data sheets are included in the Appendix.

Tri-County Vocational High School Notice of Intent - Project Narrative March 21, 2024 Page 1 of 9

An Abbreviated Notice of Resource Area Delineation (ANRAD) is currently on file with the Town, with an anticipated Order of Resource Area Delineation (ORAD) being issued in April 2024.

1.4 Wetland Resource Areas

The project site was found to contain a Bordering Vegetated Wetland (BVW) and Isolated Vegetated Wetlands (IVW) within the property limits and adjacent to the site. This wetland resource areas, delineated by flags:

- BVW A1 to A30
- BVW B1 to B40
- IVW C1 to C12
- BVW D1 to D17
- BVW F1 to F25
- IVW G1 to G13
- IVW 200-219 (Stormwater basin Local jurisdictional resource area per bylaw only, not subject to MADEP WPA)
- IVW SW1-SW106; BA1-BA9 (Stormwater basin Local jurisdictional resource area per bylaw only, not subject to MADEP WPA)

The "A" through "D" wetlands are located to the southwest of the school and the "G" and "F" wetlands are located within the northwestern portion of the site. Local jurisdictional resource areas located within the existing solar field.

1.5 Bordering Land Subject to Flooding

This site does not contain areas mapped as Land Subject to Flooding (FEMA Flood Zones). SKCE-003 FEMA Flood Zones map is included within the appendix.

1.6 Estimated Habitats of Rare Wetlands Wildlife

The project area is not within Estimated Habitat of Rare Wetlands Wildlife or Priority Habitat and contains no certified vernal pools as determined by reference to Massachusetts Division of Fisheries and Wildlife – Natural Heritage and Endangered Species Program (NHESP) data available on MassGIS. SKCE-004 NHESP map is included within the appendix.

2.0 Project Description

The Tri-County High School development will include a new a compact, three-story, rectangular design fitting into the available buildable area into the sloping behind the existing school. The building will be located on a newly created level area and will be accessed by both the existing driveway and a new access drive from the existing access road. The main entrance will be the focal point of the new entrance drive; framed by the three-story vertical stair tower and sloping roof of the library/learning commons. The proposed site will include reconfigured athletic fields, parking, pedestrian connectivity (via sidewalks), landscaping, new utilities and a proposed stormwater management system designed in accordance with the Massachusetts DEP Stormwater Standards, as well as the Town of Franklin Stormwater Bylaw.

Tri-County Vocational High School Notice of Intent - Project Narrative March 21, 2024 Page 2 of 9

The Stormwater Report included with this submission (under separate cover) details our analysis of the hydrological function and stormwater improvements of the site.

3.0 Construction Impacts and Mitigation on areas subject to protection Under M.G.L c. 131, & 40 and Town of Franklin Wetlands Protection By-law Rules and Regulations

A No Disturb and No Build bylaw indicated in the Franklin Wetlands Protection By-law Rules and Regulations, states a variance must be proposed and submitted to the Franklin Conservation Commission with regulations for a compensation area of 1:5 to 1 for Landscaping within these zones. See attached proposed waivers, disturbance plan, and landscape plan.

An Alternative Analysis has been submitted to demonstrate efforts to limit impact to the resource areas and their associated buffer zones as required per the Conservation Commission Bylaw.

3.1 Vegetated Wetland Resource Areas

Preamble:

Vegetated Wetland Resource Areas are likely to be significant to public or private water supply, to ground water supply, to flood control, to storm damage prevention, to prevention of pollution, to the protection of fisheries and to wildlife habitat. The plants and soils of Vegetated Wetlands remove or detain sediments, nutrients (such as nitrogen and phosphorous) and toxic substances (such as heavy metal compounds) that occur in run-off and flood waters. The profusion of vegetation in Bordering and Isolated Vegetated Wetlands acts to slow down and reduce the passage of flood waters during periods of peak flows by providing temporary flood water storage and by facilitating water removal through evaporation and transpiration. This process reduces downstream flood crests and resulting damage to private and public property. During dry periods the water retained in Bordering and Isolated Vegetated Wetlands is essential to the maintenance of base flow levels in rivers and streams, which in turn is important to the protection of water quality and water supplies.

Performance Standard:

No work is proposed to the Bordering Vegetated Wetland (BVW) or Isolated Vegetated Wetlands (IVW) as defined by the Massachusetts Wetlands Protection Act (WPA). However, existing stormwater basins serving the solar field are considered resource areas in accordance with the Town of Franklin Wetlands Bylaw. Portions of the proposed development (e.g. new building, roadway, etc) are proposed within these areas.

Area within the IVW 200-219 Wetland to be filled

Post-Development condition: 577 sf impervious and 1,919 sf pervious.

A net increase of 2,496 sf.

Area within the IVW SW1-SW106; BA1-BA9 Wetland to be filled

Post-Development condition: 1,518 sf impervious and 892 sf pervious.

A net increase of 2,410 sf.

<u>Disturbance Calculations</u> #52033.00 03/20/24

	Impervious (SF)	Pervious (SF)	Total (SF)
BVW A1 to A30			
Wetland Fill (sf)	0	0	0
25 foot no disturbance zone (sf)	0	0	0
50 foot buffer zone (sf)	0	155	155
100 ft wetland buffer (sf)	2355	12015	14370
BVW B1 to B40			
Wetland Fill (sf)	0	0	0
25 foot no disturbance zone (sf)	0	0	0
50 foot buffer zone (sf)	0	1347	1347
100 ft wetland buffer (sf)	4059	16271	20330
BVW C1 to C12			
Wetland Fill (sf)	0	0	0
25 foot no disturbance zone (sf)	0	0	0
50 foot buffer zone (sf)	0	0	0
100 ft wetland buffer (sf)	0	0	0
BVW D1 to D17			
Wetland Fill (sf)	0	0	0
25 foot no disturbance zone (sf)	0	918	918
50 foot buffer zone (sf)	1619	2195	3814
100 ft wetland buffer (sf)	3209	10784	13993
BVW F1 to F25			
Wetland Fill (sf)	0	0	0
25 foot no disturbance zone (sf)	0	0	0
50 foot buffer zone (sf)	0	0	0
100 ft wetland buffer (sf)	0	0	0
IVW G1 to G13			
Wetland Fill (sf)	0	0	0
25 foot no disturbance zone (sf)	0	0	0
50 foot buffer zone (sf)	0	0	0
100 ft wetland buffer (sf)	0	0	0
IVW 200-219			
Wetland Fill (sf)	577	1919	2496
25 foot no disturbance zone (sf)	10647	3880	14527
50 foot buffer zone (sf)	16125	1793	17918
100 ft wetland buffer (sf)	41044	4962	46006
IVW SW1-SW106; BA1-BA9			
Wetland Fill (sf)	1518	892	2410
25 foot no disturbance zone (sf)	9093	4327	13420
50 foot buffer zone (sf)	13657	3876	17533
100 ft wetland buffer (sf)	31958	8721	40679
TOTAL	135861	74055	209916

Tri-County Vocational High School Notice of Intent - Project Narrative March 21, 2024 Page 4 of 9

3.2 No Disturb and No Build Buffer Zones to Resource Areas (Town of Franklin Wetlands Regulations)

No Disturb Buffer Zone

4.1.2. Currently as established by precedent, the Commission has instituted a no disturb buffer zone that extends 25 feet from the defined/delineated resource area. Extensive work in this zone, particularly clearing of natural vegetation and soil disturbance is likely to alter the physical characteristics of resource areas by changing their soil composition, topography, hydrology, temperature, and the amount of light received. Soil and water chemistry within resource areas may be adversely affected by work in the buffer zone. As a result of the buffer zone alterations, biological conditions in adjacent resource areas may include changes in plant community composition and structure, invertebrate and vertebrate biomass and species composition, and nutrient cycling. The affects from work in the buffer zone will most likely result in the disruption and erosion of soil, loss of shading, reduction in nutrient inputs, and changes in litter and soil composition that filters runoff, and serves to attenuate pollutants and sustain wildlife habitat within resource areas. For these stated reasons, the Commission is codifying the requirement not to disturb the 0-25 foot buffer zone around the defined/delineated resource area.

Area within the 0 to 25-foot No-Disturb Zone buffer zone

An applicant shall demonstrate that no work/disturbance including grading activities is proposed within the 0-25 foot buffer zone resource area. Any applicant proposing a project within the 0-25 foot buffer zone resource area will have an irrefutable presumption of significant adverse impact to the functions and characteristics of the resource area, unless otherwise determined by the Commission under the minor buffer zone activity criteria set forth in Section 2 of these regulations, or as approved by the Commission by the variance procedures set forth in Section 5 of the regulations.

Pre-Development condition: 0 sf of permanent disturbance

Area within the 25-foot No-Disturbance Zone buffer zone
Post-Development condition: 28,865 sf of permanent disturbance
A net increase of 28,865 sf.

No Build Buffer Zone

4.1.3. These regulations will also characterize and provide regulatory guidance as to the type of projects that would most likely be acceptable to the commission in the zone that extends from 25-50 feet from the defined/delineated resource area (" 25- 50 foot buffer zone" as well as the foot buffer zone that extends 50-100 feet from the defined/delineated resource area ("50-100 foot buffer zone"). in order to be consistent with the amendments to the Massachusetts Wetland Protection Act found in 310 CMR 10.00 relative to a simplified review process, as well as protect the 50 foot buffer zone resource area where the functions and characteristics of the resource area are most critical.

Any applicant proposing a project within the 25-50 foot buffer zone resource area shall indicate that there are no structures including but not limited to, concrete, stone, or other impervious foundations and/or slabs for construction purposes that for all intents and purposes would significantly increase runoff. Alteration in the 25-50 foot buffer zone resource area is limited to grading, tree clearing. Stormwater management system components, lawns, gardens, and other low impact uses as

Tri-County Vocational High School Notice of Intent - Project Narrative March 21, 2024 Page 5 of 9

determined by the Commission or as otherwise approved by the Commission by the variance procedures set forth in Section XVII of these regulations. Footings for building structures, such as a deck, as opposed to slabs or foundations, shall be used when technically feasible. The Commission may condition the applicant to use Best Management Practices (BMP's) for stormwater management consistent with the most recent version of the Town of Franklin Best Development Practice Guidebook. Stormwater management systems or individual components including drainage piping, and construction of detention/retention ponds shall be allowed by the Commission based on an alternative analysis and review of design and space limitations as indicated in the final approved plans.

Performance Standards:

Under the Town of Franklin Wetlands Bylaw Rules and Regulations Section VI, there is a 25-50 foot "No Build" at the site that is subject to Conservation Commission jurisdictional review. The predevelopment conditions of the site within this area is a mix of woods and grassed areas.

Area within the 25-50-foot "No Build"

Pre-Development condition 0 sf of permanent

Area within the 25-50-foot "No Build"

Post-Development condition: 40,767 sf of permanent disturbance Net increase of 40,767 square feet.

3.3 Buffer Zone to Bordering Vegetated Wetlands (Under the Massachusetts Wetlands Protection Act M.G.L c. 131, & 40 and Town of Franklin Wetlands Regulations)

Preamble

4.1.1. The Town of Franklin considers 100 feet from a defined/delineated resource area as the buffer zone and consequently an additional protected resource. Floodplains, lands within 100 feet of other resource areas and within 200 feet of rivers and perennial streams, and the resources areas, are presumed significant to the protection of functions and characteristics of these areas because activities undertaken in close proximity have a high likelihood of adverse impact upon them, either immediately, as a consequence of construction, or over time, as a consequence of daily operation or existence of the activities. These adverse impacts from construction and use can include, without limitation, erosion, siltation, loss of groundwater recharge, poor water quality and loss of wildlife habitat. Any person in Franklin that proposes a project that is within the 100 foot buffer zone resource area is required to submit a Notice of Intent to the Franklin Conservation Commission. (the Commission) If at all possible, an applicant may site all construction activities including grading beyond the 100 foot buffer zone resource area and not have to go through a public hearing and a possible permitting process.

Extensive work in the inner portion of the buffer zone, particularly clearing of natural vegetation and soil disturbance is likely to alter the physical characteristics of resource areas by changing their soil composition, topography, hydrology, temperature, and the amount of light received. Soil and water chemistry within resource areas may be adversely affected by work in the buffer zone. Alterations to biological conditions in adjacent resource areas may include changes in plant community composition and structure, invertebrate and vertebrate biomass and species composition, and nutrient cycling. These alterations from work in the buffer zone can occur through the disruption and erosion of soil, loss of shading, reduction in nutrient inputs, and changes in litter and soil composition that filters runoff, serving to attenuate pollutants and sustain wildlife habitat within resource areas.

Tri-County Vocational High School Notice of Intent - Project Narrative March 21, 2024 Page 6 of 9

Performance Standards:

In the pre-development condition there is a 100′ jurisdictional wetland buffer located on the site. The pre-development conditions within this area consists of a mix of wooded and grassed areas.

Area within the 100-foot buffer zone

Pre-Development condition: 0 sf of permanent disturbance

Area within the 100-foot no disturb buffer zone

Post-Development condition: 137,105 sf of permanent disturbance

A net increase of 137,105 sf.

3.4 Bordering Land Subject to Flooding (BLSF)

This site does not contain areas mapped as Land Subject to Flooding (FEMA Flood Zones)

4.0 Soil Erosion and Sediment Control Plan

The objectives of the Soil Erosion and Sediment Control Plan are to control erosion at its source with temporary control structures, minimize the runoff from areas of disturbance, and de-concentrate and distribute stormwater runoff through natural vegetation before discharge to critical zones such as streams or wetlands. The Soil Erosion and Sediment Control Plan will be conducted in order to protect the resource areas during construction. The erosion control devices will remain in place until all exposed areas have been stabilized with vegetation or impervious surfaces.

- A. The Contractor shall implement all soil erosion and sediment control devices prior to excavation within the site.
- B. The following erosion control principles shall apply to the land grading and construction phases:
 - Stripping of vegetation, grading, or other soil disturbance shall be done in a manner which will minimize soil erosion.
 - Whenever feasible, natural vegetation shall be retained and protected.
 - Extent of area which is exposed and free of vegetation and duration of its exposure shall be kept within practical limits.
 - Temporary seeding, mulching, or other suitable stabilization measures shall be used to protect exposed critical areas during prolonged construction or other land disturbance.
 - Sediment shall be retained on-site.
 - Erosion control devices shall be installed as early as possible in the construction sequence prior to the start of grubbing and earthwork operations and excavation work.

4.1 Erosion Control Devices

1. Compost filter sock/Siltation fence

Compost filter sock shall consist of compost material inside tubular non-woven photodegradable high-density polypropylene (HDPE) netting with a one year UV inhibitor. Socks shall have a diameter of 9 in. to 12 in. (plus or minus 10 percent). Length shall be manufacturer's standard length.

Tri-County Vocational High School Notice of Intent - Project Narrative March 21, 2024 Page 7 of 9

Installation and Maintenance

- a. Filter socks and siltation fence shall be constructed and installed as indicated on the drawing, prior to the start of grubbing and earthwork operations. Prior to the start of clearing and grubbing operations, Conservation Commission representative(s) and the Civil Engineer shall inspect and approve the installation of all soil erosion and sediment control measures.
- Sedimentation shall be removed from filter socks when sediment has accumulated to greater than 6 inches deep. Sediment deposits shall be disposed of in a manner that will not cause a sediment nuisance elsewhere.
 Compost filter socks shall be inspected periodically and replaced if deteriorated until such time as construction is completed and exposed slopes have been stabilized.
- c. Filter sock barrier shall remain in place until exposed soils have been stabilized with a vegetative cover.

2. Catch Basin Filters

The filters will be manufactured to fit the opening of the catch basins, area drains, and drywells inlets. The filters will have the following features:

- Two dump straps attached at the bottom to facilitate the emptying of the filters.
- The filters will also have lifting loops as an integral part of the system to be used to lift the filters from the basin.
- The filters will have a restraint cord approximately halfway up the sack to keep the sides away from the catch basin walls; this yellow cord shall also be a visual means of indicating when the sack should be emptied.
- Filters shall be removed once paving is completed but not prior to installation of oil hoods. Filters in landscaped areas (or subject to runoff from landscaped areas) shall remain until vegetation is established.

Installation and Maintenance

- a. Silt sacks or approved equal shall be installed where shown on the plans.
- b. Silt sacks or approved equal shall be installed in all new drain lets as soon as the structure is installed.
- c. Once the strap is covered the filter shall be emptied, cleaned and reinstalled.

3. Construction Entrance

The construction entrance shall consist of filter fabric, a layer of clean, crushed stone, ranging from 1-1/2" to 2-1/2" in size, and a top dressing of clean 2" crushed stone. Geotextile Fabric shall consist of long-chain synthetic polymers, composed of at least 85% by weight polylefins, polyesters, or polymides. They shall be formed into a network such that the filaments or yarns retain dimensional stability relative to each other, including selvedes. The geotextile fabric shall have the following properties:

Tri-County Vocational High School Notice of Intent - Project Narrative March 21, 2024 Page 8 of 9

Grab Strength (D-4632-86)	lbs	100
Grab Elongation (D-4632-86)	%	30 (Max)
Trapezoid Tear Strength (D-4533-85)	lbs	65
Mullen Burst Strength (D-3786-80a)	psi	280
Coeff. of Permeability (D-4491-85)	cm/sec	0.01
Water Flow Rate (D-4491-85)	gal/min/(ft)(ft)	35
Ultraviolet Stability (D-4355-84)	%	90

4. Dust Control

Water will be applied by sprinkler or water truck as necessary during grading operations in order to minimize sediment transport and maintain acceptable air quality conditions. Repetitive treatments will be done as needed until the grades are paved or seeded.

5. Temporary seed cover

Grass seed for temporary seed cover shall be the previous year's crop. Not more than 0.1% by weight shall be weed seed and not more than 1.75% by weight shall be crop seed. Seed shall be delivered to the site in sealed containers, labeled with name of seed grower and seed formula, in form stated below. Seed shall be dry and free of mold. Seed shall meet the following requirements:

Species Name	% by Weight	Minimum % in	Minimum %
		Mixture	Germination Purity
Chewing Fescue	25	85	97
(Festuca Rubra Comutata)			
Alta Fescue	30	85	97
(Festuca Arundinacea)			
Annual Rye Grass	20	90	98
(Lolium Multiflorum)			
Red Top	15	90	92
(Agrostis Alba)			
White Clover	10	90	98
(Trifolium Repens)			

Installation

- a. At the Contractor's option, seed may be spread by the hydro-seeding method, utilizing power equipment commonly used for that purpose. Seed and mulch shall be mixed and applied to achieve application quantities specified herein for the conventional seeding method, with mulch applied at the rate of 2700 lb. dry weight of mulch per acre. A mulching machine, acceptable to the Civil Engineer, shall be equipped to eject the thoroughly wet mulch material at a uniform rate to provide the mulch coverage specified.
- b. If the results of hydro-seeding are unsatisfactory, the mixture and/or application rates and methods shall be modified to achieve the desired results.
- c. After the grass has appeared, all areas and parts of areas which fail to show a uniform stand of grass, for any reason whatsoever, shall be re-seeded repeatedly if necessary, until all areas are covered with a satisfactory growth of grass.
- d. If seeding cannot be established due to weather conditions, jute mesh shall be placed on the surface to reduce soil erosion.

Tri-County Vocational High School Notice of Intent - Project Narrative March 21, 2024 Page 9 of 9

6. Jute Mesh

Jute mesh shall be a uniform, open, plain weave cloth of undyed and unbleached single jute yarn. The yarn shall be of a loosely twisted construction and it shall not vary in thickness more than one-half its normal diameter. Jute mesh shall be furnished in rolled strips and shall meet the following requirements:

- Width 48 inches, plus or minus one inch
- 78 warp ends per width of cloth (minimum)
- 41 weft ends per yard (minimum)
- Weight shall average 1.22 pounds per linear yard with a tolerance of plus or minus 5%.

Mesh shall be secure using U-shaped staples.

5.0 Stormwater Management Standards

The Department of Environmental Protection has implemented the Stormwater Management Standards as of November 18, 1996 and updated them in April 2008. The standards met are described in the Stormwater Management Form as provided by DEP. We have met all ten standards that are applicable to this project to the maximum extent practical. Additionally, we have designed the on-site stormwater management system to meet the Town of Franklin Stormwater Bylaw regulations. See the stormwater management report submitted as part of the NOI submission.

 $P:\Projects\2022\52065.00\ Tri-County\ High\ School-\ Franklin,\ MA\Documents\Permitting\Conservation\ Commission\NOI\04-Narrative$

Town of Franklin Conservation Commission

NOTICE OF INTENT PACKET

This packet contains information and application forms necessary for all Notice of Intent (NOI) applications. This packet consists of the following:

- 1. Instructions for Completing an NOI in the Town of Franklin
- 2. Application Process Signature Form
- 3. Property Access Signature Form
- 4. Local Filing Fee Calculation Worksheet
- 5. Resource Area Impact Summary Form
- 6. Notification to Abutters
- 7. Affidavit of Service
- 8. DEP's WPA Form 3 NOI Application Form
- 9. DEP's BRP WPA Form 3 NOI Instructions and Supporting Materials
- 10. DEP's NOI Wetland Fee Transmittal Form
- 11. DEP's Checklist for Stormwater Report
- 12. DEP's Bordering Vegetated Wetland Delineation Field Data Form

It is important to note that there are some applications that do not require the level of detail and information required for an NOI. The forms for a Minor Buffer Zone Activity (MBZA) and a Request for Determination of Applicability (RDA), for example, are in separate documents that are available electronically on the Conservation Commission's webpage and in the Conservation Department at Town Hall.

If you are proposing any work within 100' of a wetlands resource area, additional local regulations will apply. These are in the Regulations of the Franklin Conservation Commission and are in a separate document that is available electronically on the Conservation Commission's webpage and in the Conservation Department at Town Hall.

All questions should be directed to the Conservation Department at 508-520-4929. In order to save everyone time and expense, it is recommended that the Department be contacted BEFORE an NOI is filed to make sure all information is contained in the packets and to determine the filing fees and date and time of the hearing. Also, by state law there are legal, procedural requirements that must be met before construction can begin. These will be outlined in the approved permit.

INSTRUCTIONS FOR COMPLETING A NOTICE OF INTENT IN THE TOWN OF FRANKLIN

The Massachusetts Wetlands Protection Act Regulations (310 CMR 10.00) require the use of state forms for the above permit application. The forms can be found on the State's Department of Environmental Protection website and at the end of this application packet.

In addition, under the Franklin Wetlands Protection Bylaw, Franklin Town Code Chapter 181 and the Wetlands Regulations promulgated under the Bylaw, the Town requires applicants to follow specific procedures and submit additional documents.

All NOIs will be peer reviewed by an outside consultant as allowed under the Town of Franklin Ch. 181 Wetlands Protection Bylaw and MGL Ch. 44 Section 53G. A hardcopy of the entire application must be sent, at the same time as submitted to the Franklin Conservation Department, and a PDF sent to bgoodlander@franklinma.gov and mcrowley@beta-inc.com.

SUBMITTAL REQUIRMENTS

The Notice of Intent (NOI) package submitted to the Franklin Conservation Commission shall comply with the format and content requirements below. Forms specific to the Town of Franklin are described and provided as attachments to this document.

When filing a Notice of Intent (NOI), the original hardcopy, one (1) additional hardcopy, two (2) full-sized sets of plans, and seven (7) reduced 11"x17" sets of plans are to be submitted to the Franklin Conservation Commission via mail or hand delivery. The application and plan must also be submitted electronically to the Conservation Department at bgoodlander@franklinma.gov and the Department or Public Works at mmaglio@franklinma.gov. One (1) additional copy must be submitted to the Department of Environmental Protection.

All applications must be signed by the property owner.

Any additional material to be discussed by the Conservation Commission should be submitted to the Conservation office no later than 12:00 PM the Friday before the Commission hearing. The Commission reserves the right to waive that deadline.

Rev. 7/5/22 Page **1** of **6**

A. COVER PAGE

Each copy of the NOI Application shall be separately bound and include a cover sheet with the following information:

- 1. Application Type
- 2. Prepared for (Applicant)
- 3. Prepared by (Representative)
- 4. Date

B. NOTICE OF INTENT APPLICATION FORMS

- 1. *Notice of Distribution Form
- 2. Application Process Signature Form
- 3. Property Access Signature Form
- 4. NOI Application Form (DEP's WPA Form 3)
- 5. NOI Wetland Fee Transmittal Form (DEP's Form)
- 6. Local Filing Fee Calculation Worksheet
- 7. Copies of Checks to DEP and Town
- 8. Resource Area Impact Summary Form
- 9. DEP's Checklist for Stormwater Report (if stormwater report is applicable)
- 10. DEP's Bordering Vegetated Wetland Delineation Field Data Form

C. PROJECT DESCRIPTION

The project description must explain all that the project entails. This includes what the activity is, all the associated amenities, and distances from the limit of work to the resource areas.

D. FUNCTIONS & CHARACTERISTICS STATEMENT

The purpose of the Franklin Wetlands Protection Bylaw is to regulate and control activities deemed to have a significant or cumulative effect on the functions and characteristics of floodplains and wetlands. In order to make this determination the Commission requires that the applicant prepare a statement that describes whether the project will have an adverse effect on these functions and characteristics. If the proposed project will have an effect on one or more functions or characteristics, then a mitigation plan must be prepared and submitted (see Section K).

The functions and characteristics to address include but are not limited to the following:

- Public Water Supplies Distance from proposed project to nearest public wells.
- 2. **Private Water Supplies -** Distance to nearest private wells.

Rev. 7/5/22 Page **2** of **6**

- 3. **Groundwater** Depth to groundwater as well as impacts associated with construction (i.e. digging or blasting) and operations (water use, use of toxic or hazardous materials, and stormwater management).
- 4. **Flood Control** Work within the 100-year flood plain must address compensatory storage.
- 5. **Erosion and Sedimentation -** This item must be addressed for both the construction and post construction conditions at the property.
- 6. **Storm Damage Prevention** Address whether or not the project will have an adverse effect on the way that the wetland or flood plain will be able to minimize water and wind related impacts during large-scale storm events.
- 7. **Water Quality -** This item must be addressed for both the construction and post construction conditions at the property. This item will address the quality of the surface waters associated with the resource area being impacted by the project.
- 8. **Water Pollution Control -** This item must be addressed for both the construction and post construction conditions at the property.
- 9. **Fisheries** Reserved for work taking place adjacent to ponds and perennial streams. The response must address both the construction and post construction conditions at the property.
- 10. **Shellfish** Not applicable in Franklin.
- 11. **Wildlife Habitat -** This item must be addressed for both the construction and post construction conditions at the property.
- 12. **Rare Species Habitat** (including rare plant species) This item must be addressed for both the construction and post construction conditions at the property.
- 13. **Agriculture -** This item must be addressed for both the construction and post construction conditions at the property.
- 14. **Aquaculture** To date there are no aquaculture operations in Franklin.
- Recreation This item must be addressed for both the construction and post construction conditions at the property and include both passive and active recreational uses.

E. VERNAL POOL STATEMENT

A statement is required by the applicant of whether there are Potential and/or Certified Vernal Pools onsite or on abutter parcels. This information is available at the MassGIS (MassMapper) website under the Conservation/Recreation/Natural Heritage Data page.

F. ABUTTER NOTIFICATION

The NOI application shall contain the documents listed below in the following order:

- 1. Notification to Abutters
- 2. Affidavit of Service
- 3. Certified Abutters List from the Assessor's Office (do not rewrite the list)

Rev. 7/5/22 Page **3** of **6**

The process of notifying the abutters to a proposed project requires that the applicant take the following steps:

- 1. Obtain a Certified Abutters List from the Assessor's Office. Applicants are required to notify all abutting property owners within 300 feet of their property lines. The original certified copy of the abutters list must be submitted with the Notice of Intent Application.
- 2. Complete the Notification to Abutters. A copy of this notification must be sent either by Certificate Mail or by hand delivery to each landowner on the Certified Abutters List.
- 3. The Affidavit of Service is a required document under the Wetlands Protection Act. The applicant must copy and fill out the Affidavit of Service as evidence that the applicant, in accordance with the law, has notified the abutters to the proposed project site.

G. MAPS

A copy of the most recent revisions of the following maps must be submitted with the project locus depicted:

- 1. USGS Topographic Map
- 2. Natural Heritage & Endangered Species Estimated Habitat Maps
- 3. FEMA Flood Plain Map

H. DEP FIELD DATA FORMS

DEP's Bordering Vegetated Wetland Delineation Field Data Form can be found at the end of this packet and also on the Mass.gov website under Wetlands Permitting Forms. Completed forms and/or written report prepared by the wetland's delineator must be submitted with the NOI application.

A copy of the recorded Order of Resource Area Delineation (ORAD) may be substituted for the DEP Field Data Sheets if a determination has been issued by the Commission within the last three (3) years.

I. EROSION & SEDIMENTATION CONTROL NARRATIVE

This narrative describes the measures that will be taken to properly install and maintain the erosion control devices used during the project. The narrative must also include the names and phone numbers of all individuals who will be responsible for erosion control as well as the requirement that the erosion control be inspected weekly and after significant rain events. The individual responsible for inspection and maintenance shall

Rev. 7/5/22 Page **4** of **6**

keep a log of the inspections and maintenance and be prepared to show it to the Conservation Agent and Commissioners upon request. The text from the narrative will also appear in the plan set, preferably on the sheet that depicts the erosion control location and detail.

Please note that it is a requirement in Franklin that the engineering detail used on the project plan must depict the erosion control measures to be installed. There may also be a special condition in the Orders, if issued, requiring that there be additional erosion control devices stored under cover on site in the event of an emergency. Straw hay-bales/wattles AND filter fabric are NOT to be used for erosion control.

J. ALTERNATIVES ANALYSIS

The following project types shall require the submission of an Alternatives Analysis narrative:

- 1. Riverfront Resource Area
- 2. Septic System Components within the 100-Foot Buffer Zone Resource Area
- 3. Wetland filling up to 5,000 square feet

The Alternatives Analysis shall comply with the requirements as presented in 310 CMR 10.58 (4).

K. MITIGATION NARRATIVE

This narrative shall be included in the NOI and will describe the application of the "avoid, minimize and mitigate calculus" during project planning. That is, Applicants must demonstrate that efforts have been made to avoid wetland impacts wherever possible, minimize the impacts when unavoidable, and mitigate these impacts by employing replication or restoration components in the proposed project plans.

When undisturbed areas within the Buffer Zone Resource Area are proposed for alteration, a separate narrative must be prepared describing the steps taken to mitigate for the impacts. This may include the use of plantings from the Town of Franklin's Best Development Practices Guidebook (available from the Conservation Department or from the website (www.franklin.ma.us) for wildlife habitat enhancement or other physical components that will compensate for the loss of resource area functions.

L. REPLICATION NARRATIVE & PROTOCOL

When wetland alteration is necessary, the Commission shall require that the applicant replicate the altered wetland at a 2:1 ratio (the replication area must be twice the square footage of the natural wetland area impacted). The narrative submitted shall comply with the requirements as presented in the most recent revision of DEP's Massachusetts Inland Wetland Replication Guidelines. The replication narrative, protocol, and schedule

Rev. 7/5/22 Page **5** of **6**

shall also appear in the approved plan set along with cross sections of altered and proposed replicated areas, ground water elevation data, and planting lists and details.

M. CONSTRUCTION SEQUENCE AND SCHEDULE

A detailed sequence of activities proposed shall be depicted in the approved plan set and in the NOI application as well.

N. DRAINAGE CALCULATIONS

If drainage calculations are required, they must be submitted with the NOI application. Calculations must be prepared by a Civil Engineer licensed to practice in Massachusetts. DEP's Checklist for Stormwater Report should be attached to the top of any drainage reports.

O. PLANS

See Instructions and Supporting Materials for completing an NOI issued by DEP. In addition, the Franklin Conservation Department requires the following:

- 1. Index of sheets on cover page if submitting more than one sheet
- 2. The North arrow must have a reference
- 3. Existing topography as prepared by a registered land surveyor
- 4. Proposed topography as prepared by a registered land surveyor
- 5. Existing structures, improvements and limits of disturbance
- 6. Each Resource Area identified and labeled (including Buffer Zone)
- 7. Locations of erosion controls
- 8. Cross sections of impacted Bordering Vegetated Wetlands including ground water elevation information
- 9. Cross sections of proposed replication area(s)
- 10. Appropriate details to explain any activities to be undertaken.
- 11. Planting list(s) with species recommended in the most recent revision of the Franklin Best Development Practices Guidebook
- 12. Construction Sequence and Schedule

P. ADDITIONAL INFORMATION

Any other supplementary information that the Applicant determines to be relevant to the Commission reaching a decision on the proposed project may be included in this section of the application package.

If you need further assistance, please contact the Conservation Department at (508) 520-4929 or visit our web site www.franklin.ma.us

Rev. 7/5/22 Page **6** of **6**



Massachusetts Department of Environmental Protection Bureau of Resource Protection - Wetlands

WPA Form 3 - Notice of Intent

Massachusetts Wetlands Protection Act M.G.L. c. 131, §40

1	Prov	rided by MassDEP:
		MassDEP File Number
		Document Transaction Number
		Franklin

City/Town

Important:

When filling out forms on the computer, use only the tab key to move your cursor - do not use the return key.





Note: Before completing this form consult your local Conservation Commission regarding any municipal bylaw or ordinance.

	lers will click on button to locate	
147 Pond St	Franklin	02038
a. Street Address	b. City/Town	c. Zip Code
Latitude and Longitude:	42.10 N d. Latitude	<u>71.42 W</u> e. Longitude
259	004-000-000	c. Longitude
f. Assessors Map/Plat Number	g. Parcel /Lot Num	ber
Applicant:	Ç	
Karen	Maguire	
a. First Name	b. Last Name	
School Superintendent, Tri-County F	Regional Vocational Technical F	ligh School
c. Organization		
147 Pond St		
d. Street Address		
Franklin	MA MA	02038
e. City/Town	f. State	g. Zip Code
508-528-5400 x101 h. Phone Number 508-528-60 i. Fax Number		y.us
	, ,	
c. Organization		
d. Street Address		
e. City/Town	f. State	g. Zip Code
h. Phone Number i. Fax Number	j. Email address	
Representative (if any):		
Stephen	Powers	
a. First Name	b. Last Name	
Samiotes Consultants, Inc.		
c. Company		
20 A Street		
	B.4.0	04704
d. Street Address	MA	<u>01701</u>
Framingham		a Zin Cada
Framingham e. City/Town	f. State	g. Zip Code
Framingham e. City/Town 508-877-6688	f. State spowers@samiote	• ,
Framingham e. City/Town	f. State spowers@samiote	• ,
Framingham e. City/Town 508-877-6688 h. Phone Number i. Fax Number	f. State spowers@samiote j. Email address	• ,
Framingham e. City/Town 508-877-6688 h. Phone Number Total WPA Fee Paid (from NOI Wet	f. State spowers@samiote j. Email address	• ,
Framingham e. City/Town 508-877-6688	f. State spowers@samiote j. Email address	• ,



Massachusetts Department of Environmental ProtectionBureau of Resource Protection - Wetlands

WPA Form 3 – Notice of Intent

Massachusetts Wetlands Protection Act M.G.L. c. 131, §40

Prov	rided by MassDEP:
	MassDEP File Number
	Document Transaction Number
	Document transaction Number
	Franklin
	Citv/Town

Α.	General Information (continued)		
6.	. General Project Description:		
7a.	Project Type Checklist: (Limited Project Types see	e Section A. 7b.)	
	1. Single Family Home	2. Residential Subdivision	
	3. Commercial/Industrial	4. Dock/Pier	
	5. Utilities	6. Coastal engineering Structure	
	7. Agriculture (e.g., cranberries, forestry)	8. Transportation	
	9. 🛛 Other		
7b. Is any portion of the proposed activity eligible to be treated as a limited project (including Ecolog Restoration Limited Project) subject to 310 CMR 10.24 (coastal) or 310 CMR 10.53 (inland)? 1. Yes No If yes, describe which limited project applies to this project. (See 310 Clause) 10.24 and 10.53 for a complete list and description of limited project types.			
	2. Limited Project Type		
	If the proposed activity is eligible to be treated as a CMR10.24(8), 310 CMR 10.53(4)), complete and a Project Checklist and Signed Certification.		
8.	Property recorded at the Registry of Deeds for:		
	Worcester		
	a. County	b. Certificate # (if registered land)	
	5110, 5122, 5125	464, 165, 310	
_	c. Book	d. Page Number	
В.	Buffer Zone & Resource Area Imp	acts (temporary & permanent)	
1.	Buffer Zone Only – Check if the project is local		
2.	Vegetated Wetland, Inland Bank, or Coastal R ☐ Inland Resource Areas (see 310 CMR 10.54-1 Coastal Resource Areas).		

Check all that apply below. Attach narrative and any supporting documentation describing how the project will meet all performance standards for each of the resource areas altered, including standards requiring consideration of alternative project design or location.

wpaform3.doc • rev. 2/8/2018 Page 2 of 9



For all projects affecting other Resource Areas, please attach a narrative explaining how the resource area was delineated.

Massachusetts Department of Environmental ProtectionBureau of Resource Protection - Wetlands

WPA Form 3 - Notice of Intent

Massachusetts Wetlands Protection Act M.G.L. c. 131, §40

ov	ided by MassDEP:
	MassDEP File Number
	Document Transaction Number
	Franklin
	Citv/Town

B. Buffer Zone & Resource Area Impacts (temporary & permanent) (cont'd)

Resour	ce Area	Size of Proposed Alteration	Proposed Replacement (if any)	
a. 🗌	Bank	1. linear feet	2. linear feet	
b. 📙	Bordering Vegetated Wetland	1. square feet	2. square feet	
c. 🗌	Land Under Waterbodies and	1. square feet	2. square feet	
	Waterways	3. cubic yards dredged		
Resour	ce Area	Size of Proposed Alteration	Proposed Replacement (if any)	
d. 🗌	Bordering Land Subject to Flooding	1. square feet	2. square feet	
		3. cubic feet of flood storage lost	4. cubic feet replaced	
е. 🗌	Isolated Land Subject to Flooding	1. square feet		
		2. cubic feet of flood storage lost	3. cubic feet replaced	
f.	Riverfront Area	1. Name of Waterway (if available) - spec	ify coastal or inland	
2. Width of Riverfront Area (check one):				
25 ft Designated Densely Developed Areas only				
☐ 100 ft New agricultural projects only				
200 ft All other projects				
3.	3. Total area of Riverfront Area on the site of the proposed project:			
4. Proposed alteration of the Riverfront Area:				
a. t	total square feet	b. square feet within 100 ft.	c. square feet between 100 ft. and 200 ft.	
5. Has an alternatives analysis been done and is it attached to this NOI? ☐ Yes ☐ No				
6. Was the lot where the activity is proposed created prior to August 1, 1996? ☐ Yes☐ No				
☐ Coastal Resource Areas: (See 310 CMR 10.25-10.35)				

3.

Note: for coastal riverfront areas, please complete Section B.2.f. above.

wpaform3.doc • rev. 2/8/2018 Page 3 of 9



Massachusetts Department of Environmental ProtectionBureau of Resource Protection - Wetlands

WPA Form 3 – Notice of Intent

Massachusetts Wetlands Protection Act M.G.L. c. 131, §40

rov	ided by MassDEP:
	MassDEP File Number
	Document Transaction Number
	Franklin
	Citv/Town

B. Buffer Zone & Resource Area Impacts (temporary & permanent) (cont'd)

Check all that apply below. Attach narrative and supporting documentation describing how the project will meet all performance standards for each of the resource areas altered, including standards requiring consideration of alternative project design or location.

Offilite Osers.
Include your
document
transaction
number
(provided on your
receipt page)
with all
supplementary
information you
submit to the
Department.

4.

5.

Online Heere

Resou	rce Area	Size of Proposed Alteration	Proposed Replacement (if any)
а. 🗌	Designated Port Areas	Indicate size under Land Und	der the Ocean, below
b. 🗌	Land Under the Ocean	1. square feet	_
		2. cubic yards dredged	
c. 🗌	Barrier Beach	Indicate size under Coastal Be	eaches and/or Coastal Dunes below
d. 🗌	Coastal Beaches	1. square feet	2. cubic yards beach nourishment
e. 🗌	Coastal Dunes	1. square feet	2. cubic yards dune nourishment
		Size of Proposed Alteration	Proposed Replacement (if any)
f. 🗌	Coastal Banks	1. linear feet	_
g. 🗌	Rocky Intertidal Shores	1. square feet	_
h. 🗌	Salt Marshes	1. square feet	2. sq ft restoration, rehab., creation
i. 🗌	Land Under Salt Ponds	1. square feet	_
		2. cubic yards dredged	_
j. 🗌	Land Containing Shellfish	1. square feet	_
k. 🗌	Fish Runs		anks, inland Bank, Land Under the nder Waterbodies and Waterways,
		1. cubic yards dredged	_
I. 🔲	Land Subject to Coastal Storm Flowage	1. square feet	_
□R€	estoration/Enhancement	1. 044410 1001	
If the project is for the purpose of restoring or enhancing a wetland resource area in addition to the			
	e tootage that has been en nt here.	tered in Section B.2.b or B.3.n at	pove, please enter the additional
a. square feet of BVW		b. square feet of	of Salt Marsh
☐ Project Involves Stream Crossings			
a. numb	er of new stream crossings	b. number of re	eplacement stream crossings



Massachusetts Department of Environmental Protection Bureau of Resource Protection - Wetlands

WPA Form 3 - Notice of Intent

Massachusetts Wetlands Protection Act M.G.L. c. 131, §40

C. Other Applicable Standards and Requirements

Prov	ided by MassDEP:
	MassDEP File Number
	Document Transaction Number
	Franklin
	City/Town

·
This is a proposal for an Ecological Restoration Limited Project. Skip Section C and complete Appendix A: Ecological Restoration Limited Project Checklists – Required Actions (310 CMR 10.11).

Si

Str	Streamlined Massachusetts Endangered Species	Act/Wetlands Protection Act Review	
1.	Is any portion of the proposed project located in Estimated Habitat of Rare Wildlife as indicated or the most recent Estimated Habitat Map of State-Listed Rare Wetland Wildlife published by the Natural Heritage and Endangered Species Program (NHESP)? To view habitat maps, see the <i>Massachusetts Natural Heritage Atlas</i> or go to http://maps.massgis.state.ma.us/PRI_EST_HAB/viewer.htm .		
	a. Yes No If yes, include proof of maili	ng or hand delivery of NOI to:	
	Natural Heritage and Endar Division of Fisheries and W 1 Rabbit Hill Road Westborough, MA 01581		
	If yes, the project is also subject to Massachusetts Endangered Species Act (MESA) review (321 CMR 10.18). To qualify for a streamlined, 30-day, MESA/Wetlands Protection Act review, please complete Section C.1.c, and include requested materials with this Notice of Intent (NOI); OR complete Section C.2.f, if applicable. If MESA supplemental information is not included with the NOI by completing Section 1 of this form, the NHESP will require a separate MESA filing which may take up to 90 days to review (unless noted exceptions in Section 2 apply, see below).		
	c. Submit Supplemental Information for Endangered S	pecies Review*	
	1. Percentage/acreage of property to be alter	ed:	
	(a) within wetland Resource Area ${}$ per	centage/acreage	
	(b) outside Resource Area per	centage/acreage	
	2. Assessor's Map or right-of-way plan of site		
2.	Project plans for entire project site, including wetla wetlands jurisdiction, showing existing and proposed of tree/vegetation clearing line, and clearly demarcated line.	onditions, existing and proposed	
	(a) Project description (including description of buffer zone)	f impacts outside of wetland resource area &	
	(b) Photographs representative of the site		

wpaform3.doc • rev. 2/8/2018 Page 5 of 9

^{*} Some projects not in Estimated Habitat may be located in Priority Habitat, and require NHESP review (see http://www.mass.gov/eea/agencies/dfg/dfw/natural-heritage/regulatory-review/). Priority Habitat includes habitat for state-listed plants and strictly upland species not protected by the Wetlands Protection Act.

^{**} MESA projects may not be segmented (321 CMR 10.16). The applicant must disclose full development plans even if such plans are not required as part of the Notice of Intent process.



3.

Massachusetts Department of Environmental ProtectionBureau of Resource Protection - Wetlands

WPA Form 3 – Notice of Intent

Massachusetts Wetlands Protection Act M.G.L. c. 131, §40

rov	ided by MassDEP:
	MassDEP File Number
	Document Transaction Number
	Franklin City/Town

C. Other Applicable Standards and Requirements (cont'd)

http://w Make o	MESA filing fee (fee information availab www.mass.gov/dfwele/dfw/nhesp/regulato check payable to "Commonwealth of Mas address	ry review/mesa/mesa fe	ee_schedule.htm). d <i>mail to NHESP</i> at
Projects	s altering 10 or more acres of land, also subr	nit:	
(d)	Vegetation cover type map of site		
(e)	Project plans showing Priority & Estima	ted Habitat boundaries	
(f) OF	R Check One of the Following		
1. 🗌	Project is exempt from MESA review. Attach applicant letter indicating which I http://www.mass.gov/dfwele/dfw/nhesp/ the NOI must still be sent to NHESP if to 310 CMR 10.37 and 10.59.)	<u>/regulatory_review/mesa/</u>	mesa_exemptions.htm;
2. 🗌	Separate MESA review ongoing.	a. NHESP Tracking #	b. Date submitted to NHESP
3.	Separate MESA review completed. Include copy of NHESP "no Take" deter Permit with approved plan.	mination or valid Conser	vation & Management
For coastal	I projects only, is any portion of the propo fish run?	esed project located below	w the mean high water
a. Not a	applicable – project is in inland resource a	area only b. Yes	☐ No
lf yes, inclu	ide proof of mailing, hand delivery, or ele	ctronic delivery of NOI to	either:
South Shore the Cape &	e - Cohasset to Rhode Island border, and Islands:	North Shore - Hull to New	Hampshire border:
Southeast M Attn: Enviro 836 South F New Bedfor	Marine Fisheries - Marine Fisheries Station nmental Reviewer Rodney French Blvd. d, MA 02744 F.EnvReview-South@state.ma.us	Division of Marine Fisherie North Shore Office Attn: Environmental Revie 30 Emerson Avenue Gloucester, MA 01930 Email: <u>DMF.EnvReviev</u>	wer

Also if yes, the project may require a Chapter 91 license. For coastal towns in the Northeast Region, please contact MassDEP's Boston Office. For coastal towns in the Southeast Region, please contact MassDEP's Southeast Regional Office.

wpaform3.doc • rev. 2/8/2018 Page 6 of 9



Massachusetts Department of Environmental ProtectionBureau of Resource Protection - Wetlands

WPA Form 3 - Notice of Intent

Massachusetts Wetlands Protection Act M.G.L. c. 131, §40

Prov	ided by MassDEP:
	MassDEP File Number
	Document Transaction Number
	Franklin
	City/Town

C. Other Applicable Standards and Requirements (cont'd)

	4.	Is any portion of the proposed project within an Area of Critical Environmental Concern (ACEC)?
Online Users: Include your		a. Yes No If yes, provide name of ACEC (see instructions to WPA Form 3 or MassDEP Website for ACEC locations). Note: electronic filers click on Website.
document transaction		b. ACEC
number (provided on your receipt page)	5.	Is any portion of the proposed project within an area designated as an Outstanding Resource Water (ORW) as designated in the Massachusetts Surface Water Quality Standards, 314 CMR 4.00?
with all supplementary		a. 🗌 Yes 🔯 No
information you submit to the Department.	6.	Is any portion of the site subject to a Wetlands Restriction Order under the Inland Wetlands Restriction Act (M.G.L. c. 131, § 40A) or the Coastal Wetlands Restriction Act (M.G.L. c. 130, § 105)?
		a. 🗌 Yes 🔀 No
	7.	Is this project subject to provisions of the MassDEP Stormwater Management Standards?
		a. Xes. Attach a copy of the Stormwater Report as required by the Stormwater Management Standards per 310 CMR 10.05(6)(k)-(q) and check if:
		Applying for Low Impact Development (LID) site design credits (as described in Stormwater Management Handbook Vol. 2, Chapter 3)
		2. A portion of the site constitutes redevelopment
		3. Proprietary BMPs are included in the Stormwater Management System.
		b. No. Check why the project is exempt:
		1. Single-family house
		2. Emergency road repair
		3. Small Residential Subdivision (less than or equal to 4 single-family houses or less than or equal to 4 units in multi-family housing project) with no discharge to Critical Areas.
	D.	Additional Information
		This is a proposal for an Ecological Restoration Limited Project. Skip Section D and complete Appendix A: Ecological Restoration Notice of Intent – Minimum Required Documents (310 CMR 10.12).
		Applicants must include the following with this Notice of Intent (NOI). See instructions for details.
		Online Users: Attach the document transaction number (provided on your receipt page) for any of the following information you submit to the Department.
		1. USGS or other map of the area (along with a narrative description, if necessary) containing sufficient information for the Conservation Commission and the Department to locate the site (Electronic filers may omit this item.)
		2. Plans identifying the location of proposed activities (including activities proposed to serve as a Bordering Vegetated Wetland [BVW] replication area or other mitigating measure) relative to the boundaries of each affected resource area.

wpaform3.doc • rev. 2/8/2018 Page 7 of 9



Massachusetts Department of Environmental ProtectionBureau of Resource Protection - Wetlands

WPA Form 3 – Notice of Intent
Massachusetts Wetlands Protection Act M.G.L. c. 131, §40

Prov	rided by MassDEP:
	MassDEP File Number
	Document Transaction Number
	Franklin
	City/Town

D. Additional Information (cont'd)

D.	Ada	itional information (confd)		
	3. 🔀	Identify the method for BVW and other resormed Data Form(s), Determination of Applicand attach documentation of the method	ability, Order of Resource	
	4. 🛛	List the titles and dates for all plans and oth	er materials submitted wit	h this NOI.
		awing list included in Appendix		
		Plan Title	0	
		miotes Consultants, Inc. Prepared By	Stephen Powers c. Signed and Stamped by	
	d. F	Final Revision Date	e. Scale	
	f. A	dditional Plan or Document Title		g. Date
	5.	If there is more than one property owner, pl listed on this form.	ease attach a list of these	· ·
	6.	Attach proof of mailing for Natural Heritage	and Endangered Species	Program, if needed.
	7.	Attach proof of mailing for Massachusetts D	ivision of Marine Fisheries	s, if needed.
	8. 🛛	Attach NOI Wetland Fee Transmittal Form		
	9. 🛛	Attach Stormwater Report, if needed.		
E.	Fees			
	1. 🛚	Fee Exempt: No filing fee shall be assessed of the Commonwealth, federally recognized authority, or the Massachusetts Bay Transp	Indian tribe housing author	
		ants must submit the following information (in ansmittal Form) to confirm fee payment:	addition to pages 1 and 2	of the NOI Wetland
	2. Munic	ipal Check Number	3. Check date	
	4. State	Check Number	5. Check date	
	6. Payor	name on check: First Name	7. Payor name on check:	Last Name

wpaform3.doc • rev. 2/8/2018 Page 8 of 9



Massachusetts Department of Environmental Protection Bureau of Resource Protection - Wetlands

WPA Form 3 – Notice of Intent

Massachusetts Wetlands Protection Act M.G.L. c. 131, §40

D	led by MassDEP:
FIOVIC	ied by Massucr.
S	T SCORE WELL
	MassDEP File Number
	Document Transaction Number
2440000000	
F	Franklin
7	City/Town

F. Signatures and Submittal Requirements

I hereby certify under the penalties of perjury that the foregoing Notice of Intent and accompanying plans, documents, and supporting data are true and complete to the best of my knowledge. I understand that the Conservation Commission will place notification of this Notice in a local newspaper at the expense of the applicant in accordance with the wetlands regulations, 310 CMR 10.05(5)(a).

I further certify under penalties of perjury that all abutters were notified of this application, pursuant to the requirements of M.G.L. c. 131, § 40. Notice must be made by Certificate of Mailing or in writing by hand delivery or certified mail (return receipt requested) to all abutters within 100 feet of the property line of the project location.

Aaren M. Magure 1. Signature of Applicant	3/20/24 2. Date
3. Signature of Property Owner (if different)	4. Date
5. Signature of Representative (if any)	6. Date

For Conservation Commission:

Two copies of the completed Notice of Intent (Form 3), including supporting plans and documents, two copies of the NOI Wetland Fee Transmittal Form, and the city/town fee payment, to the Conservation Commission by certified mail or hand delivery.

For MassDEP:

One copy of the completed Notice of Intent (Form 3), including supporting plans and documents, one copy of the NOI Wetland Fee Transmittal Form, and a **copy** of the state fee payment to the MassDEP Regional Office (see Instructions) by certified mail or hand delivery.

Other:

If the applicant has checked the "yes" box in any part of Section C, Item 3, above, refer to that section and the Instructions for additional submittal requirements.

The original and copies must be sent simultaneously. Failure by the applicant to send copies in a timely manner may result in dismissal of the Notice of Intent.



Massachusetts Department of Environmental Protection

Bureau of Resource Protection - Wetlands

A. Applicant Information

NOI Wetland Fee Transmittal Form

Massachusetts Wetlands Protection Act M.G.L. c. 131, §40

Important: When filling out forms on the computer, use only the tab key to move your cursor - do not use the return key





Location of Proje		E Lib.			
147 Pond St a. Street Address		Franklin b. City/Town			
		•			
Exempt c. Check number		Exempt d. Fee amount			
c. Check number		d. Fee amount			
. Applicant Mailing	Address:				
Karen		Maguire			
a. First Name		b. Last Name			
	nal Vocational Technical Hig	gh School (School Superintendent)			
c. Organization					
147 Pond St					
d. Mailing Address					
Franklin		MA	02038		
e. City/Town		f. State	g. Zip Code		
508-528-5400 x1	01 508-528-6074	maguire@tri-county.us			
h. Phone Number	i. Fax Number	j. Email Address			
. Property Owner (Property Owner (if different):				
Same as above					
a. First Name		b. Last Name			
c. Organization					
d. Mailing Address					
e. City/Town		f. State	g. Zip Code		
h. Phone Number	i. Fax Number	j. Email Address			

To calculate filing fees, refer to the category fee list and examples in the instructions for filling out WPA Form 3 (Notice of Intent).

B. Fees

Fee should be calculated using the following process & worksheet. *Please see Instructions before filling out worksheet.*

Step 1/Type of Activity: Describe each type of activity that will occur in wetland resource area and buffer zone.

Step 2/Number of Activities: Identify the number of each type of activity.

Step 3/Individual Activity Fee: Identify each activity fee from the six project categories listed in the instructions.

Step 4/Subtotal Activity Fee: Multiply the number of activities (identified in Step 2) times the fee per category (identified in Step 3) to reach a subtotal fee amount. Note: If any of these activities are in a Riverfront Area in addition to another Resource Area or the Buffer Zone, the fee per activity should be multiplied by 1.5 and then added to the subtotal amount.

Step 5/Total Project Fee: Determine the total project fee by adding the subtotal amounts from Step 4.

Step 6/Fee Payments: To calculate the state share of the fee, divide the total fee in half and subtract \$12.50. To calculate the city/town share of the fee, divide the total fee in half and add \$12.50.



Massachusetts Department of Environmental Protection

Bureau of Resource Protection - Wetlands

NOI Wetland Fee Transmittal Form

Massachusetts Wetlands Protection Act M.G.L. c. 131, §40

B. Fe	es (continued)			
Ste	p 1/Type of Activity	Step 2/Number of Activities	Step 3/Individual Activity Fee	Step 4/Subtotal Activity Fee
Exe	empt			Exempt
				_
		Step 5/Te	otal Project Fee	:
		Step 6	/Fee Payments:	
		Total	Project Fee:	Exempt a. Total Fee from Step 5
		State share	of filing Fee:	Exempt b. 1/2 Total Fee less \$12.50
		City/Town shar	e of filling Fee:	Exempt c. 1/2 Total Fee plus \$12.50

C. Submittal Requirements

a.) Complete pages 1 and 2 and send with a check or money order for the state share of the fee, payable to the Commonwealth of Massachusetts.

Department of Environmental Protection Box 4062 Boston, MA 02211

b.) **To the Conservation Commission:** Send the Notice of Intent or Abbreviated Notice of Intent; a **copy** of this form; and the city/town fee payment.

To MassDEP Regional Office (see Instructions): Send a copy of the Notice of Intent or Abbreviated Notice of Intent; a **copy** of this form; and a **copy** of the state fee payment. (E-filers of Notices of Intent may submit these electronically.)

Town of Franklin Conservation Commission

PROPERTY ACCESS SIGNATURE FORM

I	hereby	request	that	the	Franklin	Conser	vation	Com	mission	rev	iew	this
NC	DI/RDA/AN	VRAD app	olicatio	n. I	(we) gra	nt auth	ority to	the	Franklin	Cor	nserva	ation
Co	mmission	members	s and	agent	s to go o	nto my	(our) p	oroper	ty solely	for	purp	oses
	ectly rela mpliance		•			roval of	this a	pplicat	ion and	for	follov	v-up
1	:											

Signature of Property Owner Date

Town of Franklin Conservation Commission

APPLICATION PROCESS SIGNATURE FORM

There are three different applications that can be submitted to undertake work in a jurisdictional area: a Notice of Intent (NOI), a Request for Determination (RDA) and a Minor Buffer Zone Activity (MBZA). All three applications have different criteria for submission and approval and the NOI and RDA are governed by both the state law and the local bylaw. The MBZA is issued under the local bylaw only.

When a potential applicant requests advice from the Conservation Agent on which application to file, the opinion of the Agent is based on the information given by the potential applicant and any other information available to the Agent, e.g. the town's GIS system. The Agent has no legal right to go onto private property at any time until after an application is filed or permission of the property owner is given.

It is important that all applicants understand that after an application is filed, additional information may come to light e.g. via a field inspection or a review of the application, that may impact the scope of the submitted application and the approval process. Therefore, it is the ultimate responsibility of the applicant to decide which application to file.

In light of the above, please sign below indicating an understanding of this policy and submit it with the application.

Signature of Property Owner

Date

(TOWN PROJECT FEE EXEMPT EXCEPT FOR LEGAL ADVERISING AND PEER REVIEW FEES)

Town of Franklin Conservation Commission

LOCAL FILING FEE CALCULATION WORKSHEET

L.	NOTICE OF INTENT (NOI)
l.1.	New Individual Single Family Home (SFH) \$200.00 This includes all projects associated with a SFH
L. 2 .	Work Associated with Existing Residential Property \$50.00 Above-ground pools, fences or other incidental projects involving land disturbance that are not covered by the MBZA
L.3. L.4.	Control of Nuisance Vegetation This category shall not apply to any non-natural deposition of material e.g. vegetative debris Subdivisions \$50.00
	Base Fee \$600.00 Infrastructure in Buffer Zone or Resource Area Roads linear feet x \$2.00 = *Drainage Structures X \$10.00 each = Wetland Resource Area Disturbedsquare feet x \$0.50= (If single family homes are proposed as part of a subdivision application, for each house in jurisdiction, individual NOI fees will apply.)
L.5. I	Multifamily Dwellings, including Condominium Units:MFDU x \$100.00

1.6. Commercial/Industrial

	Base Fee		\$600.00	
	Infrastructure in Buffer Zone or Re Roads *Drainage Structures Wetland Resource Area Dist Buildings All Accessory Improvements	linear fee X \$10.00 urbed square fe X \$125 e	et x \$0.50	= = = =
2.	REQUEST FOR DETERMINATIO	N (RDA)		\$100.00
3.	MINOR BUFFER ZONE ACTIVIT	Y (MBZA)		\$50.00
4.	ABBREVIATED NOTICE OF RES (ANRAD)	OURCE AREA DET		ION =
5.	OTHER PERMITS/SERVICES			
	Order of Conditions Extension Certificate of Compliance Request Certificate Re-Inspection Status Letter for Financial Institution Permit Amendment	n	\$50.00 \$50.00 \$50.00 \$100.00 \$100.00	
6.	FILING FEE CALCULATION			
	Town Share of State Fees (See	NOI Wetland	\$ <u>EX</u>	<u>EMPT</u>
	Fee Transmittal Form) Local Filing Fee Calculated Abo TOTAL Due Town of Franklin (C			EMPT EMPT
	State Share of Filing Fee (See N Fee Transmittal Form)	OI Wetland		
	TOTAL Due DEP (Check No. 2)		\$ <u>EX</u>	<u>EMPT</u>

7. ADVERTISING FEE (Check No. 3)

TBD

The fee will be the exact amount the newspaper charges for that specific advertisement. Once the advertisement is placed with the paper, by the Conservation Commission, the applicant will be notified of the cost and will be

expected to submit a check for that exact amount, payable to the Town of Franklin, to the Conservation Department prior to the first hearing.

*Drainage structures: catch basins, manholes, leaching basins, gutter inlet or any other man-made structure (other than a pipe) for purposes of controlling drainage.



Massachusetts Department of Environmental Protection

Bureau of Resource Protection - Wetlands Program

Checklist for Stormwater Report

A. Introduction

Important: When filling out forms on the computer, use only the tab key to move your cursor - do not use the return key.





A Stormwater Report must be submitted with the Notice of Intent permit application to document compliance with the Stormwater Management Standards. The following checklist is NOT a substitute for the Stormwater Report (which should provide more substantive and detailed information) but is offered here as a tool to help the applicant organize their Stormwater Management documentation for their Report and for the reviewer to assess this information in a consistent format. As noted in the Checklist, the Stormwater Report must contain the engineering computations and supporting information set forth in Volume 3 of the Massachusetts Stormwater Handbook. The Stormwater Report must be prepared and certified by a Registered Professional Engineer (RPE) licensed in the Commonwealth.

The Stormwater Report must include:

- The Stormwater Checklist completed and stamped by a Registered Professional Engineer (see page 2) that certifies that the Stormwater Report contains all required submittals. This Checklist is to be used as the cover for the completed Stormwater Report.
- Applicant/Project Name
- Project Address
- Name of Firm and Registered Professional Engineer that prepared the Report
- Long-Term Pollution Prevention Plan required by Standards 4-6
- Construction Period Pollution Prevention and Erosion and Sedimentation Control Plan required by Standard 8²
- Operation and Maintenance Plan required by Standard 9

In addition to all plans and supporting information, the Stormwater Report must include a brief narrative describing stormwater management practices, including environmentally sensitive site design and LID techniques, along with a diagram depicting runoff through the proposed BMP treatment train. Plans are required to show existing and proposed conditions, identify all wetland resource areas, NRCS soil types, critical areas, Land Uses with Higher Potential Pollutant Loads (LUHPPL), and any areas on the site where infiltration rate is greater than 2.4 inches per hour. The Plans shall identify the drainage areas for both existing and proposed conditions at a scale that enables verification of supporting calculations.

As noted in the Checklist, the Stormwater Management Report shall document compliance with each of the Stormwater Management Standards as provided in the Massachusetts Stormwater Handbook. The soils evaluation and calculations shall be done using the methodologies set forth in Volume 3 of the Massachusetts Stormwater Handbook.

To ensure that the Stormwater Report is complete, applicants are required to fill in the Stormwater Report Checklist by checking the box to indicate that the specified information has been included in the Stormwater Report. If any of the information specified in the checklist has not been submitted, the applicant must provide an explanation. The completed Stormwater Report Checklist and Certification must be submitted with the Stormwater Report.

¹ The Stormwater Report may also include the Illicit Discharge Compliance Statement required by Standard 10. If not included in the Stormwater Report, the Illicit Discharge Compliance Statement must be submitted prior to the discharge of stormwater runoff to the post-construction best management practices.

² For some complex projects, it may not be possible to include the Construction Period Erosion and Sedimentation Control Plan in the Stormwater Report. In that event, the issuing authority has the discretion to issue an Order of Conditions that approves the project and includes a condition requiring the proponent to submit the Construction Period Erosion and Sedimentation Control Plan before commencing any land disturbance activity on the site.



Massachusetts Department of Environmental Protection

Bureau of Resource Protection - Wetlands Program

Checklist for Stormwater Report

B. Stormwater Checklist and Certification

The following checklist is intended to serve as a guide for applicants as to the elements that ordinarily need to be addressed in a complete Stormwater Report. The checklist is also intended to provide conservation commissions and other reviewing authorities with a summary of the components necessary for a comprehensive Stormwater Report that addresses the ten Stormwater Standards.

Note: Because stormwater requirements vary from project to project, it is possible that a complete Stormwater Report may not include information on some of the subjects specified in the Checklist. If it is determined that a specific item does not apply to the project under review, please note that the item is not applicable (N.A.) and provide the reasons for that determination.

A complete checklist must include the Certification set forth below signed by the Registered Professional Engineer who prepared the Stormwater Report.

Registered Professional Engineer's Certification

I have reviewed the Stormwater Report, including the soil evaluation, computations, Long-term Pollution Prevention Plan, the Construction Period Erosion and Sedimentation Control Plan (if included), the Long-term Post-Construction Operation and Maintenance Plan, the Illicit Discharge Compliance Statement (if included) and the plans showing the stormwater management system, and have determined that they have been prepared in accordance with the requirements of the Stormwater Management Standards as further elaborated by the Massachusetts Stormwater Handbook. I have also determined that the information presented in the Stormwater Checklist is accurate and that the information presented in the Stormwater Report accurately reflects conditions at the site as of the date of this permit application.

Registered Professional Engineer Block and Signature



03/20/2024

Signature and Date

Checklist

	ject Type: Is the application for new development, redevelopment, or a mix of new and evelopment?
	New development
	Redevelopment
\boxtimes	Mix of New Development and Redevelopment



Massachusetts Department of Environmental Protection Bureau of Resource Protection - Wetlands Program

Checklist for Stormwater Report

Checklist (continued)

LID Measures: Stormwater Standards require LID measures to be considered. Document what environmentally sensitive design and LID Techniques were considered during the planning and design of the project:				
	No disturbance to any Wetland Resource Areas			
	Site Design Practices (e.g. clustered development, reduced frontage setbacks)			
	Reduced Impervious Area (Redevelopment Only)			
\boxtimes	Minimizing disturbance to existing trees and shrubs			
	LID Site Design Credit Requested:			
	☐ Credit 1			
	Credit 2			
	☐ Credit 3			
	Use of "country drainage" versus curb and gutter conveyance and pipe			
	Bioretention Cells (includes Rain Gardens)			
	Constructed Stormwater Wetlands (includes Gravel Wetlands designs)			
	Treebox Filter			
	Water Quality Swale			
	Grass Channel			
	Green Roof			
	Other (describe):			
Sta	ndard 1: No New Untreated Discharges			
	No new untreated discharges			
	Outlets have been designed so there is no erosion or scour to wetlands and waters of the Commonwealth			
	Supporting calculations specified in Volume 3 of the Massachusetts Stormwater Handbook included.			



Massachusetts Department of Environmental Protection

Bureau of Resource Protection - Wetlands Program

Checklist for Stormwater Report

Checklist (continued) Standard 2: Peak Rate Attenuation Standard 2 waiver requested because the project is located in land subject to coastal storm flowage and stormwater discharge is to a wetland subject to coastal flooding. Evaluation provided to determine whether off-site flooding increases during the 100-year 24-hour storm. Calculations provided to show that post-development peak discharge rates do not exceed predevelopment rates for the 2-year and 10-year 24-hour storms. If evaluation shows that off-site flooding increases during the 100-year 24-hour storm, calculations are also provided to show that post-development peak discharge rates do not exceed pre-development rates for the 100-year 24hour storm. Standard 3: Recharge Soil Analysis provided. Required Recharge Volume calculation provided. Required Recharge volume reduced through use of the LID site Design Credits. Sizing the infiltration, BMPs is based on the following method: Check the method used. Static
 ■
 ■
 ■
 ■
 ■
 ■
 ■
 ■
 ■
 ■
 ■
 ■
 ■
 ■
 ■
 ■
 ■
 ■
 ■
 ■
 ■
 ■
 ■
 ■
 ■
 ■
 ■
 ■
 ■
 ■
 ■
 ■
 ■
 ■
 ■
 ■
 ■
 ■
 ■
 ■
 ■
 ■
 ■
 ■
 ■
 ■
 ■
 ■
 ■
 ■
 ■
 ■
 ■
 ■
 ■
 ■
 ■
 ■
 ■
 ■
 ■
 ■
 ■
 ■
 ■
 ■
 ■
 ■
 ■
 ■
 ■
 ■
 ■
 ■
 ■
 ■
 ■
 ■
 ■
 ■
 ■
 ■
 ■
 ■
 ■
 ■
 ■
 ■
 ■
 ■
 ■
 ■
 ■
 ■
 ■
 ■
 ■
 ■
 ■
 ■
 ■
 ■
 ■
 ■
 ■
 ■
 ■
 ■
 ■
 ■
 ■
 ■
 ■
 ■
 ■
 ■
 ■
 ■
 ■
 ■
 ■
 ■
 ■
 ■
 ■
 ■
 ■
 ■
 ■
 ■
 ■
 ■
 ■
 ■
 ■
 ■
 ■
 ■
 ■
 ■
 ■
 ■
 ■
 ■
 ■
 ■
 ■
 ■
 ■
 ■
 ■
 ■
 ■
 ■
 ■
 ■
 ■
 ■
 ■
 ■
 ■
 ■
 ■
 ■
 ■
 ■
 ■
 ■
 ■
 ■
 ■
 ■
 ■
 ■
 ■
 ■
 ■
 ■
 ■
 ■
 ■
 ■
 ■
 ■
 ■
 ■
 ■
 ■
 ■
 ■
 ■
 ■
 ■
 ■
 ■
 ■
 ■
 ■
 ■
 ■
 ■
 ■
 ■
 ■
 ■
 ■
 ■
 ■
 ■
 ■
 ■
 ■
 ■
 ■
 ■
 ■
 ■
 ■
 ■
 ■
 ■
 ■
 ■
 ■
 ■
 ■
 ■
 ■
 ■
 ■
 ■
 ■
 ■
 ■
 ■
 ■
 ■
 ■
 ■
 ■
 ■
 ■
 ■
 ■
 ■
 ■
 ■
 ■
 ■
 ■
 ■
 ■
 ■
 ■
 ■
 ■
 ■
 ■
 ■
 ■
 ■
 ■
 ■
 ■
 ■
 ■
 ■
 ■
 ■
 ■
 ■
 ■
 ■
 ■
 ■
 ■
 ■
 ■
 ■
 ■
 ■
 ■
 ■
 ■
 ■
 ■
 ■
 ■
 ■
 ■
 ■
 ■
 ■
 ■
 ■
 ■
 ■
 ■
 ■
 ■
 ■
 ■
 ■
 ■
 ■
 ■
 ■
 ■
 ■
 ■
 ■
 ■
 ■
 ■
 ■
 ■
 ■
 ■
 ■
 ■
 ■
 ■
 ■
 ■
 ■
 ■
 ■
 ■
 ■
 ■
 ■
 ■
 ■
 ■
 ■
 ■
 ■
 ■
 Simple Dynamic Dynamic Field¹ Runoff from all impervious areas at the site discharging to the infiltration BMP. Runoff from all impervious areas at the site is *not* discharging to the infiltration BMP and calculations are provided showing that the drainage area contributing runoff to the infiltration BMPs is sufficient to generate the required recharge volume. Recharge BMPs have been sized to infiltrate the Required Recharge Volume. Recharge BMPs have been sized to infiltrate the Required Recharge Volume *only* to the maximum extent practicable for the following reason: Site is comprised solely of C and D soils and/or bedrock at the land surface Solid Waste Landfill pursuant to 310 CMR 19.000 Project is otherwise subject to Stormwater Management Standards only to the maximum extent practicable. Calculations showing that the infiltration BMPs will drain in 72 hours are provided. Property includes a M.G.L. c. 21E site or a solid waste landfill and a mounding analysis is included.

¹ 80% TSS removal is required prior to discharge to infiltration BMP if Dynamic Field method is used.



Massachusetts Department of Environmental Protection Bureau of Resource Protection - Wetlands Program

Checklist for Stormwater Report

Ch	necklist (continued)
Sta	ndard 3: Recharge (continued)
	The infiltration BMP is used to attenuate peak flows during storms greater than or equal to the 10-year 24-hour storm and separation to seasonal high groundwater is less than 4 feet and a mounding analysis is provided.
	Documentation is provided showing that infiltration BMPs do not adversely impact nearby wetland resource areas.
Sta	ndard 4: Water Quality
The	Long-Term Pollution Prevention Plan typically includes the following: Good housekeeping practices; Provisions for storing materials and waste products inside or under cover;
•	Vehicle washing controls; Requirements for routine inspections and maintenance of stormwater BMPs; Spill prevention and response plans; Provisions for maintenance of lawns, gardens, and other landscaped areas; Requirements for storage and use of fertilizers, herbicides, and pesticides; Pet waste management provisions; Provisions for operation and management of septic systems; Provisions for solid waste management; Snow disposal and plowing plans relative to Wetland Resource Areas; Winter Road Salt and/or Sand Use and Storage restrictions; Street sweeping schedules; Provisions for prevention of illicit discharges to the stormwater management system; Documentation that Stormwater BMPs are designed to provide for shutdown and containment in the event of a spill or discharges to or near critical areas or from LUHPPL; Training for staff or personnel involved with implementing Long-Term Pollution Prevention Plan; List of Emergency contacts for implementing Long-Term Pollution Prevention Plan.
	A Long-Term Pollution Prevention Plan is attached to Stormwater Report and is included as an attachment to the Wetlands Notice of Intent. Treatment BMPs subject to the 44% TSS removal pretreatment requirement and the one inch rule for calculating the water quality volume are included, and discharge:
	is within the Zone II or Interim Wellhead Protection Area
	is near or to other critical areas
	is within soils with a rapid infiltration rate (greater than 2.4 inches per hour)
	involves runoff from land uses with higher potential pollutant loads.

☐ The Required Water Quality Volume is reduced through use of the LID site Design Credits.

applicable, the 44% TSS removal pretreatment requirement, are provided.

□ Calculations documenting that the treatment train meets the 80% TSS removal requirement and, if



Massachusetts Department of Environmental Protection Bureau of Resource Protection - Wetlands Program

Checklist (continued)

Checklist for Stormwater Report

Standard 4: Water Quality (continued)					
\boxtimes	The BMP is sized (and calculations provided) based on:				
	☐ The ½" or 1" Water Quality Volume or				
	☐ The equivalent flow rate associated with the Water Quality Volume and documentation is provided showing that the BMP treats the required water quality volume.				
	The applicant proposes to use proprietary BMPs, and documentation supporting use of proprietary BMP and proposed TSS removal rate is provided. This documentation may be in the form of the propriety BMP checklist found in Volume 2, Chapter 4 of the Massachusetts Stormwater Handbook and submitting copies of the TARP Report, STEP Report, and/or other third party studies verifying performance of the proprietary BMPs.				
	A TMDL exists that indicates a need to reduce pollutants other than TSS and documentation showing that the BMPs selected are consistent with the TMDL is provided.				
Sta	ndard 5: Land Uses With Higher Potential Pollutant Loads (LUHPPLs)				
_	The NPDES Multi-Sector General Permit covers the land use and the Stormwater Pollution Prevention Plan (SWPPP) has been included with the Stormwater Report. The NPDES Multi-Sector General Permit covers the land use and the SWPPP will be submitted <i>prior to</i> the discharge of stormwater to the post-construction stormwater BMPs.				
	The NPDES Multi-Sector General Permit does <i>not</i> cover the land use.				
	LUHPPLs are located at the site and industry specific source control and pollution prevention measures have been proposed to reduce or eliminate the exposure of LUHPPLs to rain, snow, snow melt and runoff, and been included in the long term Pollution Prevention Plan.				
	All exposure has been eliminated.				
	All exposure has <i>not</i> been eliminated and all BMPs selected are on MassDEP LUHPPL list.				
	The LUHPPL has the potential to generate runoff with moderate to higher concentrations of oil and grease (e.g. all parking lots with >1000 vehicle trips per day) and the treatment train includes an oil grit separator, a filtering bioretention area, a sand filter or equivalent.				
Sta	Standard 6: Critical Areas				
\boxtimes	The discharge is near or to a critical area and the treatment train includes only BMPs that MassDEP has approved for stormwater discharges to or near that particular class of critical area.				
\square	Critical groups and PMPs are identified in the Stormwater Papert				



Massachusetts Department of Environmental Protection

Bureau of Resource Protection - Wetlands Program

Checklist for Stormwater Report

Checklist (continued)

Inspection Schedule; Maintenance Schedule;

Inspection and Maintenance Log Form.

	Indard 7: Redevelopments and Other Projects Subject to the Standards only to the maximum ent practicable The project is subject to the Stormwater Management Standards only to the maximum Extent Practicable as a:				
	☐ Limited Project				
	 Small Residential Projects: 5-9 single family houses or 5-9 units in a multi-family development provided there is no discharge that may potentially affect a critical area. Small Residential Projects: 2-4 single family houses or 2-4 units in a multi-family development with a discharge to a critical area Marina and/or boatyard provided the hull painting, service and maintenance areas are protected from exposure to rain, snow, snow melt and runoff 				
	☐ Bike Path and/or Foot Path				
	Redevelopment Project				
	Redevelopment portion of mix of new and redevelopment.				
	 Certain standards are not fully met (Standard No. 1, 8, 9, and 10 must always be fully met) and an explanation of why these standards are not met is contained in the Stormwater Report. The project involves redevelopment and a description of all measures that have been taken to improve existing conditions is provided in the Stormwater Report. The redevelopment checklist found in Volume 2 Chapter 3 of the Massachusetts Stormwater Handbook may be used to document that the proposed stormwater management system (a) complies with Standards 2, 3 and the pretreatment and structural BMP requirements of Standards 4-6 to the maximum extent practicable and (b) improves existing conditions. 				
Sta	ndard 8: Construction Period Pollution Prevention and Erosion and Sedimentation Control				
	Construction Period Pollution Prevention and Erosion and Sedimentation Control Plan must include the owing information:				
	 Narrative; Construction Period Operation and Maintenance Plan; Names of Persons or Entity Responsible for Plan Compliance; Construction Period Pollution Prevention Measures; Erosion and Sedimentation Control Plan Drawings; Detail drawings and specifications for erosion control BMPs, including sizing calculations; Vegetation Planning; Site Development Plan; Construction Sequencing Plan; Sequencing of Erosion and Sedimentation Controls; Operation and Maintenance of Erosion and Sedimentation Controls; 				

A Construction Period Pollution Prevention and Erosion and Sedimentation Control Plan containing

the information set forth above has been included in the Stormwater Report.



Massachusetts Department of Environmental Protection Bureau of Resource Protection - Wetlands Program

Checklist for Stormwater Report

Checklist (continued)

	Indard 8: Construction Period Pollution Prevention and Erosion and Sedimentation Control ntinued)
	The project is highly complex and information is included in the Stormwater Report that explains why it is not possible to submit the Construction Period Pollution Prevention and Erosion and Sedimentation Control Plan with the application. A Construction Period Pollution Prevention and Erosion and Sedimentation Control has <i>not</i> been included in the Stormwater Report but will be submitted <i>before</i> land disturbance begins.
	The project is <i>not</i> covered by a NPDES Construction General Permit.
	The project is covered by a NPDES Construction General Permit and a copy of the SWPPP is in the Stormwater Report. The project is covered by a NPDES Construction General Permit but no SWPPP been submitted. The SWPPP will be submitted BEFORE land disturbance begins.
Sta	ndard 9: Operation and Maintenance Plan
	The Post Construction Operation and Maintenance Plan is included in the Stormwater Report and includes the following information:
	☐ Name of the stormwater management system owners;
	☐ Party responsible for operation and maintenance;
	Schedule for implementation of routine and non-routine maintenance tasks;
	☐ Plan showing the location of all stormwater BMPs maintenance access areas;
	☐ Description and delineation of public safety features;
	Estimated operation and maintenance budget; and
	○ Operation and Maintenance Log Form.
	The responsible party is <i>not</i> the owner of the parcel where the BMP is located and the Stormwater Report includes the following submissions:
	A copy of the legal instrument (deed, homeowner's association, utility trust or other legal entity) that establishes the terms of and legal responsibility for the operation and maintenance of the project site stormwater BMPs;
	A plan and easement deed that allows site access for the legal entity to operate and maintain BMP functions.
Sta	ndard 10: Prohibition of Illicit Discharges
	The Long-Term Pollution Prevention Plan includes measures to prevent illicit discharges;
	An Illicit Discharge Compliance Statement is attached;
\boxtimes	NO Illicit Discharge Compliance Statement is attached but will be submitted <i>prior to</i> the discharge of any stormwater to post-construction BMPs.

TABLE OF CONTENTS FOR APPENDIX

APPENDIX 1:

ABUTTER NOTIFICATION, ABUTTER LIST

APPENDIX 2:
TOWN FORM
WPA FORM 4A
ABBREVIATED NOTICE OF RESOURCE AREA DELINEATION (ANRAD)
WETLAND DELINEATION REPORT

APPENDIX 3: VARIANCE REQUESTS

APPENDIX 4: SKETCHES

APPENDIX 5: DRAWING LIST

APPENDIX 1: ABUTTER NOTIFICATION, ABUTTER LIST

Town of Franklin Conservation Commission

NOTIFICATION TO ABUTTERS

Under the Massachusetts Wetlands Protection Act And The Franklin Wetlands Protection Bylaw

In accordance with the second paragraph of Massachusetts General Laws Chapter 131, Section 40, you are hereby notified of the following proposed project:

Stephen Powers has filed an Abbreviated Notice of Resource Area Delineation with the Franklin Conservation Commission for the Tri-County regional Vocational Technical High School on 147 Pond St, Franklin, MA 02038, under the Wetlands Protection Act (M.G.L c.131 §40).

Copies of the Abbreviated Notice of Resource Area Delineation may be examined during regular office hours at 20 A Street, Framingham, MA 01701-4102

Copies may also be examined by contacting the Franklin Conservation Department located at 355 East Central Street, Franklin, MA, (508) 520-4929.

Notice of the public hearing including the date, time, and place will be published at least five (5) days in advance in the Milford Daily News.

Notice of the public hearing including the date, time, and place will be posted in the Franklin Town Hall at least forty eight (48) hours in advance of the public hearing.

The public hearing will be held on Thursday, September 21, 2023, at 7:00 pm, via Zoom, and can be accessed through the Conservation Commission agenda for that night, which will be posted on the Town's website 48 hours prior to the meeting. Please call the Conservation Department at (508) 520-4929 if you have any questions.

You may also contact the Massachusetts Department of Environmental Protection, Central Regional Office, Worcester, MA at (508) 792-7650.

Town of Franklin Conservation Commission

AFFIDAVIT OF SERVICE

Under the Massachusetts Wetlands Protection Act

(To be submitted to the Massachusetts Department of Environmental Protection and the Franklin Conservation Commission when filing an Abbreviated Notice of Resource Area Delineation)

I, Stephen Powers hereby certify under the pains and penalties of perjury that on <u>8/31/2023</u> , I gave Notification to Abutters in compliance with second paragraph of Massachusetts General Laws Chapter 131, Section 40 in connection with the following matter:
An Abbreviated Notice of Resource Area Delineation filed under the Massachusetts Wetlands Protection Act by <u>Stephen Powers</u> with the Franklin Conservation Commission on <u>8/3 l /2023</u> for property located on <u>147 Pond St</u> , Franklin, MA.
The Notification to Abutters form and list of the abutters to whom it was given and their addresses are attached to the Affidavit of Service.
Signature Date



124652

Abutter's List Request Form

Status: Active

Date Created: Jun 7, 2023

Applicant

Angie Howard ahoward@samiotes.com 20 A Street framingham, MASSACHUSETTS 01701 4756668056

Primary Location

147 POND ST Unit TRI-COUNTY REG VOC TECH H S Unit TRI-COUNTY REG VOC TECH H S FRANKLIN, MA 02038

Owner:

TRI-COUNTY REG VOCATIONAL 147 POND ST FRANKLIN, MA 02038

Abutter's List Request Form

Which Board/Commission is requiring this list?

Conservation Commission

What is the purpose for the request?

ANRAD application

How would you like to receive this abutters list?

Emailed

What email address should we use to send you the abutters list?

ahoward@samiotes.com

General Parcel Information

Assessor's Parcel ID

259-004-000-000

Property Street Address

147 Pond St

Property Owner Information

Property Owner

Tri-county Regional Vocational Technical High School

Town/City

Franklin

State

MA

Property Owner's Mailing Address

147 Pond St

Zip/Postal Code

02038

Property Owner Telephone Number

5085285400x101

Requestor's Information

Requestor/Applicant same as Property Owner Information?

Yes

Requestor's Name

Karen Maguire-School Superintendent

Requestor's Telephone Number

5085285400x101

Requestor's Address

147 Pond St

Attachments

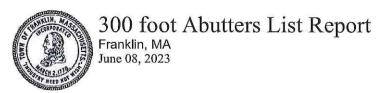
No attachments

History

Date	Activity
Jun 7, 2023 at 10:17 am	Angie Howard started a draft of Record 124652
Jun 7, 2023 at 10:27 am	Angie Howard altered Record 124652, changed ownerEmail from "" to "maguire@tri-county.us"
Jun 7, 2023 at 10:27 am	Angie Howard altered Record 124652, changed ownerPhoneNo from "" to "5085285400"
Jun 7, 2023 at 10:27 am	Angie Howard altered Record 124652, changed ownerStreetName from "147 POND ST " to " POND ST "
Jun 7, 2023 at 10:27 am	Angie Howard altered Record 124652, changed ownerStreetNo from "" to "147"
Jun 7, 2023 at 10:34 am	Angie Howard submitted Record 124652
Jun 7, 2023 at 4:01 pm	completed payment step Abutters List Fee on Record 124652
Jun 7, 2023 at 4:01 pm	approval step Assessors Department Review was assigned to Kevin Doyle on Record 124652

Timeline

Label		Status	Activated	Completed	Assignee	Due Date
	Abutters List Fee	Paid	Jun 7, 2023 at 10:34 am	Jun 7, 2023 at 4:01 pm	- 10.	=
V	Assessors Department Review	Active	Jun 7, 2023 at 4:01 pm		Kevin Doyle	¥
San	Abutters List- USPS Mail	Inactive	-	-		
and I	Abutters List- Email	Inactive	-	-	-	<u>.</u>



Subject Property:

Parcel Number:

259-004-000

CAMA Number:

259-004-000-000

Property Address: 147 POND ST

Mailing Address: TRI-COUNTY REG VOCATIONAL

147 POND ST

FRANKLIN, MA 02038

Abutters:

Parcel Number: CAMA Number:

252-039-000

252-039-000-000

Property Address: 1 MACARTHUR RD

Parcel Number:

258-004-000 258-004-000-000

CAMA Number:

Property Address: 10-14 BROOKVIEW RD

Parcel Number: CAMA Number:

258-004-000 258-004-000-001

Property Address: 10 BROOKVIEW RD

Parcel Number: CAMA Number: 258-004-000 258-004-000-002

Property Address: 12 BROOKVIEW RD

Parcel Number: CAMA Number: 258-004-000 258-004-000-003

Property Address: 14 BROOKVIEW RD

Parcel Number: 258-004-000

CAMA Number: 258-004-000-004 Property Address: 22 BROOKVIEW RD

Parcel Number:

258-004-000 258-004-000-005 CAMA Number: Property Address: 24 BROOKVIEW RD

Parcel Number:

CAMA Number:

258-004-000 258-004-000-006 Property Address: 26 BROOKVIEW RD

Parcel Number:

258-004-000 CAMA Number: 258-004-000-007

Property Address: 30 BROOKVIEW RD

Parcel Number: 258-004-000 CAMA Number: 258-004-000-008

Property Address: 32 BROOKVIEW RD

Mailing Address: KELLEHER JOHN DANIEL III SEARFOSS

KAITLIN ANN 1 MACARTHUR RD FRANKLIN, MA 02038

Mailing Address:

BRENDON PROPERTIES BROOKVIEW DARMOUTH GROUP MATT LARSEN

259 TURNPIKE RD SUITE 110 SOUTHBOROUGH, MA 01772

Mailing Address:

AUERR ALLEN A JR & MARIA TRS 10 **BROOKVIEW REALTY TRUST**

10 BROOKVIEW RD FRANKLIN, MA 02038

Mailing Address: VIJAYAKUMAR VIVEK CHANDERMOHAN SHILPA

12 BROOKVIEW RD

FRANKLIN, MA 02038

AGRAWAL AMIT JAIN ANISHA Mailing Address: 14 BROOKWIEW RD

FRANKLIN, MA 02038

Mailing Address:

YANG JIA CHEN JIALUN 22 BROOKVIEW RD FRANKLIN, MA 02083

Mailing Address:

KUMAR PANKAJ KRISHNA ARUNIMA 24 BROOKVIEW RD

FRANKLIN, MA 02038

Mailing Address: MOYNIHAN PHILIP M MOYNIHAN

ANNEMARIE 26 BROOKVIEW RD

FRANKLIN, MA 02038

Mailing Address:

BASU DEBAJYOTI MAHANTY LIPI

30 BROOKVIEW RD FRANKLIN, MA 02038

Mailing Address: ANEM PRASADA RAO ANEM PADMA

35 PRIMROSE CIR HOPKINTON, MA 01748





Parcel Number: CAMA Number: 258-004-000

Property Address:

258-004-000-009

34 BROOKVIEW RD

258-004-000

Parcel Number: CAMA Number: Property Address:

258-004-000-010 38 BROOKVIEW RD

Parcel Number: CAMA Number:

258-004-000 258-004-000-011 Property Address: 40 BROOKVIEW RD

Parcel Number: CAMA Number:

258-004-000 258-004-000-012 Property Address: 42 BROOKVIEW RD

Parcel Number: CAMA Number: Property Address:

258-004-000 258-004-000-013 46 BROOKVIEW RD

Parcel Number: CAMA Number:

258-004-000 258-004-000-014 Property Address: 48 BROOKVIEW RD

Parcel Number: CAMA Number:

258-004-000 258-004-000-015 Property Address: 50 BROOKVIEW RD

Parcel Number: CAMA Number:

258-004-000-016 Property Address: 54 BROOKVIEW RD

258-004-000

258-004-000

Parcel Number: CAMA Number: Property Address:

258-004-000-017 56 BROOKVIEW RD

Parcel Number: CAMA Number:

258-004-000 258-004-000-018 Property Address: 58 BROOKVIEW RD

Parcel Number:

258-004-000 CAMA Number: 258-004-000-019 Property Address: 62 BROOKVIEW RD

Parcel Number: CAMA Number:

258-004-000 258-004-000-020 Property Address: 64 BROOKVIEW RD Mailing Address: DROUILLARD PATRICK & JENNIFER TRS

34 BROOKVIEW RD REALTY TRUST

34 BROOKVIEW RD FRANKLIN, MA 02038

Mailing Address:

TIERNEY SCOTT TIERNEY HOLLI

38 BROOKVIEW RD FRANKLIN, MA 02038

Mailing Address:

RAVINDRAN ALAN STEVE PRABHAKAR AMELIA SUGANYAPRABHA

40 BROOKVIEW RD FRANKLIN, MA 02038

Mailing Address:

SURESH SHARAN SRINIVASAN JANANI

42 BROOKVIEW RD FRANKLIN, MA 02038

Mailing Address:

RACHHOYA PUNEET MOTHUKURI

ASWINI

46 BROOKVIEW RD FRANKLIN, MA 02038

Mailing Address:

SCOTLAND WILLIAM C & ANITA C TRS SCOTLAND FAM REVOCABLE TRUST

48 BROOKVIEW RD FRANKLIN, MA 02038

Mailing Address:

PRESSWOOD JACQUELINE M TR PRESSWOOD LIVING TRUST

50 BROOKVIEW RD FRANKLIN, MA 02038

Mailing Address:

BABU BALAJI 54 BROOKVIEW RD FRANKLIN, MA 02038

Mailing Address:

CHEEDEPUDI PRADEEP R ANNAPUREDDY HEMALATHA

56 BROOKVIEW RD FRANKLIN, MA 02038

Mailing Address:

CHAGALETI CHANDRA SEKHAR REDDY

MADHARPURAM JYOTHI 58 BROOKVIEW RD FRANKLIN, MA 02038

Mailing Address:

CHITRA KARTHIK GHATTAMANENI

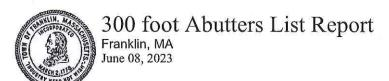
SRAVANI

62 BROOKVIEW RD FRANKLIN, MA 02038

Mailing Address:

BAKER ROBERT A BAKER KARMEN C





Parcel Number: CAMA Number: 258-004-000

258-004-000-021 Property Address: 66 BROOKVIEW RD Mailing Address: KHETTRY ASHISH

66 BROOKVIEW ROAD

FRANKLIN, MA 02038

Parcel Number: CAMA Number:

Property Address:

258-004-000 258-004-000-022 70 BROOKVIEW RD Mailing Address:

NAGAPURI SANKEERTH KUMAR SHER

RADHIKA SAGAR 70 BROOKVIEW RD FRANKLIN, MA 02038

Parcel Number: CAMA Number:

258-004-000 258-004-000-023 Property Address: 72 BROOKVIEW RD

Mailing Address:

SINGHAL VISHAL ARGARWAL PARUL

72 BROOKVIEW RD FRANKLIN, MA 02038

Parcel Number: CAMA Number:

258-004-000 258-004-000-024 Property Address: 74 BROOKVIEW RD

Mailing Address:

JAISWAL DHRUVIL PATEL KINJALBEN

AMRISHBHAI 74 BROOKVIEW RD FRANKLIN, MA 02038

Parcel Number: CAMA Number:

Property Address:

258-004-000 258-004-000-025 78 BROOKVIEW RD Mailing Address:

SAAD FADY SALIB NADINE

78 BROOKVIEW RD FRANKLIN, MA 02038

Parcel Number: CAMA Number:

Property Address:

258-004-000 258-004-000-026 80 BROOKVIEW RD Mailing Address:

KAKARLA RAJ KIRAN KOLISETTY

VINDHYA

80 BROOKVIEW RD FRANKLIN, MA 02038

Parcel Number: CAMA Number:

258-004-000 258-004-000-027 Property Address: 82 BROOKVIEW RD Mailing Address:

SHOCRYLAS HELEN L 82 BROOKVIEW RD

FRANKLIN, MA 02038

Parcel Number: CAMA Number:

258-004-000 258-004-000-028 Property Address: 86 BROOKVIEW RD

Mailing Address: REDDY SRINIVAS R MUPPIDI SWAPNA

86 BROOKVIEW RD FRANKLIN, MA 02038

Parcel Number: CAMA Number:

258-004-000 258-004-000-029 Property Address: 88 BROOKVIEW RD Mailing Address:

SUBOHE ALIFU MALITA NIJIATI

88 BROOKVIEW RD FRANKLIN, MA 02038

Parcel Number: CAMA Number:

258-004-000 258-004-000-030 Property Address: 90 BROOKVIEW RD

Mailing Address: RATHNAM NAVEEN R. VELIVARTHI

PRIYANKA R 90 BROOKVIEW RD

FRANKLIN, MA 02038

Parcel Number: CAMA Number:

258-004-000 258-004-000-031 Property Address: 94 BROOKVIEW RD Mailing Address:

MCGRATH MICHAEL E MCGRATH

KAREN

308 BAMBERG DR BLUFFTON, SC 29910

Parcel Number: CAMA Number:

258-004-000 258-004-000-032 Property Address: 96 BROOKVIEW RD Mailing Address:

KONAKALLA RAVI KIRAN KONAKALLA

SOBHA RANI





Parcel Number:

258-004-000

CAMA Number: Property Address: 258-004-000-033

98 BROOKVIEW RD

Parcel Number:

258-004-000

CAMA Number:

258-004-000-034 Property Address: 100 BROOKVIEW RD

Parcel Number: CAMA Number:

258-004-000 258-004-000-035 Property Address: 4 RIVERSTONE WAY

Parcel Number: CAMA Number:

258-004-000 258-004-000-036

Property Address: 6 RIVERSTONE WAY

Parcel Number: **CAMA Number:** 258-004-000 258-004-000-037

Property Address:

8 RIVERSTONE WAY

Parcel Number: CAMA Number:

258-004-000 258-004-000-038

Property Address: 10 RIVERSTONE WAY

Parcel Number: CAMA Number: 258-004-000 258-004-000-039

258-004-000

Property Address: 11 RIVERSTONE WAY

Parcel Number:

CAMA Number: 258-004-000-040 Property Address: 9 RIVERSTONE WAY

Parcel Number: 258-004-000

CAMA Number: Property Address:

7 RIVERSTONE WAY

258-004-000-041

Parcel Number:

258-004-000 CAMA Number: 258-004-000-042

Property Address: 5 RIVERSTONE WAY

Parcel Number: CAMA Number:

258-004-000 258-004-000-043

Property Address: 114 BROOKVIEW RD

Parcel Number: CAMA Number:

258-004-000-044 Property Address: 116 BROOKVIEW RD Mailing Address: SEELAM MITHUN KUMAR REDDY

KADIYALA AMULYA 98 BROOKVIEW RD FRANKLIN, MA 02038

Mailing Address:

HASSAN HOSSAM SAMY 100 BROOKVIEW RD

FRANKLIN, MA 02038

Mailing Address:

OLSON JAMES B OLSON DIANE A 4 RIVERSTONE WAY

FRANKLIN, MA 02038

Mailing Address:

MANDALI VIKAS YADAV GUNDUBOINA

PRAVALLIKA **6 RIVERSTONE WAY**

FRANKLIN, MA 02038

Mailing Address: NARRA MAHIPAL MADDULA SHIRISHA

8 RIVERSTONE WAY FRANKLIN, MA 02038

Mailing Address: SHEKAR NIDHI SACHIDANANDA

ABHILASH

10 RIVERSTONE WAY FRANKLIN, MA 02038

Mailing Address: SHAFFER JEFFREY S COSTELLO

SUSAN

11 RIVERSTONE WAY FRANKLIN, MA 02038

Mailing Address: PAKKIRU VENKAT R DONTHULA SWATHI

9 RIVERSTONE WAY

FRANKLIN, MA 02038 XIANG DING

Mailing Address: 7 RIVERSTONE WAY

FRANKLIN, MA 02038

Mailing Address: ARENA PATRICK ARENA LISA A

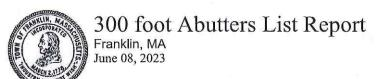
5 RIVERSTONE WAY FRANKLIN, MA 02038

PARALTA ADAM Mailing Address:

114 BROOKVIEW RD FRANKLIN, MA 02038

258-004-000

Mailing Address: UDDANTI NAVEEN SRI GARAPATI SINDHURA



258-004-000 Mailing Address: SRIDHAR RAGHUNANDAN PUDIPEDDI Parcel Number: CAMA Number: 258-004-000-045 SWETA

Property Address: 118 BROOKVIEW RD 118 BROOKVIEW RD FRANKLIN, MA 02038

Parcel Number: 258-004-000 Mailing Address: IANNELLA MARY E CAMA Number: 258-004-000-046 126 BROOKVIEW RD

Property Address: 126 BROOKVIEW RD FRANKLIN, MA 02038

Parcel Number: 258-004-000 Mailing Address: EDWARDS MARK CAMA Number: 258-004-000-047 128 BROOKVIEW RD Property Address: 128 BROOKVIEW RD FRANKLIN, MA 02038

Parcel Number: 258-004-000 Mailing Address: FERGUSON LINDSEY S CAMA Number: 258-004-000-048 130 BROOKVIEW RD Property Address: 130 BROOKVIEW RD FRANKLIN, MA 02038

Parcel Number: 258-004-000 Mailing Address: PEOPLES MARISSA B

258-004-000-049 CAMA Number: 134 BROOKVIEW RD WESTBOROUGH, MA 02038 Property Address: 134 BROOKVIEW RD

Parcel Number: 258-004-000 LINO FRANK LINO GINGER Mailing Address: 136 BROOKVIEW RD CAMA Number: 258-004-000-050

Property Address: FRANKLIN, MA 02038 136 BROOKVIEW RD

Parcel Number: 258-004-000 Mailing Address: DAWDA DIPTI SOMAIYA SHINTAN J

CAMA Number: 258-004-000-051 138 BROOKVIEW RD Property Address: 138 BROOKVIEW RD FRANKLIN, MA 02038

Parcel Number: Mailing Address: GONSALVES GARY M & SUSAN E TRS 258-004-000 CAMA Number: 258-004-000-052 **GONSALVES LIVING TRUST**

Property Address: 142 BROOKVIEW RD 142 BROOKVIEW RD FRANKLIN, MA 02038

Parcel Number: 258-004-000 Mailing Address: KIM YONG-BIN & JAE-SOOK TRS KIM CAMA Number: 258-004-000-053 **FAMILY TRUST**

Property Address: 144 BROOKVIEW RD 144 BROOKVIEW RD FRANKLIN, MA 02038

Parcel Number: 258-004-000 Mailing Address: BUMPUS CRAIG F BUMPUS SHAUNBA R CAMA Number: 258-004-000-054 41 WOOLFORD RD

Property Address: 146 BROOKVIEW RD WRENTHAM, MA 02093

Parcel Number: 258-004-000 Mailing Address: LALOS NICHOLAS A CAMA Number: 258-004-000-055 150 BROOKVIEW RD

Property Address: 150 BROOKVIEW RD FRANKLIN, MA 02038

Parcel Number: 258-004-000 Mailing Address: LEVINE MARK & SHERI TRS LEVINE CAMA Number: 258-004-000-056 FAMILY LIVING TRUST

Property Address: 152 BROOKVIEW RD 10723 MIRASOL DRIVE #508 MIROMAR LAKES, FL 33913



Parcel Number:

258-004-000

CAMA Number:

258-004-000-057

Property Address:

154 BROOKVIEW RD

Parcel Number:

258-004-000 258-004-000-058

CAMA Number:

Property Address: 160 BROOKVIEW RD

Parcel Number: CAMA Number: 258-004-000 258-004-000-059

Property Address: 162 BROOKVIEW RD

Parcel Number: CAMA Number: 258-004-000 258-004-000-060

Property Address:

164 BROOKVIEW RD

Parcel Number:

258-004-000

CAMA Number: Property Address:

258-004-000-061 168 BROOKVIEW RD

Parcel Number: CAMA Number:

258-004-000 258-004-000-062

Property Address: 170 BROOKVIEW RD

Parcel Number: CAMA Number: 258-004-000 258-004-000-063

Property Address: 172 BROOKVIEW RD

258-004-000 258-004-000-064 Property Address: 37 BROOKVIEW RD

Parcel Number:

Parcel Number:

CAMA Number:

258-004-000 258-004-000-065 35 BROOKVIEW RD

Property Address:

CAMA Number:

Parcel Number: CAMA Number:

258-004-000 258-004-000-066 Property Address: 33 BROOKVIEW RD

Property Address: 27 BROOKVIEW RD

Parcel Number:

Parcel Number:

CAMA Number:

CAMA Number:

258-004-000 258-004-000-067

Property Address: 29 BROOKVIEW RD

258-004-000

258-004-000-068

Mailing Address: CALARESE ROGER & CATHERINA TRS CALARESE NOMINEE TR

154 BROOKVIEW ROAD FRANKLIN, MA 02038

Mailing Address:

SHAH RACHIT PATEL KHUSHBOO

160 BROOKVIEW RD FRANKLIN, MA 02038

Mailing Address: DIGIANDOMENICO LISA

162 BROOKVIEW RD FRANKLIN, MA 02038

Mailing Address: DIXIT DURGESH

164 BROOKVIEW RD FRANKLIN, MA 02038

Mailing Address: OFRIEL JANE

168 BROOKVIEW RD FRANKLIN, MA 02038

Mailing Address: RAJABOYINA ANJANEYA VARA PRASAD

170 BROOKVIEW RD FRANKLIN, MA 02038

Mailing Address: **BRUCE KIMBERLEYT RENEE**

172 BROOKVIEW RD FRANKLIN, MA 02038

Mailing Address: BARKER ANGELA

37 BROOKVIEW RD FRANKLIN, MA 02038

Mailing Address:

PSOTA BRIAN PSOTA ANNE MARIE

35 BROOKVIEW RD FRANKLIN, MA 02038

Mailing Address: ADAMS KARL A ADAMS DEBORAH A

33 BROOKVIEW RD FRANKLIN, MA 02038

Mailing Address: MARK E CHARPENTIER FAM IR TR

CHARPENTIER, EMILY K KATHLEEN E CHARPENTIER FAM IR CHARPENTIER,

EMILY

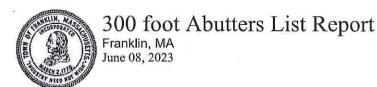
29 BROOKVIEW RD FRANKLIN, MA 02038

Mailing Address:

KONDA VENKATA RAMANA DUDAM

RADHIKA





Parcel Number: **CAMA Number:** 258-004-000

258-004-000-069 Property Address: 25 BROOKVIEW RD Mailing Address:

BARNHART-DOWLING DENISE

25 BROOKVIEW RD FRANKLIN, MA 02038

Parcel Number: CAMA Number: 258-004-000

Mailing Address:

PENTIKIS CHRISTINA K

49 BROOKVIEW RD FRANKLIN, MA 02038

Parcel Number:

CAMA Number:

258-004-000-070 Property Address: 49 BROOKVIEW RD

Mailing Address:

HENRY ROBERT J HENRY CRYSTAL D

51 BROOKVIEW RD FRANKLIN, MA 02038

Parcel Number: CAMA Number:

258-004-000

258-004-000

258-004-000

Property Address: 51 BROOKVIEW RD

258-004-000-071

Mailing Address:

MUVVA VENU BABU CHAVA HARITHA

53 BROOKVIEW RD FRANKLIN, MA 02038

Parcel Number:

258-004-000-072 Property Address: 53 BROOKVIEW RD

Mailing Address: HERRERA YVO ANTHONY YRIMIA

PLAJA CARMEN EMELIA GARCIA

57 BROOKVIEW RD FRANKLIN, MA 02038

CAMA Number:

258-004-000-073 Property Address: 57 BROOKVIEW RD

Mailing Address:

MANKALA RAKESH R

59 BROOKVIEW RD FRANKLIN, MA 02038

Parcel Number: CAMA Number: Property Address:

258-004-000 258-004-000-074 59 BROOKVIEW RD

Parcel Number: CAMA Number:

258-004-000 258-004-000-075 Property Address:

61 BROOKVIEW RD

Mailing Address:

BOOTH ROBERT T & BONNIE H TRS

BOOTH FAMILY REALTY TRUST

61 BROOKVIEW RD FRANKLIN, MA 02038

Parcel Number: CAMA Number:

258-004-000

258-004-000-076 Property Address: 65 BROOKVIEW RD Mailing Address:

SOEIRO DE FARIA RAPHAEL

FRANCISCO SOEIRO DE FARIA JODY

ANN 65 BROOKVIEW RD

FRANKLIN, MA 02038

Parcel Number: CAMA Number:

Property Address:

258-004-000

258-004-000-077 67 BROOKVIEW RD Mailing Address:

RUBIO JOEL MARC DAVID ANNETTE M

67 BROOKVIEW RD FRANKLIN, MA 02038

Parcel Number: CAMA Number:

258-004-000

258-004-000-078 Property Address: 69 BROOKVIEW RD Mailing Address:

GOEL SALIL AGGARWAL SUGANDHA

69 BROOKVIEW RD FRANKLIN, MA 02038

Parcel Number: CAMA Number: 258-004-000

258-004-000-079 Property Address: 77 BROOKVIEW RD Mailing Address:

SULE DISHA SUMAN SAMEER

77 BROOKVIEW RD FRANKLIN, MA 02038

Parcel Number: CAMA Number:

258-004-000 258-004-000-080

Property Address: 79 BROOKVIEW RD

Mailing Address:

MAHENDRAN SATHISH KUMAR PANDARINATHAN RAVATHY





300 foot Abutters List Report

Franklin, MA June 08, 2023

Parcel Number: CAMA Number: 258-004-000

Property Address:

258-004-000-081

81 BROOKVIEW RD

Mailing Address: PETERS JUDY M

81 BROOKVIEW RD

FRANKLIN, MA 02038

Parcel Number: CAMA Number: 258-004-000

258-004-000-082 Property Address: 97 BROOKVIEW RD

Mailing Address: SINGH ABHISHEK SINGH SWATI

97 BROOKVIEW RD FRANKLIN, MA 02038

Parcel Number: CAMA Number: 258-004-000

258-004-000-083 Property Address: 99 BROOKVIEW RD Mailing Address:

KANDANURU RAKESH KUMAR

SINGANAMALA VISHNU PRIYA

99 BROOKVIEW RD FRANKLIN, MA 02038

Parcel Number: CAMA Number:

258-004-000 258-004-000-084

Property Address: 101 BROOKVIEW RD

Mailing Address:

GIDH ADITYA ANIL MENEZES LEANDRA

THOMAS

101 BROOKVIEW RD FRANKLIN, MA 02038

Parcel Number: CAMA Number: 258-004-000 258-004-000-085

121 BROOKVIEW RD Property Address:

Mailing Address:

ASHOKAN ANAND BHAGIRATHI

RAMESH

121 BROOKVIEW RD FRANKLIN, MA 02038

Parcel Number: CAMA Number: 258-004-000 258-004-000-086

Mailing Address:

NAYAK PANGALA GOPALAKRISHNA

VISHAL NAYAK ROOPA VISHAL

123 BROOKVIEW RD FRANKLIN, MA 02038

Parcel Number: CAMA Number: 258-004-000

258-004-000-087 Property Address: 125 BROOKVIEW RD

Property Address: 123 BROOKVIEW RD

Mailing Address:

DAVE DEVANGKUMAR DAVE NEHAL

125 BROOKVIEW RD FRANKLIN, MA 02038

Parcel Number: CAMA Number:

258-004-000 258-004-000-088

Property Address: 129 BROOKVIEW RD

Mailing Address:

CAMARA GABRIEL F CAMARA

LEOVEGILDA F 129 BROOKVIEW RD FRANKLIN, MA 02038

Parcel Number: CAMA Number:

258-004-000 258-004-000-089

Property Address: 131 BROOKVIEW RD

Mailing Address:

RAGAMPETA RAVI CHANDRA

MAHAVADI DIVYA 131 BROOKVIEW RD FRANKLIN, MA 02038

Parcel Number: CAMA Number:

258-004-000

Property Address: 133 BROOKVIEW RD

Property Address: 139 BROOKVIEW RD

258-004-000-090

Mailing Address: LIAO LEE-FENG YEN YU-TING

133 BROOKVIEW RD FRANKLIN, MA 02038

Parcel Number: CAMA Number: 258-004-000

258-004-000-091

Mailing Address:

BHATT MITESH

139 BROOKVIEW RD FRANKLIN, MA 02038

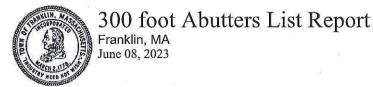
Parcel Number: CAMA Number: 258-004-000

258-004-000-092 Property Address: 141 BROOKVIEW RD Mailing Address:

CHELLAPPA MUTHU NARAYANAN

GURUNATHAN POONGOTHAI





Property Address:

Parcel Number: 258-004-000 Mailing Address: RAGHAVA SUNIL KUMAR REDDY

CAMA Number: 258-004-000-093 BANDARU TATIKONDA VEENA REDDY Property Address: 143 BROOKVIEW RD 143 BROOKVIEW RD

143 BROOKVIEW RD FRANKLIN, MA 02038

Parcel Number: 258-004-000 Mailing Address: AMARAKONDA SURESH KUMAR AMARAKONDA RAJITHA

258-004-000-094 AMARAKONDA RAJITHA 153 BROOKVIEW RD 153 BROOKVIEW RD FRANKLIN, MA 02038

Parcel Number: 258-004-000 Mailing Address: PERUMALLA SHANKA BABU

CAMA Number: 258-004-000-095 PERUMALLA SWAPNA
Property Address: 155 BROOKVIEW RD 155 BROOKVIEW RD
FRANKLIN, MA 02038

Parcel Number: 258-004-000 Mailing Address: SRIRANGAM RAKESH KUMAR REPAKA

CAMA Number: 258-004-000-096 NITHISHA
Property Address: 157 BROOKVIEW RD 157 BROOKVIEW RD FRANKLIN, MA 02038

Parcel Number: 258-005-000 Mailing Address: KATAPODIS PETER J KATAPODIS

CAMA Number: 258-005-000-000 KRISTEN L

Property Address: 198 POND ST 198 POND ST FRANKLIN, MA 02038

Parcel Number: 258-006-000 Mailing Address: REGAN JAMES P REGAN DIANE J

CAMA Number: 258-006-000-000 200 POND ST

Property Address: 200 POND ST FRANKLIN, MA 02038

Parcel Number: 258-007-000 Mailing Address: FICKERT BRENDEN R BILOTTA

CAMA Number: 258-007-000-000 MERIDITH M
Property Address: 2 WALKER RD 2 WALKER RD
FRANKLIN, MA 02038

Parcel Number: 258-023-000 Mailing Address: VISCARDI JOSEPH JOYCE CATHERINE

CAMA Number: 258-023-000-000 L
Property Address: 3 WALKER RD 3 WALKER RD

FRANKLIN, MA 02038

Parcel Number: 258-024-000 Mailing Address: HART JEANNETTE M TR 1 WALKER CAMA Number: 258-024-000-000 ROAD REALTY TRUST

Property Address: 1 WALKER RD 1 WALKER RD FRANKLIN, MA 02038

Parcel Number: 258-025-000 Mailing Address: QUINLAN STEVEN J

 CAMA Number:
 258-025-000-000
 204 POND ST

 Property Address:
 204 POND ST
 FRANKLIN, MA 02038

Parcel Number: 258-026-000 Mailing Address: COMPTON DIANE J COMPTON SETH

CAMA Number: 258-026-000-000 150 REACH RD

Property Address: 220 POND ST

Property Address: 220 POND ST DEER-ISLE, ME 04627

Parcel Number: 258-027-000 Mailing Address: MCCARTHY KAREN M CAMA Number: 258-027-000-000 222 POND ST

Property Address: 222 POND ST FRANKLIN, MA 02038



Parcel Number:

258-030-000

CAMA Number:

258-030-000-000

Property Address:

225 POND ST

258-031-000

Parcel Number: CAMA Number: Property Address: 2-A OVERLOOK DR

258-031-000-000

Parcel Number: CAMA Number:

258-032-000

258-032-000-000 Property Address: 2 OVERLOOK DR

Parcel Number: CAMA Number: 258-033-000 258-033-000-000

Property Address: 4 OVERLOOK DR

Parcel Number: **CAMA Number:** Property Address:

258-034-000 258-034-000-000 6 OVERLOOK DR

Parcel Number: CAMA Number:

258-035-000 258-035-000-000 Property Address: 8 OVERLOOK DR

Parcel Number: CAMA Number:

258-036-000 258-036-000-000

Property Address: 10 OVERLOOK DR

258-037-000

CAMA Number:

Parcel Number:

258-037-000-000 Property Address: 12 OVERLOOK DR

258-038-000

Parcel Number: CAMA Number: Property Address:

258-038-000-000 14 OVERLOOK DR

258-039-000

Parcel Number: CAMA Number:

258-039-000-000 Property Address: 11 OVERLOOK DR

Parcel Number: CAMA Number:

258-040-000 258-040-000-000 Property Address: 9 OVERLOOK DR

Parcel Number: 258-041-000 CAMA Number: 258-041-000-000 Property Address: 7 OVERLOOK DR

Mailing Address: HOWARD CRAIG M BONINA MELISSA

225 POND ST

FRANKLN, MA 02038

Mailing Address: COTTER THOMAS J COTTER LAURA J

2A OVERLOOK DR FRANKLIN, MA 02038

Mailing Address:

BARTLETT SEAN M 2 OVERLOOK DR

FRANKLIN, MA 02038

Mailing Address:

BORUAH PANKAJ BORA KARABI

4 OVERLOOK DR FRANKLIN, MA 02038

Mailing Address:

CONRAD JEFFREY E & KELLIANNE TRS

CONRAD INVESTMENT TRUST 6 OVERLOOK DRIVE

FRANKLIN, MA 02038

Mailing Address: CHAPUT JESSICA BROWN DANIEL

12 BRAE RD

QUINCY, MA 02169

Mailing Address: SHESH RAJIV S SHESH SHIVANI R

10 OVERLOOK DR FRANKLIN, MA 02038

Mailing Address: KANE PAUL G KANE LISA M

12 OVERLOOK DR FRANKLIN, MA 02038-2904

Mailing Address: HEEDER JEFFREY W HEEDER DENISE

14 OVERLOOK DR FRANKLIN, MA 02038

Mailing Address:

FRETZ DANIEL E FRETZ ROBERTA R

11 OVERLOOK DR FRANKLIN, MA 02038

MORRIS PAUL J SR & MARY L TRS Mailing Address:

MARY L MORRIS LIVING TRUST PAUL J

MORRIS LIVING TR 521 NRTH RIVERSIDE DR A-1103 POMPANO BEACH, FL 33062-4742

DHALIWAL IQUBAL S DHALIWAL Mailing Address:

> CHARANJIT K 7 OVERLOOK DR FRANKLIN, MA 02038





300 foot Abutters List Report

Franklin, MA June 08, 2023

Parcel	Number:
CAMA	Number:

258-042-000

258-042-000-000

Property Address: 5 OVERLOOK DR

Parcel Number: CAMA Number: Property Address:

258-043-000 258-043-000-000 3 OVERLOOK DR

Parcel Number:

258-044-000 CAMA Number: 258-044-000-000 Property Address: 1 OVERLOOK DR

Parcel Number: **CAMA Number:**

Property Address:

258-045-000 258-045-000-000

1-A OVERLOOK DR

258-046-000

Parcel Number: CAMA Number: 258-046-000-000 Property Address: 221 POND ST

Parcel Number: CAMA Number:

258-047-000 258-047-000-000 Property Address: 151 POND ST

258-049-000

258-050-000

258-051-000

258-052-000

258-051-000-000

258-052-000-000

Parcel Number:

258-048-000 258-048-000-000 CAMA Number: Property Address: 149 POND ST

Parcel Number: CAMA Number:

258-049-000-000 Property Address: 197 POND ST

Parcel Number: CAMA Number:

258-050-000-000 Property Address: 145 POND ST

Parcel Number: CAMA Number:

Property Address: 4 HILLTOP RD

Parcel Number: CAMA Number:

Property Address: 6 HILLTOP RD

Parcel Number:

CAMA Number: Property Address: 8 HILLTOP RD

258-053-000

258-053-000-000

Mailing Address: SPILLANE WILLIAM F SPILLANE MARIA

5 OVERLOOK DR FRANKLIN, MA 02038

Mailing Address:

GEFFRARD DUCACE CHERY MIRLANDE 3 OVERLOOK DR

FRANKLIN, MA 02038

Mailing Address:

GRIFFITH JOSEPH H IV GRIFFITH

HEATHER L 1 OVERLOOK DR FRANKLIN, MA 02038

Mailing Address:

DULONG PAULA CATHERINE

1 A OVERLOOK DRIVE FRANKLIN, MA 02038

JANICE

151 POND ST FRANKLIN, MA 02038

149 POND ST

197 POND ST

FILOSA SHARON

FRANKLIN, MA 02038

FRANKLIN, MA 02038

Mailing Address:

COMPTON PAUL R COMPTON DIANE J 221 POND ST FRANKLIN, MA 02038

SCHREFFLER HARRY G GRAHAM

Mailing Address:

Mailing Address:

Mailing Address: O BRIEN KELLEY C

Mailing Address:

DOHERTY JR DANIEL P 145 POND ST

FRANKLIN, MA 01581

Mailing Address: PAZNIOKAS JOHN S PAZNIOKAS STEPHANIE J

4 HILLTOP RD FRANKLIN, MA 02038

Mailing Address: CARDIN DARIN P CARDIN AMY G

6 HILLTOP RD

FRANKLIN, MA 02038

Mailing Address: DURKEE CYNTHIA

8 HILLTOP RD



300 foot Abutters List Report

Franklin, MA June 08, 2023

Parcel	Number:
CARAA	N I comple a sec

258-054-000

CAMA Number: Property Address:

258-054-000-000

20 HILLTOP RD

Mailing Address: WARD ROBERT F JR WARD GAYLE A

20 HILLTOP RD

Mailing Address: VERHAEGEN IAN S VERHAEGEN

24 HILLTOP RD FRANKLIN, MA 02038

23 HILLTOP RD FRANKLIN, MA 02038

SANDRA

SUSANJOY

FRANKLIN, MA 02038

NSEREKO PATRICK J NSEREKO

GARLAND RYAN D CARBONE

Parcel Number:

258-055-000

CAMA Number:

258-055-000-000

Property Address: 24 HILLTOP RD

Parcel Number: CAMA Number:

258-056-000 258-056-000-000 Property Address: 23 HILLTOP RD

Parcel Number: CAMA Number:

Parcel Number:

258-057-000 258-057-000-000

Property Address: 21 ROLLING RIDGE RD

258-060-001

258-060-001-000 CAMA Number: Property Address: ROLLING RIDGE RD

Mailing Address:

Mailing Address:

Mailing Address: DAVMAR INC C/O DAVID IVERSON 130 DARTMOUTH RD ST 905

SHANNON J

BOSTON, MA 02116

21 ROLLING RIDGE RD

FRANKLIN, MA 02038

Parcel Number: CAMA Number:

258-061-000 258-061-000-000

Property Address: 13 ROLLING RIDGE RD

Parcel Number: CAMA Number: 258-062-000 258-062-000-000

Property Address: 11 ROLLING RIDGE RD

Mailing Address: MCNAMARA STACEY J ROONEY JARED

13 ROLLING RIDGE RD FRANKLIN, MA 02038

Mailing Address: MENARD RONALD M

11 ROLLING RIDGE RD FRANKLIN, MA 02038

Parcel Number: CAMA Number:

258-063-000 258-063-000-000

Property Address: 9 ROLLING RIDGE RD

Mailing Address:

ABATE CHRISTOPHER ROVALDI ABBY

9 ROLLING RIDGE RD FRANKLIN, MA 02038

Parcel Number: **CAMA Number:**

258-064-000 258-064-000-000

Property Address: 49 HILLTOP RD

Mailing Address:

RUSSELL DEREK RUSSELL JENNIFER E

49 HILLTOP RD FRANKLIN, MA 02038

Parcel Number: **CAMA Number:**

258-065-000 258-065-000-000 45 HILLTOP RD

Mailing Address: IALUNA STEVEN IALUNA JOANNA

45 HILLTOP RD FRANKLIN, MA 02038

Parcel Number: CAMA Number:

Property Address:

258-066-000 258-066-000-000

Property Address: 41 HILLTOP RD

Mailing Address: BOURQUE MICHAEL J BOURQUE GAIL

41 HILLTOP RD FRANKLIN, MA 02038

Parcel Number: CAMA Number:

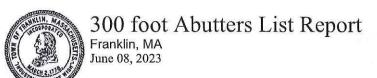
258-067-000 258-067-000-000 Property Address: 37 HILLTOP RD

Mailing Address:

ARNOLD B CRAIG II ARNOLD BELINDA

37 HILLTOP RD FRANKLIN, MA 02038





Parcel Number: 258-068-000 Mailing Address: PARKER WILLIAM R JR & ANNE M TRS CAMA Number: 258-068-000-000 WAP REAL ESTATE TRUST

Property Address: 33 HILLTOP RD 33 HILLTOP RD FRANKLIN, MA 02038

Parcel Number: 258-069-000 Mailing Address: WIPFLER ASHLEY WIPFLER JILL

CAMA Number: 258-069-000-000 29 HILLTOP RD Property Address: 29 HILLTOP RD FRANKLIN, MA 02038

Parcel Number: 258-070-000 Mailing Address: BAILOW ROBERT E & DANA E TRS 52

CAMA Number: 258-070-000-000 HILLTOP ROAD REALTY TRUST
Property Address: 52 HILLTOP RD 52 HILLTOP RD

HILLTOP RD 52 HILLTOP RD FRANKLIN, MA 02038

Parcel Number: 258-071-000 Mailing Address: IRWIN MARC M IRWIN GAIL F

CAMA Number: 258-071-000-000 56 HILLTOP RD Property Address: 56 HILLTOP RD FRANKLIN, MA 02038

Parcel Number: 258-079-000 Mailing Address: DONAHUE LAURENCE L III DONAHUE

CAMA Number: 258-079-000-000 MARSHA
Property Address: 3 HILLTOP RD 3 HILLTOP RD
FRANKLIN, MA 02038

Parcel Number: 258-080-000 Mailing Address: PURVIS PHILLIP D PURVIS KAREN

CAMA Number: 258-080-000-000 137 POND ST

Property Address: 137 POND ST FRANKLIN, MA 02038

Parcel Number: 258-081-000 Mailing Address: WHEELER MICHAEL P WHEELER

CAMA Number: 258-081-000-000 PATRICIA L
Property Address: 129 POND ST 129 POND ST

FRANKLIN, MA 02038

Parcel Number: 259-001-000 Mailing Address: XIE HAE MING CHEN MEI YI CAMA Number: 259-001-000-000 16 OVERLOOK DR

Property Address: 16 OVERLOOK DR FRANKLIN, MA 02038

Parcel Number: 259-002-000 Mailing Address: DHULIPATI BALAJI V ANTHONY MARIA J

CAMA Number: 259-002-000-000 15 OVERLOOK DR
Property Address: 15 OVERLOOK DR FRANKLIN, MA 02038

Parcel Number: 259-003-000 Mailing Address: MURPHY LAUREN A NYINAKU KWEKU

CAMA Number: 259-003-000-000 13 OVERLOOK DR Property Address: 13 OVERLOOK DR FRANKLIN, MA 02038

Parcel Number: 259-004-000 Mailing Address: TRI-COUNTY REG VOCATIONAL

CAMA Number: 259-004-000 147 POND ST

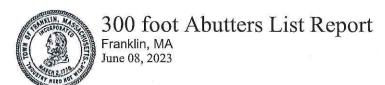
Property Address: 147 POND ST FRANKLIN, MA 02038

Parcel Number: 259-005-000 Mailing Address: HIGHWOOD CONDOMINIUM III GREAT

CAMA Number: 259-005-000-000 NORTH PROPERTY MGMT JACK

Property Address: 138-147 HIGHWOOD DR DONAHUE

138 HIGHWOOD DR FRANKLIN, MA 02038



Parcel Number:

259-005-000

CAMA Number:

259-005-000-001

Property Address:

138 HIGHWOOD DR

Parcel Number: CAMA Number:

259-005-000

259-005-000-002 Property Address: 139 HIGHWOOD DR

Parcel Number:

CAMA Number:

259-005-000 259-005-000-003 Property Address: 140 HIGHWOOD DR

Parcel Number: CAMA Number:

Property Address: 141 HIGHWOOD DR

259-005-000-004

Parcel Number:

259-005-000

CAMA Number: Property Address: 142 HIGHWOOD DR

259-005-000-005

259-005-000

Parcel Number: CAMA Number:

259-005-000 259-005-000-006 Property Address: 143 HIGHWOOD DR

259-005-000

259-005-000

Parcel Number: CAMA Number:

259-005-000-007

Property Address: 144 HIGHWOOD DR

Parcel Number: CAMA Number:

259-005-000-008 Property Address: 145 HIGHWOOD DR

Parcel Number: 259-005-000 259-005-000-009

CAMA Number: Property Address:

146 HIGHWOOD DR

Parcel Number:

259-005-000 CAMA Number: 259-005-000-010

Property Address: 147 HIGHWOOD DR

259-005-000

259-005-000-011

Parcel Number: CAMA Number: Property Address: 148 HIGHWOOD DR

Parcel Number: 259-005-000

CAMA Number: 259-005-000-012 149 HIGHWOOD DR Property Address:

Mailing Address:

BRITTINGHAM CHARLES KENZERSKI

AMANDA

138 HIGHWOOD DR FRANKLIN, MA 02038

Mailing Address:

HORNSBY MALCOLM 139 HIGHWOOD DR FRANKLIN, MA 02038

Mailing Address:

REDFERN LAUREN K

140 HIGHWOOD DR FRANKLIN, MA 02038

COLACE MICHAEL A

Mailing Address:

141 HIGHWOOD DR FRANKLIN, MA 02038

Mailing Address: LAU KAI

11 SHAFFNER LN **DOVER, MA 02030**

Mailing Address: LAU KAI

11 SCHAFFNER **DOVER, MA 02030**

Mailing Address:

PEPERO LAWRENCE R PEPERO DIANE 144 HIGHWOOD DR

FRANKLIN, MA 02038

Mailing Address: BREWER CHARLES B BREWER

MARTHA L

145 HIGHWOOD DR FRANKLIN, MA 02038

ROBBINS LINDA B Mailing Address:

146 HIGHWOOD DR FRANKLIN, MA 02038

Mailing Address:

WOODRING DONALD M WOODRING ANNE MARIE

147 HIGHWOOD DR FRANKLIN, MA 02038

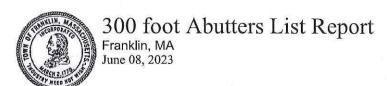
Mailing Address:

TOLLAND JEAN M TR JEAN TOLLAND

REVOCABLE TRUST 148 HIGHWOOD DR FRANKLIN, MA 02038

Mailing Address:

DODD JOSHUA C 149 HIGHWOOD DR



Parcel Number: CAMA Number: 259-005-000

259-005-000-013 Property Address: 150 HIGHWOOD DR Mailing Address:

COCHRANE KIM 150 HIGHWOOD DR

FRANKLIN, MA 02038

Parcel Number: CAMA Number: 259-005-000

Mailing Address:

SIMON KIRK D

12 MARGARETS CV

Property Address:

259-005-000-014 151 HIGHWOOD DR

FRANKLIN, MA 02038

Parcel Number: CAMA Number:

Property Address:

259-005-000 259-005-000-015

Mailing Address:

GIBEAU LAURIE ANN

152 HIGHWOOD DR FRANKLIN, MA 02038

Parcel Number: CAMA Number: 259-005-000

Mailing Address:

MARKHAM JENNIFER MARKHAM

259-005-000-016

Property Address: 153 HIGHWOOD DR

152 HIGHWOOD DR

AUBREY

153 HIGHWOOD DR FRANKLIN, MA 02038

Parcel Number:

259-005-000

Mailing Address:

ADAMS ANDREA

CAMA Number:

259-005-000-017 Property Address: 154 HIGHWOOD DR

154 HIGHWOOD DR

FRANKLIN, MA 02038-2923

Parcel Number: CAMA Number: 259-005-000

Mailing Address:

KERRIGAN GEORGE F III

155 HIGHWOOD DR FRANKLIN, MA 02038

Property Address: 155 HIGHWOOD DR

259-005-000-018

Parcel Number: **CAMA Number:** 259-005-000 259-005-000-019 Mailing Address:

CHEN SIWEI 8 NICHOLAS RD

HOPKINTON, MA 01748

Parcel Number: CAMA Number:

259-005-000 259-005-000-020

Property Address: 156 HIGHWOOD DR

Property Address: 157 HIGHWOOD DR

Property Address: 158 HIGHWOOD DR

Mailing Address: FASULO TAMMY LEE FASULO,

RICHARD J FASULO, CAROL LYN

157 HIGHWOOD DR FRANKLIN, MA 02038

Parcel Number: CAMA Number:

259-005-000

259-005-000-021

Mailing Address:

BURKINSHAW ROBERT W II

BURKINSHAW KATHLEEN M

158 HIGHWOOD DR FRANKLIN, MA 02038

259-005-000

Parcel Number: CAMA Number:

259-005-000-022

Mailing Address:

NAG KAUSHIK PRIYADARSHINI

CHINMAYEE

159 HIGHWOOD DR FRANKLIN, MA 02038

Property Address: 159 HIGHWOOD DR

259-005-000 Mailing Address:

TAYLOR SHAD E TAYLOR AUDRA L

160 HIGHWOOD DR

Parcel Number: CAMA Number: Property Address: 160 HIGHWOOD DR

259-005-000-023

FRANKLIN, MA 02038

Parcel Number:

259-005-000

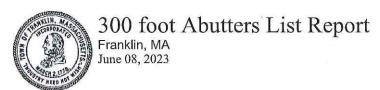
Mailing Address: LIU KANG LIU NA

161 HIGHWOOD DR

CAMA Number:

Property Address: 161 HIGHWOOD DR

259-005-000-024



Parcel Number:

259-005-000

CAMA Number: Property Address: 259-005-000-025

162 HIGHWOOD DR

Mailing Address: REGAN JOHN REGAN MOIRA

162 HIGHWOOD DR

FRANKLIN, MA 02038

Parcel Number: CAMA Number: 259-005-000

259-005-000-026 Property Address: 163 HIGHWOOD DR

Mailing Address: SULLIVAN ELLEN S

372 LAMPLIGHTER DR

MARCO ISLAND, FL 34145-4542

Parcel Number: CAMA Number: 259-006-000

Property Address: 164-171 HIGHWOOD DR

259-006-000-000

Mailing Address:

HIGHWOOD CONDOMINIUM III C/O

LARKIN, JOHN B 164 HIGHWOOD DR FRANKLIN, MA 02038

Parcel Number: CAMA Number:

259-006-000 259-006-000-001 Mailing Address:

LARKIN JOHN B

164 HIGHWOOD DR FRANKLIN, MA 02038

Parcel Number: CAMA Number:

Property Address:

Property Address:

259-006-000

259-006-000-002 165 HIGHWOOD DR

164 HIGHWOOD DR

Mailing Address: BLISS HARRIETT C TR BLISS FAMILY

REALTY TRUST 165 HIGHWOOD DR FRANKLIN, MA 02038

Parcel Number: CAMA Number:

259-006-000 259-006-000-003 Property Address: 166 HIGHWOOD DR

Mailing Address: RAJAGOPAL RAJASEKARAN

166 HIGHWOOD DR FRANKLIN, MA 02038

Parcel Number: CAMA Number:

259-006-000

Property Address: 167 HIGHWOOD DR

259-006-000-004

Mailing Address:

NICKERSON HEATHER

167 HIGHWOOD DR FRANKLIN, MA 02038

Parcel Number: CAMA Number:

259-006-000 259-006-000-005 Property Address: 168 HIGHWOOD DR Mailing Address:

ZHELEZCHEVA DESISLAVA

168 HIGHWOOD DR FRANKLIN, MA 02038

Parcel Number: **CAMA Number:**

259-006-000

259-006-000-006 Property Address: 169 HIGHWOOD DR Mailing Address:

JONES GARY F CARLUCCI-JONES

THERESA

381 OAKLAND PARKWAY FRANKLIN, MA 02038

Parcel Number: CAMA Number:

Property Address:

259-006-000 259-006-000-007

170 HIGHWOOD DR

Mailing Address: ALEXANDER MICHAEL J TR MICHAEL J

ALEXANDER REVO TR 170 HIGHWOOD DR FRANKLIN, MA 02038

Parcel Number:

259-006-000

Mailing Address:

NUNEZ SHANNON LYN

171 HIGHWOOD DR FRANKLIN, MA 02038

CAMA Number: Property Address: 171 HIGHWOOD DR

259-006-000-008

BELLIVEAU ANNE T

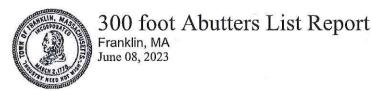
Parcel Number:

259-006-000 259-006-000-009 Mailing Address:

172 HIGHWOOD DR

CAMA Number:

Property Address: 172 HIGHWOOD DR



Parcel Number: CAMA Number:

259-006-000

259-006-000-010 Property Address: 173 HIGHWOOD DR Mailing Address:

HUANG XIAONAN

173 HIGHWOOD DR FRANKLIN, MA 02038

Parcel Number: CAMA Number:

Property Address:

259-006-000

259-006-000-011 174 HIGHWOOD DR Mailing Address:

JANUK LLC

11 FLYNN RD

FRANKLIN, MA 02038

Parcel Number: CAMA Number:

259-006-000 259-006-000-012 Property Address: 175 HIGHWOOD DR Mailing Address:

TILLGREN MICHELLE PETROZZI

MICHAEL

175 HIGHWOOD DR FRANKLIN, MA 02038

Parcel Number:

259-006-000

Mailing Address:

CUDDY MATTHEW J

34 LITTLE TREE LN

CAMA Number: Property Address:

259-006-000-013 176 HIGHWOOD DR

FRAMINGHAM, MA 01701

Parcel Number: CAMA Number: 259-006-000

259-006-000-014 Property Address: 177 HIGHWOOD DR Mailing Address:

THORNHILL JAMES JR & SUZANNE E

TRS ONE JUNA WAY REALTY TRUST

177 HIGHWOOD DR FRANKLIN, MA 02038

Parcel Number: CAMA Number: 259-007-000 259-007-000-000

Property Address: 60-69 HIGHWOOD DR

Mailing Address:

HIGHWOOD CONDOMINIUM II C/O

PIONEER PROP. MGT 146 FOREST STREET FRANKLIN, MA 02038

Parcel Number:

CAMA Number: 60 HIGHWOOD DR Property Address:

259-007-000 259-007-000-001 Mailing Address:

LEAMAN MATTHEW

60 HIGHWOOD DR FRANKLIN, MA 02038

Parcel Number:

CAMA Number:

259-007-000 259-007-000-002

Property Address: 61 HIGHWOOD DR

Mailing Address: FRUIN PAUL

61 HIGHWOOD DR FRANKLIN, MA 02038

Parcel Number: CAMA Number: 259-007-000 259-007-000-003

Mailing Address:

MULLANEY BRIAN G 14 COTTAGE ST

MEDWAY, MA 02053

Parcel Number: CAMA Number:

259-007-000

259-007-000-004

Mailing Address:

YOUNIS MICHELLE 63 HIGHWOOD DR

Property Address: 63 HIGHWOOD DR

Property Address: 62 HIGHWOOD DR

Property Address: 64 HIGHWOOD DR

Property Address: 65 HIGHWOOD DR

FRANKLIN, MA 02038

Parcel Number: CAMA Number: 259-007-000 259-007-000-005 Mailing Address:

RICE KAREN A

64 HIGHWOOD DR BLDG 8 FRANKLIN, MA 02038

Parcel Number: CAMA Number:

259-007-000 259-007-000-006 Mailing Address:

MERCADANTE MICHAEL

94 WALNUT ST

PLAINVILLE, MA 02762





300 foot Abutters List Report

Franklin, MA June 08, 2023

Parcel Number: CAMA Number: 259-007-000

259-007-000-007

Property Address: 66 HIGHWOOD DR

Mailing Address: GHELLI JUSTIN C

66 HIGHWOOD DR FRANKLIN, MA 02038

Parcel Number: CAMA Number: Property Address: 67 HIGHWOOD DR

259-007-000 259-007-000-008

Mailing Address: LISS REBECCA L

67 HIGHWOOD DR FRANKLIN, MA 02038

Parcel Number: CAMA Number: 259-007-000 259-007-000-009

Mailing Address:

BANDARU SATHYAJIT SAI

RAVINUTHALA MADHURI 68 HIGHWOOD DR

Property Address: 68 HIGHWOOD DR

FRANKLIN, MA 02038

FERULLO MICHELLE L

Parcel Number: CAMA Number:

259-007-000 259-007-000-010 Property Address: 69 HIGHWOOD DR Mailing Address:

69 HIGHWOOD DR FRANKLIN, MA 02038

Parcel Number: CAMA Number:

Property Address:

259-007-000

259-007-000-011

70 HIGHWOOD DR

Mailing Address: ALLARD ALLISON

70 HIGHWOOD DR FRANKLIN, MA 02038

Parcel Number: CAMA Number:

259-007-000 259-007-000-012

Mailing Address: CAMPBELL CHELSEA E

71 HIGHWOOD DR FRANKLIN, MA 02038

Parcel Number: CAMA Number:

259-007-000

Property Address: 71 HIGHWOOD DR

259-007-000-013 Property Address: 72 HIGHWOOD DR Mailing Address:

GARDENIER NICOLE C

72 HIGHWOOD DR FRANKLIN, MA 02038

Parcel Number: CAMA Number:

259-007-000

259-007-000-014 73 HIGHWOOD DR Mailing Address:

BLANCHARD KAREN E

73 HIGHWOOD DR FRANKLIN, MA 02038

Parcel Number:

259-007-000

Mailing Address:

BUCHANAN JOHN S

CAMA Number: Property Address:

Property Address:

259-007-000-015 74 HIGHWOOD DR

74 HIGHWOOD DR FRANKLIN, MA 02038

Parcel Number:

Property Address:

259-007-000

CAMA Number:

259-007-000-016 75 HIGHWOOD DR Mailing Address: CARBONE CHRISTINE

75 HIGHWOOD DR FRANKLIN, MA 02038

Parcel Number:

259-007-000

Mailing Address:

JANUK LLC

CAMA Number:

259-007-000-017 Property Address: 76 HIGHWOOD DR 11 FLYNN RD

FRANKLIN, MA 02038

Parcel Number:

259-007-000

Mailing Address: BHATIA DEVYANDU & DEEPIKA TRS

CAMA Number:

259-007-000-018 Property Address: 77 HIGHWOOD DR **BHATIA LIVING TRUST** 25 MARY JANE ROAD FRANKLIN, MA 02038





Parcel Number: CAMA Number: 259-007-000

259-007-000-019 Property Address: 78 HIGHWOOD DR Mailing Address:

NECCHI CHRISTOPHER

78 HIGHWOOD DR FRANKLIN, MA 02038

Parcel Number: CAMA Number:

259-007-000 259-007-000-020 Property Address: 79 HIGHWOOD DR Mailing Address:

GREELEY BRIAN ANTHONY 79 HIGHWOOD DRIVE

FRANKLIN, MA 02038

Parcel Number: CAMA Number: 259-007-002 259-007-002-000 Mailing Address:

FRANKLIN MUNICIPAL AFFORDABLE

HOUSING TRUST FUND 355 EAST CENTRAL STREET

FRANKLIN, MA 02038

Parcel Number:

259-026-000

Property Address: VETERANS MEMORIAL DR

Mailing Address:

BARRY KEVIN M BARRY ERISELDA

175 IRONDEQUOIT ROAD FRANKLIN, MA 02038

CAMA Number:

259-026-000-000

Property Address: 175 IRONDEQUOIT RD

Mailing Address:

GRIFFIN RYAN M BARRON JULIANNE F

341 MUCCIARONE RD FRANKLIN, MA 02038

Parcel Number: CAMA Number: 259-027-000 259-027-000-000

Property Address: 341 MUCCIARONE RD

Mailing Address:

ARENA ROBERT R ARENA CHERYL A

349 MUCCIARONE RD FRANKLIN, MA 02038

Parcel Number: CAMA Number: Property Address:

Parcel Number:

CAMA Number:

Property Address:

259-028-000

259-029-000

259-028-000-000

259-029-000-000

349 MUCCIARONE RD

342 MUCCIARONE RD

Mailing Address:

BREWER JEFFREY L BREWER ANNE

MARIE

342 MUCCIARONE RD FRANKLIN, MA 02038

Parcel Number:

259-037-000 259-037-000-000

CAMA Number: Property Address: 160 DAILEY DR Mailing Address:

FITZGERALD JAMES F FITZGERALD

JENNIFER S 160 DAILEY DR FRANKLIN, MA 02038

Parcel Number: CAMA Number:

Property Address:

259-038-000

259-038-000-000

357 MUCCIARONE RD

Mailing Address:

DINARDO AARON D DINARDO LAUREN

357 MUCCIARONE ROAD FRANKLIN, MA 02038

Parcel Number:

259-039-000 259-039-000-000

CAMA Number: Property Address: 365 MUCCIARONE RD Mailing Address:

DRAKE PATRICK M DRAKE ELISA L

365 MUCCIARONE RD FRANKLIN, MA 02038

Parcel Number: CAMA Number:

259-040-000

259-040-000-000 Property Address: 366 MUCCIARONE RD Mailing Address:

MELLOR EILEEN F 366 MUCCIARONE RD

FRANKLIN, MA 02038

Parcel Number:

259-045-000

Mailing Address: HENAULT DAVID L HENAULT JANUARY

4 MACARTHUR RD FRANKLIN, MA 02038

CAMA Number:

259-045-000-000

Property Address: 4 MACARTHUR RD





300 foot Abutters List Report

Franklin, MA June 08, 2023

Parcel Number: CAMA Number:

Parcel Number:

259-046-000

Property Address:

259-046-000-000 6 MACARTHUR RD

259-047-000

CAMA Number: Property Address: 8 MACARTHUR RD

259-047-000-000

Parcel Number: CAMA Number:

259-048-000 259-048-000-000 Property Address: 10 MACARTHUR RD

Parcel Number: CAMA Number: 259-049-000 259-049-000-000

Property Address: 378 MUCCIARONE RD

Parcel Number: CAMA Number: 259-050-000 259-050-000-000

Property Address: 373 MUCCIARONE RD

Parcel Number: CAMA Number:

259-052-000 259-052-000-000 Property Address: 15 MACARTHUR RD

Parcel Number:

259-053-000 259-053-000-000 CAMA Number:

Property Address: 11 MACARTHUR RD

Parcel Number: CAMA Number:

259-054-000-000 Property Address: 9 MACARTHUR RD

259-054-000

Parcel Number: CAMA Number:

Property Address:

259-055-000 259-055-000-000 7 MACARTHUR RD

Parcel Number:

259-056-000 CAMA Number: 259-056-000-000 Property Address: 5 MACARTHUR RD

Parcel Number:

259-057-000 CAMA Number: 259-057-000-000 Property Address: 3 MACARTHUR RD

Parcel Number: CAMA Number:

270-015-000 270-015-000-000

Property Address: 620 OLD WEST CENTRAL ST

Mailing Address: CEURVELS NICHOLAS CEURVELS

LINDSEY C

6 MACARTHUR RD FRANKLIN, MA 02038

Mailing Address: CHIN SOON

8 MACARTHUR RD FRANKLIN, MA 02038

Mailing Address:

WILLIAMS ROBERT J & GINA E TRS GINA WILLIAMS 2012 REVOC TRUST

10 MACARTHUR RD FRANKLIN, MA 02038

Mailing Address:

PARAD DENNIS J PARAD MONIKA M

378 MUCCIARONE RD FRANKLIN, MA 02038

Mailing Address:

GELINEAU HENRIETTE M TR GELINEAU

REVOCABLE TRUST 373 MUCCIARONE RD FRANKLIN, MA 02038

Mailing Address:

YASUTOVICH ALAN M YASUTOVICH

MARY JO

15 MACARTHUR RD FRANKLIN, MA 02038

BROVELLI JAMES A BROVELLI RUTH M Mailing Address:

11 MACARTHUR RD FRANKLIN, MA 02038

Mailing Address:

CUSHING MATTHEW ROMA OLIVIA

9 MACARTHUR RD FRANKLIN, MA 02038

Mailing Address: BAGLEY DINA M BAGLEY STEVEN

7 MACARTHUR RD FRANKLIN, MA 02038

Mailing Address: CHAFFEE JOHN M CHAFFEE LORI H 5 MACARTHUR RD

FRANKLIN, MA 02038

Mailing Address:

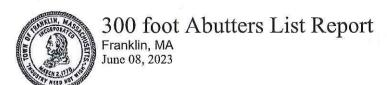
SKAZA STEPHEN J SKAZA JULIE E

3 MACARTHUR RD FRANKLIN, MA 02038

Mailing Address:

PINTO ANTONIO L 100 MEDWAY ROAD MILFORD, MA 01757





Parcel Number: CAMA Number: 270-016-000

270-016-000-000

Property Address: 621 OLD WEST CENTRAL ST

Mailing Address: PUGA LUI S PUGA JENNIFER M

621 OLD WEST CENTRAL ST

FRANKLIN, MA 02038

Parcel Number: CAMA Number: 270-017-000

Property Address: OLD WEST CENTRAL ST

270-017-000-000

Mailing Address:

TRI-COUNTY REG VOCATIONAL

147 POND ST

FRANKLIN, MA 02038

Parcel Number: CAMA Number: 270-019-000 270-019-000-000

Property Address: 603 OLD WEST CENTRAL ST

Mailing Address:

RANIERI DONALD G RANIERI

MARGARET C P.O. BOX Q

FRANKLIN, MA 02038

Parcel Number: CAMA Number: 270-020-000 270-020-000-000 Mailing Address:

LEDGEWOOD CONDOMINIUM

PO BOX 2283

Property Address: 599-A&B OLD WEST CENTRAL ST

PLAINVILLE, MA 02762

Parcel Number: CAMA Number: 270-020-000

Property Address: 599 OLD WEST CENTRAL ST

270-020-000-001

Mailing Address:

WHEELER RAYMOND J 599 WEST CENTRAL ST

FRANKLIN, MA 02038

Parcel Number: CAMA Number: 270-020-000

Property Address: 599 OLD WEST CENTRAL ST

270-020-000-002

Mailing Address:

NELSON ANDREW P NELSON NARDA J

599 WEST CENTRAL ST, UNIT A-2

FRANKLIN, MA 02038

Parcel Number: CAMA Number:

270-020-000

270-020-000-003

Property Address: 599 OLD WEST CENTRAL ST

Mailing Address:

MACLEAN LORENA G C/O LORENA

MUNK

11 WAVENEY RD

FRAMINGHAM, MA 01701-3633

Parcel Number: CAMA Number: 270-020-000

Property Address: 599 OLD WEST CENTRAL ST

270-020-000-004

Mailing Address:

BUXTON PHILIP J L/E BUXTON, JOHN

PAUL J/T VEILLEUX, LAURA ANNE J/T

599 W CENTRAL ST UT 4A FRANKLIN, MA 02038

Parcel Number: CAMA Number: 270-020-000

Property Address: 599 OLD WEST CENTRAL ST

270-020-000-005

Mailing Address:

WHITMAN BRANDON C WHITMAN

KARRIE L

635 PULASKI BOULEVARD BELLINGHAM, MA 02019

Parcel Number: CAMA Number: 270-020-000

Property Address: 599 OLD WEST CENTRAL ST

270-020-000-006

Mailing Address:

THIBEDEAU SUSAN E & JOHN F TRS

THE 599 OLD WEST CTRL RLTY TR

160 ELLERY ST

WRENTHAM, MA 02093

Parcel Number: CAMA Number:

270-020-000 270-020-000-007 Mailing Address:

ROGESKI WILLIAM D ROGESKI

FLORAME F

599 W CENTRAL ST UNIT 7A FRANKLIN, MA 02038

Parcel Number:

270-020-000

Property Address: 599 OLD WEST CENTRAL ST

Mailing Address:

DASILVA ADENILDO

CAMA Number: Property Address: 599 OLD WEST CENTRAL ST

270-020-000-008

599 OLD WEST CENTRAL ST BLDG A

UNIT 8





Parcel Number:

270-020-000

CAMA Number:

270-020-000-009

Property Address: 599 OLD WEST CENTRAL ST

Parcel Number:

270-020-000

CAMA Number:

270-020-000-010

Property Address: 599 OLD WEST CENTRAL ST

Parcel Number:

270-020-000

CAMA Number:

270-020-000-011

Property Address: 599 OLD WEST CENTRAL ST

Parcel Number: CAMA Number: 270-020-000

270-020-000-012

Property Address: 599 OLD WEST CENTRAL ST

Parcel Number:

270-020-000

CAMA Number: Property Address:

270-020-000-013

599 OLD WEST CENTRAL ST

Parcel Number:

270-020-000

CAMA Number:

270-020-000-014 Property Address: 599 OLD WEST CENTRAL ST

Parcel Number:

270-020-000

CAMA Number:

270-020-000-015

Property Address: 599 OLD WEST CENTRAL ST

Parcel Number: CAMA Number: 270-020-000 270-020-000-016

Property Address: 599 OLD WEST CENTRAL ST

Parcel Number:

270-020-000

CAMA Number:

270-020-000-017

Property Address: 599 OLD WEST CENTRAL ST

Parcel Number:

CAMA Number:

270-020-000 270-020-000-018

Parcel Number:

Property Address: 599 OLD WEST CENTRAL ST

270-020-000

CAMA Number:

270-020-000-019

Property Address: 599 OLD WEST CENTRAL ST

Parcel Number:

270-020-000 270-020-000-020

CAMA Number:

Property Address: 599 OLD WEST CENTRAL ST

Mailing Address: ARSENAULT PAULA

Mailing Address: SCIMONE DAVID F

Mailing Address: LORANGER NICHOLAS

Mailing Address: DAVIES REIDAR S

Mailing Address: BAILEY CAROL M

Mailing Address: PAGNINI RONALD A JR

Mailing Address: LANE LAURA

Mailing Address: RIDGE JAMES

Mailing Address:

Mailing Address:

Mailing Address:

599 W CENTRAL ST UNT 9A

599 W CENTRAL ST UT 11A

599 OLD WEST CENTRAL ST A-12

599 WEST CENTRAL ST UNIT 2B

599 OLD WEST CENTRAL ST - UNIT A10

FRANKLIN, MA 02038

FRANKLIN, MA 02038

FRANKLIN, MA 02038

FRANKLIN, MA 02038

208 MAIN ST SUITE 118

MILFORD, MA 01757

FRANKLIN, MA 02038

CORSIGLIA KERRY

FRANKLIN, MA 02038

837 UPPER UNION LLC

FRANKLIN, MA 02038

396 W WRENTHAM RD CUMBERLAND, RI 02864-1005

FRANKLIN, MA 02038

HOPKINTON, MA 01748

44 GLEN ROAD

28 SAHLIN CIR

11 SHEILA LN

ROGER P

Mailing Address: EBIED RAMY EBIED RAMEZ

599 OLD WEST CENTRAL ST UT B-8

LARIVIERE ROBERTA A LARIVIERE

599 OLD W CENTRAL ST UNIT B-6

FRANKLIN, MA 02038

www.cai-tech.com This information is believed to be correct but is subject to change and is not warrantied.



Parcel Number:

270-020-000

CAMA Number:

270-020-000-021

Property Address: 599 OLD WEST CENTRAL ST

Mailing Address: WOLFE ROY B

599 W CENTRAL ST UT B9

FRANKLIN, MA 02038

Parcel Number: CAMA Number: 270-020-000

270-020-000-022

Property Address: 599 OLD WEST CENTRAL ST

Mailing Address:

DANFOURTH DEBORAH L 599 W CENTRAL ST UT 10B

FRANKLIN, MA 02038

Parcel Number:

270-020-000

CAMA Number:

270-020-000-023 Property Address: 599 OLD WEST CENTRAL ST

Mailing Address: HWANG YOUNG O

599 W CENTRAL ST UT 11B

FRANKLIN, MA 02038

Parcel Number: CAMA Number:

270-020-000

Mailing Address:

YANG GUOHAN

15 LEWIS ROAD

270-020-000-024 Property Address: 599 OLD WEST CENTRAL ST

MANSFIELD, MA 02048

Parcel Number: CAMA Number: 270-020-000

270-020-000-025 Property Address: 599 OLD WEST CENTRAL ST Mailing Address:

MILLER LOIS E

599 W. CENTRAL ST UT 1C

FRANKLIN, MA 02038

Parcel Number:

270-020-000

CAMA Number:

270-020-000-026

Property Address: 599 OLD WEST CENTRAL ST

Mailing Address:

STEWART SCOTT B STEWART MARY

PO BOX 301

MENDON, MA 01756

Parcel Number: CAMA Number: 270-020-000

270-020-000-027

Mailing Address: JONES CONSTANCE A

599 WEST CENTRAL ST, #3C

FRANKLIN, MA 02038

Parcel Number: CAMA Number:

270-020-000

Property Address: 599 OLD WEST CENTRAL ST

270-020-000-028 Property Address: 599 OLD WEST CENTRAL ST

Mailing Address: MORIN RICHARD A

599 W CENTRAL ST UNIT 4C

FRANKLIN, MA 02038

Parcel Number:

270-020-000

CAMA Number:

Property Address: 599 OLD WEST CENTRAL ST

270-020-000-029

Mailing Address:

VINLUAN AMELIA LOPEZ

208 WARREN ST

NEEDHAM, MA 02492

Parcel Number: CAMA Number:

Property Address: 599 OLD WEST CENTRAL ST

270-020-000 270-020-000-030 Mailing Address:

WARREN ANTHONY J WARREN

PATRICIA S

599 W CENTRAL ST UNIT C6

FRANKLIN, MA 02038

Parcel Number:

270-020-000 270-020-000-031

CAMA Number: Property Address: 599 OLD WEST CENTRAL ST Mailing Address: RHEAUME TY L

599 OLD WEST CENTRAL ST - UNIT C7

FRANKLIN, MA 02038

Parcel Number: CAMA Number: 270-020-000

Mailing Address: PEREIRA NICHOLAS FRANKLIN

Property Address: 599 OLD WEST CENTRAL ST

270-020-000-032

599 OLD WEST CENTRAL ST UNIT C-8





300 foot Abutters List Report

Franklin, MA June 08, 2023

Parcel Number: CAMA Number: 270-020-000

270-020-000-033

Property Address: 599 OLD WEST CENTRAL ST

270-020-000

CAMA Number:

Parcel Number:

270-020-000-034 Property Address: 599 OLD WEST CENTRAL ST

Parcel Number:

270-020-000 270-020-000-035

CAMA Number:

Property Address: 599 OLD WEST CENTRAL ST

Parcel Number: CAMA Number: 270-020-000 270-020-000-036

Property Address: 599 OLD WEST CENTRAL ST

Parcel Number:

270-020-000

CAMA Number:

Property Address: 599 OLD WEST CENTRAL ST

270-020-000-037

Parcel Number: CAMA Number: 270-020-000 270-020-000-038

Property Address: 599 OLD WEST CENTRAL ST

Parcel Number:

270-020-000 270-020-000-039

CAMA Number:

Property Address: 599 OLD WEST CENTRAL ST

Parcel Number: CAMA Number:

270-020-000 270-020-000-040

Property Address: 599 OLD WEST CENTRAL ST

Parcel Number: CAMA Number: 270-020-000

270-020-000-041

Property Address: 599 OLD WEST CENTRAL ST

Parcel Number:

270-020-000 270-020-000-042

CAMA Number: Property Address: 599 OLD WEST CENTRAL ST

Parcel Number:

270-020-000

CAMA Number:

Parcel Number:

CAMA Number:

270-020-000-043

270-020-000

Property Address: 599 OLD WEST CENTRAL ST

270-020-000-044

Property Address: 599 OLD WEST CENTRAL ST

Mailing Address: SHARPE JR PAUL J

6 CARPENTER DR

Mailing Address: DEVINE DEBORAH M

25 DRIFTWOOD CIR

Mailing Address: REEDER PAUL E II & AMY R AMY R

PAUL E & AMY R

Mailing Address: NOORJANIAN GREGORY A

Mailing Address: MCDONALD NANCY V

34 OAK DR

FRANKLIN, MA 02038

UPTON, MA 01568

FRANKLIN, MA 02038

FRANKLIN, MA 02038

FERNANDES JESSICA D

599 W CENTRAL ST UT 3D FRANKLIN, MA 02038

BRAINTREE, MA 02184-5508

599 W CENTRAL ST UNIT D5

FRANKLIN, MA 02038

Mailing Address: ANDREWS KAREN ANDREWS KURT M

FRANKLIN, MA 02038

599 W CENTRAL ST UTD6

599 WEST CENTRAL ST, UT D7

27 S BOW ST APT 5 MILFORD, MA 01757-3340

Mailing Address: ROLLO JUSTIN ROLLO COURTNEY

34 HERBERT RD

Mailing Address: DAVISON GEORGE W DAVISON

DRUSCILLA S

Mailing Address: HARLAND DENISE M

Mailing Address: MCCARTHY LINDA D MCARTHY

EDWARD W

Mailing Address: BRYAN MICHAEL BRYAN JEANNE

Mailing Address: FERNANDES FILHO RUY W

NORWOOD, MA 02062

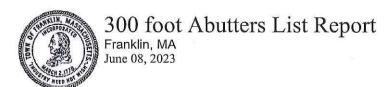
REEDER REVOCABLE TRUST REEDER

599 OLD WEST CENTRAL ST UNIT C-10

599 OLD WEST CENTRAL ST - C-12

599 OLD WEST CENTRAL ST - UNIT D-1

FRANKLIN, MA 02038



270-020-000

270-020-000-045

Property Address: 599 OLD WEST CENTRAL ST

Mailing Address: HARRIS MATTHEW

599 OLD WEST ST UNIT D-9

FRANKLIN, MA 02038

Parcel Number: CAMA Number:

270-020-000 Property Address: 599 OLD WEST CENTRAL ST

270-020-000-047 Property Address: 599 OLD WEST CENTRAL ST

270-020-000-046

Mailing Address:

COSTELLO ROBERT M & MARY L TRS

LUNACOST TRUST 30 SKYLINE DR

FRANKLIN, MA 02038

Parcel Number: CAMA Number: 270-020-000

Mailing Address: LAFLAMME KATHLEEN A TR KATHLEEN

A LAFLAMME 2018 TR 599 W CENTRAL ST UT 11D FRANKLIN, MA 02038

Parcel Number:

270-020-000

Mailing Address:

RICHARDS JANET L

599 W CENTRAL ST UT 12D FRANKLIN, MA 02038

CAMA Number:

270-020-000-048

Property Address: 599 OLD WEST CENTRAL ST

FRANKLIN CROSSING CONDOMINIUM

Parcel Number: 270-021-000 270-021-000-000 CAMA Number:

Property Address: 201-612 FRANKLIN CROSSING RD

Mailing Address: BRIGS PROPERTY MANAGEMENT RIK

> LYNCH 589 CONCORD ST

HOLLISTON, MA 01746

Parcel Number: CAMA Number: 270-021-000

270-021-000-001

Mailing Address: DEVINE THOMAS A DEVINE BARBARH H

59 SOUTH ST

FRANKLIN, MA 02038

Parcel Number: CAMA Number:

270-021-000

Property Address: 202 FRANKLIN CROSSING RD

Property Address: 201 FRANKLIN CROSSING RD

270-021-000-002

Mailing Address: GRIFFITH DOROTHY J 202 FRANKLIN CROSS RD

FRANKLIN, MA 02038

Parcel Number: CAMA Number:

270-021-000

Property Address: 203 FRANKLIN CROSSING RD

270-021-000-003

270-021-000-004

Mailing Address:

TRABOULSSI JOSEPH A & CHRISTINE TRS TRABOULSSI FAMILY REVO LIV TR

415 THURSTON ST WRENTHAM, MA 02093

Parcel Number: CAMA Number:

270-021-000

Mailing Address: CIAVARRA ROBERT CIAVARRA

CHRISTINE

Property Address: 204 FRANKLIN CROSSING RD

204 FRANKLIN CROSSING RD

FRANKLIN, MA 02038

Parcel Number:

270-021-000

Mailing Address: AR PROPERTY LLC

1 WINDSONG WAY

CAMA Number: Property Address: 205 FRANKLIN CROSSING RD

270-021-000-005

HOPKINTON, MA 01748

270-021-000

Mailing Address: GARRITY H PHILIP III GARRITY CAROL J

Parcel Number: CAMA Number:

270-021-000-006

421 BEVERLY RD

Property Address: 206 FRANKLIN CROSSING RD

FRANKLIN, MA 02038

Parcel Number:

270-021-000

Mailing Address: BALARAMAN PRASANNA

270-021-000-007

5 DERBY LN

CAMA Number:

Property Address: 207 FRANKLIN CROSSING RD



Franklin, MA June 08, 2023

Parcel Number: CAMA Number: 270-021-000

270-021-000-008

Property Address: 208 FRANKLIN CROSSING RD

Mailing Address: ROMANO ROSA ROMANO ANTONIO

65 TILTING ROCK RD

WRENTHAM, MA 02093

Parcel Number:

270-021-000

CAMA Number:

270-021-000-009

Property Address: 209 FRANKLIN CROSSING RD

Mailing Address: MCCAUL JOSEPH B

209 FRANKLIN CROSSING RD - UNIT 9

FRANKLIN, MA 02038

Parcel Number: CAMA Number:

270-021-000

270-021-000-010

Property Address: 210 FRANKLIN CROSSING RD

Mailing Address: BARROWS EDWARD A JR

PO BOX 502

MEDFIELD, MA 02052

Parcel Number: CAMA Number: 270-021-000

270-021-000-011

Property Address: 211 FRANKLIN CROSSING RD

Mailing Address: PATRICK MAUREEN C

8 INDEPENDENCE WAY APT 308

FRANKLIN, MA 02038

Parcel Number: CAMA Number: 270-021-000

Property Address: 212 FRANKLIN CROSSING RD

270-021-000-012

Mailing Address: PAN CHIN YI LIANG YUN P

1 JR'S LN

FRANKLIN, MA 02038

Parcel Number:

270-021-000

CAMA Number:

270-021-000-013 Property Address: 401 FRANKLIN CROSSING RD

Mailing Address: SASA-1 GLOBAL ENDEAVORS LLC

PO BOX 71

SOUTHBOROUGH, MA 01772

Parcel Number: CAMA Number: 270-021-000

270-021-000-014

Property Address: 402 FRANKLIN CROSSING RD

Mailing Address: BEAUREGARD KENNETH P

BEAUREGARD JOANNE E 402 FRANKLIN CROSS RD

FRANKLIN, MA 02038

Parcel Number: CAMA Number: 270-021-000 270-021-000-015

Property Address: 403 FRANKLIN CROSSING RD

Mailing Address:

HANSEN HILLARY ANN 403 FRANKLIN CROSS RD

FRANKLIN, MA 02038

Parcel Number:

270-021-000

CAMA Number:

270-021-000-016

270-021-000-017

Property Address: 404 FRANKLIN CROSSING RD

Mailing Address:

RENAGHAN JOAN M

404 FRANKLIN CROSS RD FRANKLIN, MA 02038

Parcel Number: CAMA Number:

270-021-000

Mailing Address: KUMAR AVINASH 405 FRANKLIN CROSSING UNIT 4-5

FRANKLIN, MA 02038

Parcel Number:

270-021-000

Property Address: 405 FRANKLIN CROSSING RD

Mailing Address: MCNULTY MATTHEW MCNULTY MARTA

CAMA Number:

270-021-000-018

8 BRETTS FARM RD NORFOLK, MA 02056

Property Address: 406 FRANKLIN CROSSING RD

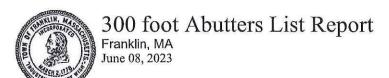
Mailing Address: MARTINI MORGAN

Parcel Number: CAMA Number: 270-021-000 270-021-000-019

Property Address: 407 FRANKLIN CROSSING RD

6 CEDAR CREEK ATTLEBORO, MA 02703





270-021-000

270-021-000-020

Property Address: 408 FRANKLIN CROSSING RD

Mailing Address: KENT KRISTY L

408 FRANKLIN CROSSING RD

FRANKLIN, MA 02038

Parcel Number: CAMA Number: 270-021-000

270-021-000-021

Property Address: 409 FRANKLIN CROSSING RD

Mailing Address: VILLIARD PAUL J

409 FRANKLIN CROSS RD

FRANKLIN, MA 02038

Parcel Number: CAMA Number: 270-021-000

Property Address: 410 FRANKLIN CROSSING RD

270-021-000-022

Mailing Address: FIELD DONNA FIELD MICHAEL B

410 FRANKLIN CROSSING ROAD

FRANKLIN, MA 02038

Parcel Number: CAMA Number: 270-021-000

270-021-000-023

Mailing Address:

SOARES STEPHEN

117 TURNPIKE ST SOUTH EASTON, MA 02375-1123

Parcel Number:

Property Address: 411 FRANKLIN CROSSING RD

Mailing Address:

MCALEAR STEPHEN H DELZOPPO

MARIE A

CAMA Number: 270-021-000-024 Property Address: 412 FRANKLIN CROSSING RD

270-021-000

412 FRANKLIN CROSS RD FRANKLIN, MA 02038

Parcel Number: CAMA Number: 270-021-000 270-021-000-025

Property Address: 601 FRANKLIN CROSSING RD

Mailing Address:

PRESKENIS DONNA M

601 FRANKLIN CROSS RD FRANKLIN, MA 02038

Parcel Number:

270-021-000 270-021-000-026

CAMA Number:

Property Address: 602 FRANKLIN CROSSING RD

Mailing Address:

SANTANIELLO KATHRYN SANTANIELLO

SHELLY

602 FRANKLIN CROSS RD FRANKLIN, MA 02038

Parcel Number:

270-021-000

CAMA Number:

270-021-000-027

Property Address: 603 FRANKLIN CROSSING RD

Mailing Address:

RAJAGOPAL RAJASEKARAN

2 DENA DRIVE

FRANKLIN, MA 02038

Parcel Number: CAMA Number: 270-021-000

270-021-000-028

Property Address: 604 FRANKLIN CROSSING RD

Mailing Address:

MACASKILL JOHN MACASKILL, LORI

MACASKILL, KEVIN 4 PARKVIEW RD

FRANKLIN, MA 02038

Parcel Number: CAMA Number: 270-021-000

270-021-000-029 Property Address: 605 FRANKLIN CROSSING RD

Mailing Address:

LAWLER KEVIN DEMELLE HOLLY

605 FRANKLIN CROSSING RD

FRANKLIN, MA 02038

Parcel Number: CAMA Number: 270-021-000

270-021-000-030

Mailing Address:

SANTOS VALTER DIAS 606 FRANKLIN CROSS RD

FRANKLIN, MA 02038

Parcel Number: CAMA Number:

270-021-000

Property Address: 607 FRANKLIN CROSSING RD

Property Address: 606 FRANKLIN CROSSING RD

270-021-000-031

Mailing Address: ROCHA JOSE MAGNO

607 FRANKLIN CROSS RD FRANKLIN, MA 02038





Franklin, MA June 08, 2023

Parcel Number: CAMA Number: 270-021-000

270-021-000-032 Property Address: 608 FRANKLIN CROSSING RD

Parcel Number:

270-021-000

CAMA Number:

270-021-000-033

Property Address: 609 FRANKLIN CROSSING RD

Parcel Number: 270-021-000

CAMA Number:

270-021-000-034

Property Address: 610 FRANKLIN CROSSING RD

Parcel Number:

270-021-000

CAMA Number: 270-021-000-035

Property Address: 611 FRANKLIN CROSSING RD

Parcel Number:

270-021-000

CAMA Number:

270-021-000-036

Property Address: 612 FRANKLIN CROSSING RD

Parcel Number: CAMA Number: 270-021-000 270-021-000-037

Property Address: 801 FRANKLIN CROSSING RD

Parcel Number: CAMA Number:

270-021-000 270-021-000-038

Property Address: 802 FRANKLIN CROSSING RD

Parcel Number: CAMA Number:

270-021-000 270-021-000-039

Property Address: 803 FRANKLIN CROSSING RD

Parcel Number:

270-021-000 270-021-000-040

CAMA Number:

Property Address: 804 FRANKLIN CROSSING RD

Parcel Number: CAMA Number: 270-021-000 270-021-000-041

Property Address: 805 FRANKLIN CROSSING RD

Parcel Number:

270-021-000

CAMA Number:

270-021-000-042

Property Address: 806 FRANKLIN CROSSING RD

Parcel Number: CAMA Number: 270-021-000 270-021-000-043

Property Address: 807 FRANKLIN CROSSING RD

Mailing Address: ZIEGLER CLAUDE R J

608 FRANKLIN CROSS RD

FRANKLIN, MA 02038

Mailing Address: POISSON CHERYL A

609 FRANKLIN CROSS RD FRANKLIN, MA 02038

Mailing Address: PELL JOHN P

610 FRANKLIN CROSS RD

FRANKLIN, MA 02038

Mailing Address: QUINN PATRICK J

611 FRANKLIN CROSSING FRANKLIN, MA 02038

Mailing Address: WRIGHT ELIZABETH & JESSICA TRS 612 FRANKLIN XING REALTY TRUST

612 FRANKLIN CROSS RD

FRANKLIN, MA 02038

Mailing Address: SHROFF TAPAN SHROFF RAJINI

801 FRANKLIN CROSS RD FRANKLIN, MA 02038

Mailing Address: VERSPRILLE ANNE

802 FRANKLIN CROSS RD FRANKLIN, MA 02038

AMR REALTY INVESTMENTS LLC Mailing Address:

10 SPEEN STREET - 1ST FLOOR

FRAMINGHAM, MA 01701

Mailing Address: BARROWS EDWARD A JR

PO BOX 502

MEDFIELD, MA 02052

VILLAFANE GUILLERMO Mailing Address:

805 FRANKLIN CROSS RD - UNIT 5 FRANKLIN, MA 02038

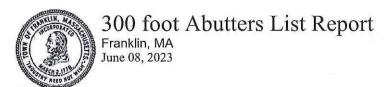
RYAN MICHAEL F Mailing Address:

806 FRANKLIN CROSSING RD

FRANKLIN, MA 02038

AVILES ALEXANDRIA A Mailing Address: 807 FRANKLIN CROSS RD





Parcel Number:

270-021-000

CAMA Number:

270-021-000-044

Property Address: 808 FRANKLIN CROSSING RD

Mailing Address: HILL MATTHEW

808 FRANKLIN CROSS RD

FRANKLIN, MA 02038

Parcel Number: CAMA Number: 270-021-000

270-021-000-045 Property Address: 809 FRANKLIN CROSSING RD Mailing Address:

MEKA UDAYALAKSHMI

809 FRANKLIN CROSSING

FRANKLIN, MA 02038

Parcel Number: CAMA Number: 270-021-000

270-021-000-046

Property Address: 810 FRANKLIN CROSSING RD

Mailing Address:

COMMANE BRENDA E

810 FRANKLIN CROSSING RD

FRANKLIN, MA 02038

Parcel Number: CAMA Number: 270-021-000

Property Address: 811 FRANKLIN CROSSING RD

270-021-000-047

Mailing Address:

QUAN LESTER

811 FRANKLIN CROSS RD

FRANKLIN, MA 02038

Parcel Number: CAMA Number:

270-021-000

270-021-000-048

Mailing Address:

ANTONOV PAVEL

812 FRANKLIN CROSSING RD

FRANKLIN, MA 02038

Parcel Number: CAMA Number: 270-021-000

Property Address: 812 FRANKLIN CROSSING RD

270-021-000-049

Property Address: 1001 FRANKLIN CROSSING RD

Mailing Address:

GOLDMAN JUDITH A

1001 FRANKLIN CROSS RD

FRANKLIN, MA 02038

Parcel Number:

270-021-000

270-021-000-050

CAMA Number: Property Address: 1002 FRANKLIN CROSSING RD Mailing Address:

SHARIFI AWESTA

1002 FRANKLIN CROSS RD

FRANKLIN, MA 02038

Parcel Number:

270-021-000

270-021-000-051

CAMA Number:

Property Address: 1003 FRANKLIN CROSSING RD

Mailing Address: KANNAR SANDRA A

1003 FRANKLIN CROSS RD

FRANKLIN, MA 02038

Parcel Number:

270-021-000

CAMA Number:

270-021-000-052

Mailing Address:

NEELY RICHARD E NEELY STEPHEN

1004 FRANKLIN CROSS RD

FRANKLIN, MA 02038

Parcel Number: **CAMA Number:** 270-021-000

Property Address: 1005 FRANKLIN CROSSING RD

Property Address: 1004 FRANKLIN CROSSING RD

270-021-000-053

Mailing Address:

MONAHAN CORINNE M TR CORINNE M

MONAHAN 2021 TRUST 35 NORTHGATE RD

WELLESLEY, MA 02481

Parcel Number:

270-021-000

Mailing Address:

PURCELL JOSEPHINE A

1006 FRANKLIN CROSS RD FRANKLIN, MA 02038

CAMA Number:

270-021-000-054

Property Address: 1006 FRANKLIN CROSSING RD

Parcel Number: CAMA Number:

270-021-000 270-021-000-055 Property Address: 1007 FRANKLIN CROSSING RD

Mailing Address: LIBSON MARY KIM

1007 FRANKLIN CROSS RD



Franklin, MA June 08, 2023

Parcel Number: CAMA Number: 270-021-000

270-021-000-056

Property Address: 1008 FRANKLIN CROSSING RD

Parcel Number: CAMA Number:

270-021-000 270-021-000-057

Property Address: 1009 FRANKLIN CROSSING RD

270-021-000

Parcel Number: 270-021-000-058 CAMA Number:

Property Address: 1010 FRANKLIN CROSSING RD

Parcel Number: 270-021-000 CAMA Number: 270-021-000-059

Property Address: 1011 FRANKLIN CROSSING RD

Parcel Number: CAMA Number: 270-021-000 270-021-000-060

Property Address: 1012 FRANKLIN CROSSING RD

Parcel Number: CAMA Number: 270-021-000 270-021-000-061

Property Address: 1201 FRANKLIN CROSSING RD

Parcel Number: CAMA Number:

270-021-000 270-021-000-062

Property Address: 1202 FRANKLIN CROSSING RD

Parcel Number: CAMA Number:

270-021-000 270-021-000-063

Property Address: 1203 FRANKLIN CROSSING RD

Parcel Number:

270-021-000 270-021-000-064

CAMA Number:

Property Address: 1204 FRANKLIN CROSSING RD

Parcel Number:

270-021-000

CAMA Number: Property Address: 1205 FRANKLIN CROSSING RD

270-021-000-065

Parcel Number:

270-021-000

CAMA Number: Property Address: 1206 FRANKLIN CROSSING RD

270-021-000-066

Parcel Number: CAMA Number:

270-021-000 270-021-000-067

6/8/2023

Property Address: 1207 FRANKLIN CROSSING RD

Mailing Address: FINCHER STEPHANIE ELLEN

1008 FRANKLIN CROSS RD

FRANKLIN, MA 02038

Mailing Address: LEE KEVIN F

1009 FRANKLIN CROSS RD UNIT 9

FRANKLIN, MA 02038

Mailing Address: LEEAR BRYAN

1010 FRANKLIN CROSS RD FRANKLIN, MA 02038

Mailing Address: LEE S D DANIEL & AGNES TRS LEE & TAM-LEE REVOCABLE TRUST

17 WALNUT ST

MILLIS, MA 02054

Mailing Address:

CARON ALEXANDRIA BAZDANES KIERSTEN E

1012 FRANKLIN CROSS RD FRANKLIN, MA 02038

Mailing Address: FEDERICO GINO & ARMANDO TRS FEDERICO REALTY TRUST

588 EAST ST WRENTHAM, MA 02093

Mailing Address: HOLT JOANNE 1202 FRANKLIN CROSSING RD

1203 FRANKLIN CROSS RD

FRANKLIN, MA 02038

Mailing Address: DOE JONATHAN W DOE CHERYL A

FRANKLIN, MA 02038

Mailing Address:

KARENSKI ALIAKSEI KARENSKI LEONID 1204 FRANKLIN CROSSING RD

FRANKLIN, MA 02038

Mailing Address: KOZAK KRISTINA

1205 FRANKLIN CROSSING RD FRANKLIN, MA 02038

Mailing Address:

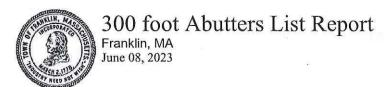
KIERCE ROBERT F & KAREN E 3 HERITAGE DR

FOXBORO, MA 02035

Mailing Address: RAVREBY SANDRA L

1207 FRANKLIN CROSS RD





270-021-000

270-021-000-068

Property Address: 1208 FRANKLIN CROSSING RD

Mailing Address: MAGUIRE KERRY

1208 FRANKLIN CROSS RD

FRANKLIN, MA 02038

Parcel Number: CAMA Number: 270-021-000

270-021-000-069

Mailing Address: FRAIN MARY P

1209 FRANKLIN CROSSING RD

FRANKLIN, MA 02038

Parcel Number: CAMA Number:

270-021-000

Property Address: 1209 FRANKLIN CROSSING RD

270-021-000-070

Property Address: 1210 FRANKLIN CROSSING RD

Mailing Address:

LEE DANIEL & AGNES TAM TRS SD

DANIEL LEE & AGNES TAM-LEE

REVOCABLE TRUST 17 WALNUT ST MILLIS, MA 02054

Parcel Number: CAMA Number: 270-021-000 270-021-000-071 Mailing Address:

URBANO MARIA A

1211 FRANKLIN CROSS RD

FRANKLIN, MA 02038

Parcel Number:

CAMA Number:

270-021-000

Property Address: 1211 FRANKLIN CROSSING RD

270-021-000-072

Mailing Address:

SIWRUK GARY A

1212 FRANKLIN CROSS RD

Property Address: 1212 FRANKLIN CROSSING RD

Parcel Number: CAMA Number:

270-021-000 270-021-000-073 Property Address: 1401 FRANKLIN CROSSING RD

Mailing Address:

DELUCA THOMAS DELUCA PAMELA A

1401 FRANKLIN CROSSING RD

FRANKLIN, MA 02038

FRANKLIN, MA 02038

Parcel Number:

270-021-000

Property Address: 1402 FRANKLIN CROSSING RD

CAMA Number:

270-021-000-074

Mailing Address:

LUNN DEBORAH A

1402 FRANKLIN CROSS RD

FRANKLIN, MA 02038

Parcel Number: CAMA Number: 270-021-000

270-021-000-075

Property Address: 1403 FRANKLIN CROSSING RD

Mailing Address:

JANUK LLC

11 FLYNN RD

FRANKLIN, MA 02038

Parcel Number: CAMA Number:

270-021-000

270-021-000-076 Property Address: 1404 FRANKLIN CROSSING RD

Mailing Address:

SKY ALAN

1404 FRANKLIN CROSSING RD

FRANKLIN, MA 02038

Parcel Number: CAMA Number:

270-021-000

Property Address: 1405 FRANKLIN CROSSING RD

Mailing Address: STEVENS JONATHAN

1405 FRANKLIN CROSS RD

FRANKLIN, MA 02038

Parcel Number:

270-021-000

Mailing Address:

SAWYER ALLAN W

FRANKLIN, MA 02038

CAMA Number:

270-021-000-078

270-021-000-077

1406 FRANKLIN CROSS RD

Property Address: 1406 FRANKLIN CROSSING RD

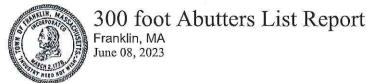
Parcel Number: CAMA Number:

270-021-000 270-021-000-079 Mailing Address:

SULLIVAN ELLEN 1407 FRANKLIN CROSS RD

Property Address: 1407 FRANKLIN CROSSING RD





270-021-000

270-021-000-080

Property Address: 1408 FRANKLIN CROSSING RD

Parcel Number: CAMA Number: 270-021-000 270-021-000-081

Parcel Number:

Property Address: 1409 FRANKLIN CROSSING RD

270-021-000

CAMA Number: 270-021-000-082

Property Address: 1410 FRANKLIN CROSSING RD

Parcel Number: CAMA Number: 270-021-000 270-021-000-083

Property Address: 1411 FRANKLIN CROSSING RD

Parcel Number: 270-021-000 CAMA Number: 270-021-000-084

Property Address: 1412 FRANKLIN CROSSING RD

Parcel Number: CAMA Number: 270-021-000 270-021-000-085

Property Address: 1601 FRANKLIN CROSSING RD

Parcel Number: CAMA Number:

270-021-000 270-021-000-086

Property Address: 1602 FRANKLIN CROSSING RD

Parcel Number: CAMA Number: 270-021-000 270-021-000-087

Property Address: 1603 FRANKLIN CROSSING RD

Parcel Number:

270-021-000

CAMA Number: 270-021-000-088 Property Address: 1604 FRANKLIN CROSSING RD

Parcel Number: CAMA Number: 270-021-000 270-021-000-089

Property Address: 1605 FRANKLIN CROSSING RD

Parcel Number:

270-021-000

CAMA Number: 270-021-000-090 Property Address: 1606 FRANKLIN CROSSING RD

Parcel Number: CAMA Number: 270-021-000 270-021-000-091

Property Address: 1607 FRANKLIN CROSSING RD

Mailing Address: BATTA JEFFREY J TR JEFFREY J

BATTA 2013 TRUST 1 YORK ROAD

MANSFIELD, MA 02048

Mailing Address: YUAN WENMIN KUAI RUI

1409 FRANKLIN CROSSING RD

FRANKLIN, MA 02038

Mailing Address: CHAVALAM SRINIVASARAO

1410 FRANKLIN CROSS RD

FRANKLIN, MA 02038

Mailing Address: VINLUAN ROBERTO VINLUAN AMELIA

208 WARREN ST NEEDHAM, MA 02492

Mailing Address: ROSE PATRICK M SWEENEY BRIDGET

1412 FRANKLIN CROSSING RD

FRANKLIN, MA 02038/

Mailing Address: JANUK LLC

11 FLYNN RD

FRANKLIN, MA 02038

Mailing Address: KELLY ANTHONY JOHN

1602 FRANKLIN CROSS RD

FRANKLIN, MA 02038

RICHARD HARLOW INVESTMENTS LLC Mailing Address:

> 120 ORCHARD ST MILLIS, MA 02064

Mailing Address: TOMAO JOSEPH A

1604 FRANKLIN CROSS RD FRANKLIN, MA 02038

Mailing Address: HSIEN FRANK

101 LEGATE HILL RD

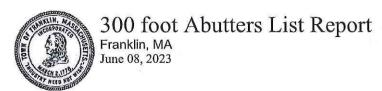
LEOMINSTER, MA 01453

Mailing Address: FINLEY JAMES E

1606 FRANKLIN CROSS RD FRANKLIN, MA 02038

Mailing Address: CURRAN EILEEN M

1607 FRANKLIN CROSS RD



270-021-000

270-021-000-092

Property Address: 1608 FRANKLIN CROSSING RD

Mailing Address: BATTA JEFFREY J TR JEFFREY J

BATTA 2013 TRUST

1 YORK RD

MANSFIELD, MA 02048

Parcel Number: CAMA Number: 270-021-000

270-021-000-093

Property Address: 1609 FRANKLIN CROSSING RD

Mailing Address:

GATTO KIMBERLY ANN

1609 FRANKLIN CROSSING RD

FRANKLIN, MA 02038

Parcel Number: CAMA Number:

270-021-000

270-021-000-094

Property Address: 1610 FRANKLIN CROSSING RD

Mailing Address:

GORAYEB NICHOLAS B

1610 FRANKLIN CROSS RD

FRANKLIN, MA 02038

Parcel Number:

Parcel Number:

CAMA Number:

270-021-000

Mailing Address:

ROSEN PATRICIA A

1611 FRANKLIN CROSS RD FRANKLIN, MA 02038

CAMA Number:

270-021-000-095

Property Address: 1611 FRANKLIN CROSSING RD

VOULGARIS JOSEPH P VOULGARIS

Mailing Address: SARA C

1612 FRANKLIN CROSS RD FRANKLIN, MA 02038

Parcel Number:

Property Address: 1612 FRANKLIN CROSSING RD

270-021-000

270-021-000

CAMA Number: 270-021-000-097 Property Address: 2601 FRANKLIN CROSSING RD

270-021-000-096

Mailing Address:

COELHO RONAN R COELHO MARLENE

MARCIONILA D

2601 FRANKLIN CROSSING RD

FRANKLIN, MA 02038

Parcel Number: CAMA Number: 270-021-000

270-021-000-098 Property Address: 2602 FRANKLIN CROSSING RD Mailing Address:

MENESES JOSE A

2602 FRANKLIN CROSSING RD

FRANKLIN, MA 02038

Parcel Number:

270-021-000

CAMA Number:

270-021-000-099

Property Address: 2603 FRANKLIN CROSSING RD

Mailing Address: GREGORIO ALEXANDRE

2603 FRANKLIN CROSSING RD

FRANKLIN, MA 02038

Parcel Number: CAMA Number: 270-021-000

Property Address: 2604 FRANKLIN CROSSING RD

270-021-000-100

Mailing Address:

BOVARNICK DAVID

56 KEARNEY RD NEEDHAM, MA 02494

Parcel Number: CAMA Number:

270-021-000 270-021-000-101

Property Address: 2605 FRANKLIN CROSSING RD

Mailing Address:

SLOTNICK, BRUCE E TR CASSIDY, TAMMY J TR SLOTNICK FAMILY

IRREVOC TRUST

2605 FRANKLIN CROSSING RD

FRANKLIN, MA 02038

Parcel Number: CAMA Number: 270-021-000

Property Address: 2606 FRANKLIN CROSSING RD

270-021-000-102

Mailing Address:

FEDERICO GINO & ARMANDO TRS

FEDERICO REALTY TRUST

588 EAST ST

WRENTHAM, MA 02093

Parcel Number:

270-021-000

Mailing Address:

NG SHERRI

CAMA Number:

2607 FRANKLIN CROSSING RD

270-021-000-103

FRANKLIN, MA 02038

Property Address: 2607 FRANKLIN CROSSING RD



Franklin, MA June 08, 2023

Parcel Number: CAMA Number: 270-021-000

270-021-000-104

Property Address: 2608 FRANKLIN CROSSING RD

Mailing Address: BERARD JILLIAN ANNE

2608 FRANKLIN CROSSING RD

FRANKLIN, MA 02038

Parcel Number:

270-021-000

CAMA Number:

270-021-000-105

Property Address: 2609 FRANKLIN CROSSING RD

Mailing Address: MCLELLAN JOHN

2609 FRANKLIN CROSS RD

FRANKLIN, MA 02038

Parcel Number: CAMA Number: 270-021-000

270-021-000-106 Property Address: 2610 FRANKLIN CROSSING RD

Mailing Address: MOHAMMAD DIALA MOUSA AWS

2610 FRANKLIN CROSSING RD

FRANKLIN, MA 02038

Parcel Number: CAMA Number: 270-021-000

270-021-000-107

Property Address: 2611 FRANKLIN CROSSING RD

Mailing Address: FITZPATRICK KELLIE M

2611 FRANKLIN CROSSING RD

FRANKLIN, MA 02038

Parcel Number: CAMA Number: 270-021-000

270-021-000-108

Property Address: 2612 FRANKLIN CROSSING RD

Mailing Address: BALASUBRAMANIAN CHIRANJEEV

JANAKIRAMAN VIJAYA P **6 WILLIAMBURG WAY MEDWAY, MA 02053**

Parcel Number:

270-021-000 270-021-000-109

CAMA Number: Property Address: 2401 FRANKLIN CROSSING RD Mailing Address: WOLFE KEVIN T

2401 FRANKLIN CROSS RD

FRANKLIN, MA 02038

Parcel Number:

270-021-000

270-021-000-110

CAMA Number:

Property Address: 2402 FRANKLIN CROSSING RD

Mailing Address:

BROYLES DAVID S BROYLES SUZANNE

84 OXFORD DR

FRANKLIN, MA 02038

Parcel Number: CAMA Number: 270-021-000 270-021-000-111

Property Address: 2403 FRANKLIN CROSSING RD

Mailing Address:

SAVOIE ERNEST ONEIL ALEXANDRA

255 STEELE RD EASTHAM, MA 02642

Parcel Number:

270-021-000

CAMA Number: 270-021-000-112

Property Address: 2404 FRANKLIN CROSSING RD

Mailing Address: CURRAN KAYLA

2404 FRANKLIN CROSS RD FRANKLIN, MA 02038

Parcel Number:

270-021-000

Mailing Address: VITALE JARED DAOUST MALLORY

CAMA Number:

270-021-000-113 Property Address: 2405 FRANKLIN CROSSING RD

2405 FRANKLIN CROSSING RD

FRANKLIN, MA 02038

Parcel Number: CAMA Number: 270-021-000

Property Address: 2406 FRANKLIN CROSSING RD

270-021-000-114

Mailing Address: MURPHY EDWARD J & SHARON H TRS

ES MURPHY LIVING TRUST 2406 FRANKLIN CROSSING RD

Parcel Number:

270-021-000

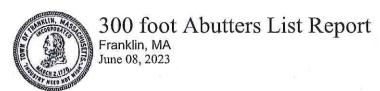
Mailing Address: SELLARS KARA L 76 STONE RIDGE RD

CAMA Number:

270-021-000-115

Property Address: 2407 FRANKLIN CROSSING RD

FRANKLIN, MA 02038



270-021-000

270-021-000-116

Property Address: 2408 FRANKLIN CROSSING RD

Mailing Address: PARARAS DIMITRI

2408 FRANKLIN CROSSING RD

FRANKLIN, MA 02038

Parcel Number: CAMA Number: 270-021-000

270-021-000-117

Property Address: 2409 FRANKLIN CROSSING RD

Mailing Address:

ROLLINS NATHAN

2409 FRANKLIN CROSSING

FRANKLIN, MA 02038

Parcel Number:

270-021-000

Mailing Address:

PRIDHAM JASON E PRIDHAM JESSICA

CAMA Number: Property Address: 2410 FRANKLIN CROSSING RD

270-021-000-118

706-C RIDGEFIELD CIR CLINTON, MA 01510

Parcel Number: CAMA Number:

270-021-000 270-021-000-119 Mailing Address:

D'VALENTINE JEREMY D'VALENTINE

ANIKA

Property Address: 2411 FRANKLIN CROSSING RD

2411 FRANKLIN CROSSING RD

FRANKLIN, MA 02038

Parcel Number: CAMA Number: 270-021-000

Mailing Address:

BOVARNICK DAVID

56 KEARNEY RD NEEDHAM, MA 02492

Property Address: 2412 FRANKLIN CROSSING RD

270-021-000-120

Mailing Address:

BAKER EILEEN

2201 FRANKLIN CROSSING RD

FRANKLIN, MA 02038

Parcel Number:

CAMA Number:

Parcel Number:

CAMA Number:

Property Address: 2201 FRANKLIN CROSSING RD

270-021-000

270-021-000 270-021-000-122

270-021-000-121

Mailing Address:

KENNEDY JENNY L

2202 FRANKLIN CROSS RD

FRANKLIN, MA 02038

Parcel Number: CAMA Number:

270-021-000

Property Address: 2202 FRANKLIN CROSSING RD

270-021-000-123 Property Address: 2203 FRANKLIN CROSSING RD Mailing Address:

HAWARD PETER F & KATHRYN A TRS

HAWARD FAMILY 2023 REALTY TR

71 PRISCILLA ST

FALMOUTH, MA 02536

Parcel Number:

270-021-000

Property Address: 2204 FRANKLIN CROSSING RD

CAMA Number:

270-021-000-124

Mailing Address:

SULLIVAN PATRICIA A 2204 FRANKLIN CROSS RD

FRANKLIN, MA 02038

Parcel Number:

270-021-000

Mailing Address:

GAZZOLA JENNIFER L

CAMA Number:

270-021-000-125

2205 FRANKLIN CROSS RD

FRANKLIN, MA 02038

Parcel Number:

270-021-000

Property Address: 2205 FRANKLIN CROSSING RD

Mailing Address:

GRADY JOHN P

CAMA Number: Property Address: 2206 FRANKLIN CROSSING RD

270-021-000-126

2206 FRANKLIN CROSS RD

270-021-000

FRANKLIN, MA 02038

Parcel Number: CAMA Number:

Mailing Address: IMBROGNA SCOTT

2207 FRANKLIN CROSS RD

270-021-000-127

Property Address: 2207 FRANKLIN CROSSING RD



Franklin, MA June 08, 2023

Parcel Number: CAMA Number: 270-021-000

270-021-000-128

Property Address: 2208 FRANKLIN CROSSING RD

Parcel Number: CAMA Number:

Parcel Number:

270-021-000 270-021-000-129

Property Address: 2209 FRANKLIN CROSSING RD

270-021-000

CAMA Number: Property Address: 2210 FRANKLIN CROSSING RD

270-021-000-130

Parcel Number: CAMA Number: 270-021-000 270-021-000-131

Parcel Number:

Property Address: 2211 FRANKLIN CROSSING RD

270-021-000

270-021-000-132

CAMA Number:

Parcel Number:

Property Address: 2212 FRANKLIN CROSSING RD

270-021-000

CAMA Number: 270-021-000-133 Property Address: 2001 FRANKLIN CROSSING RD

Parcel Number: CAMA Number:

270-021-000 270-021-000-134

Property Address: 2002 FRANKLIN CROSSING RD

Parcel Number: 270-021-000

CAMA Number:

270-021-000-135

Property Address: 2003 FRANKLIN CROSSING RD

Parcel Number: 270-021-000

CAMA Number:

270-021-000-136 Property Address: 2004 FRANKLIN CROSSING RD

Parcel Number:

270-021-000 270-021-000-137

CAMA Number:

Property Address: 2005 FRANKLIN CROSSING RD

Parcel Number: CAMA Number: 270-021-000 270-021-000-138

Property Address: 2006 FRANKLIN CROSSING RD

Parcel Number: CAMA Number: 270-021-000 270-021-000-139

Property Address: 2007 FRANKLIN CROSSING RD

Mailing Address: MYERS STACEY

2208 FRANKLIN CROSS RD

FRANKLIN, MA 02038

Mailing Address: CB FRANKLIN LLC

56 KEARNEY RD NEEDHAM, MA 02494

Mailing Address: RECHT CHARLES

2210 FRANKLIN CROSSING RD

FRANKLIN, MA 02038

Mailing Address: THOMPSON KEVIN J RENDON-

THOMPSON ESTHER

2211 FRANKLIN CROSSING RD

FRANKLIN, MA 02038

Mailing Address: NOAH MICHAEL

2212 FRANKLIN CROSSING RD

FRANKLIN, MA 02038

Mailing Address: BEERS JEANMARIE

2001 FRANKLIN CROSSING RD

FRANKLIN, MA 02038

Mailing Address: VOULGARIS JOSEPH P

11 EMILIO DR

FRANKLIN, MA 02038

Mailing Address: MORGAN JONATHAN A MORGAN

JENNIE M

2003 FRANKLIN CROSS RD FRANKLIN, MA 02038

TURIEO CHRISTOPHER E Mailing Address: 2004 FRANKLIN CROSS RD

FRANKLIN, MA 02038

Mailing Address: COMOLETTI ADAM

2005 FRANKLIN CROSSING RD

FRANKLIN, MA 02038

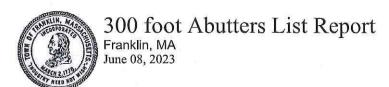
Mailing Address: CALLAHAN MICHAEL

2006 FRANKLIN CROSS RD FRANKLIN, MA 02038

Mailing Address: CURRIER REALTY LLC

91 ELM STREET FRANKLIN, MA 02038





270-021-000

270-021-000

270-021-000-140

Parcel Number:

CAMA Number:

Property Address: 2008 FRANKLIN CROSSING RD

Mailing Address:

BATTA JEFFREY J TR JEFFREY J

BATTA 2013 TRUST

56 KEARNEY RD

NEEDHAM, MA 02494

1 YORK RD

Mailing Address: CB FRANKLIN LLC

MANSFIELD, MA 02048

Parcel Number: CAMA Number: 270-021-000

Property Address: 2009 FRANKLIN CROSSING RD

270-021-000-142

270-021-000-141

Property Address: 2010 FRANKLIN CROSSING RD

Mailing Address:

HERTZBERG PAUL A HERTZBERG

PHALLA

2010 FRANKLIN CROSS RD FRANKLIN, MA 02038

Parcel Number: CAMA Number: 270-021-000

270-021-000-143

Property Address: 2011 FRANKLIN CROSSING RD

Mailing Address:

OBRIEN ANDREW

2011 FRANKLIN CROSSING

FRANKLIN, MA 02038

Parcel Number: CAMA Number: 270-021-000

270-021-000-144

Property Address: 2012 FRANKLIN CROSSING RD

Mailing Address:

MAKACI AMINE

2012 FRANKLIN COSSING RD

FRANKLIN, MA 02038

Parcel Number: CAMA Number:

270-021-000

270-021-000-145

Property Address: 1801 FRANKLIN CROSSING RD

Mailing Address:

CB FRANKLIN LLC 56 KEARNEY RD

NEEDHAM, MA 02494

Parcel Number:

270-021-000

CAMA Number:

270-021-000-146

Property Address: 1802 FRANKLIN CROSSING RD

Mailing Address:

PRATT CATHERINE

1802 FRANKLIN CROSS RD

FRANKLIN, MA 02038

Parcel Number:

270-021-000

CAMA Number: 270-021-000-147

Property Address: 1803 FRANKLIN CROSSING RD

Mailing Address: CACICI KATHLEEN

1803 FRANKLIN CROSSING RD

FRANKLIN, MA 02038

Parcel Number:

270-021-000

CAMA Number:

270-021-000-148

Property Address: 1804 FRANKLIN CROSSING RD

Mailing Address:

CB FRANKLIN LLC 56 KEARNEY RD

NEEDHAM, MA 02494

Parcel Number: CAMA Number:

270-021-000 270-021-000-149

Property Address: 1805 FRANKLIN CROSSING RD

Mailing Address:

GILIBERTO SHARON A

1805 FRANKLIN CROSS RD

FRANKLIN, MA 02038

Parcel Number:

270-021-000

CAREY COLEEN M

CAMA Number: Property Address: 1806 FRANKLIN CROSSING RD

270-021-000-150

Mailing Address:

1806 FRANKLIN CROSSING ROAD

FRANKLIN, MA 02038

Parcel Number:

270-021-000

Mailing Address: CHEN DE XIANG

CAMA Number:

270-021-000-151

Property Address: 1807 FRANKLIN CROSSING RD

6 HAVEN WAY

HOPEDALE, MA 01747





Franklin, MA June 08, 2023

Parcel Number: CAMA Number: 270-021-000

270-021-000-152

Property Address:

1808 FRANKLIN CROSSING RD

Mailing Address:

UDDIN MD SALAH MAHMOOD SHAJEDA

1808 FRANKLIN CROSSING RD

FRANKLIN, MA 02038

Parcel Number: CAMA Number: 270-021-000

270-021-000-153

Property Address: 1809 FRANKLIN CROSSING RD

Mailing Address:

MALDONADO JEANETH 1809 FRANKLIN CROSS RD

FRANKLIN, MA 02038

Parcel Number: CAMA Number: 270-021-000

270-021-000-154

Property Address: 1810 FRANKLIN CROSSING RD

Mailing Address:

MULLINS PHILIP RYAN

1810 FRANKLIN CROSSING RD

FRANKLIN, MA 02038

Parcel Number: CAMA Number:

270-021-000

270-021-000-155

Property Address: 1811 FRANKLIN CROSSING RD

Mailing Address: FEDERICO GINO & ARMANDO TRS THE

FEDERICO REALTY TRUST

588 EAST ST

WRENTHAM, MA 02093

Parcel Number: CAMA Number: 270-021-000 270-021-000-156

Property Address: 1812 FRANKLIN CROSSING RD

Mailing Address: NEVES JOSEPH

1812 FRANKLIN CROSSING RD

FRANKLIN, MA 02038

Parcel Number: CAMA Number:

270-022-000 270-022-000-000

Property Address: OLD WEST CENTRAL ST

Mailing Address: FRANKLIN TOWN OF

355 EAST CENTRAL STREET

FRANKLIN, MA 02038

Parcel Number: CAMA Number: 270-040-000

270-040-000-000 Property Address: 1-7 HIGHWOOD DR

Mailing Address: HIGHWOOD CONDOMINIUM PIONEER

PROPERTY MANAGEMENT ROY

BLANCHARD 146 FOREST ST FRANKLIN, MA 02038

Parcel Number: CAMA Number:

270-040-000 270-040-000-001 Property Address: 1 HIGHWOOD DR

Mailing Address: FERREIRA LISA V

1 HIGHWOOD DR FRANKLIN, MA 02038

Parcel Number: CAMA Number:

270-040-000

270-040-000-002 Property Address: 2 HIGHWOOD DR Mailing Address:

ST JOHNS EPISCOPAL CHURCH

237 PLEASANT ST FRANKLIN, MA 02038

Parcel Number: CAMA Number:

270-040-000

270-040-000-003

Mailing Address:

EGAN RICHARD L 3 HIGHWOOD DR FRANKLIN, MA 02038

Parcel Number: CAMA Number:

270-040-000 270-040-000-004

Property Address: 3 HIGHWOOD DR

Property Address: 4 HIGHWOOD DR

Property Address: 5 HIGHWOOD DR

Mailing Address:

CUSSON ERIC

4 HIGHWOOD DR FRANKLIN, MA 02038

270-040-000

Mailing Address: FORNACIARI SHERRY LEE

5 HIGHWOOD DRIVE FRANKLIN, MA 02038

Parcel Number: CAMA Number:

6/8/2023

270-040-000-005





Parcel Number:

270-040-000

CAMA Number: Property Address:

270-040-000-006 6 HIGHWOOD DR

Parcel Number:

270-040-000 270-040-000-007

CAMA Number: Property Address:

7 HIGHWOOD DR

Parcel Number: **CAMA Number:**

270-040-000 270-040-000-008 Property Address: 8 HIGHWOOD DR

Parcel Number: CAMA Number:

270-040-000 270-040-000-009 Property Address: 9 HIGHWOOD DR

Parcel Number: CAMA Number:

Parcel Number:

270-040-000 270-040-000-010

Property Address: 10 HIGHWOOD DR

270-040-000

CAMA Number: Property Address: 11 HIGHWOOD DR

270-040-000-011

Parcel Number: 270-040-000 CAMA Number: 270-040-000-012

Property Address: 12 HIGHWOOD DR

270-040-000

Parcel Number: CAMA Number:

270-040-000-013 Property Address: 13 HIGHWOOD DR

Parcel Number: CAMA Number:

270-040-000 270-040-000-014 Property Address: 14 HIGHWOOD DR

Parcel Number:

270-040-000 CAMA Number: 270-040-000-015 Property Address: 15 HIGHWOOD DR

Parcel Number:

Parcel Number:

270-040-000 CAMA Number:

270-040-000-016 Property Address: 16 HIGHWOOD DR

270-040-000

CAMA Number: 270-040-000-017 Property Address: 17 HIGHWOOD DR Mailing Address: **CUSHMAN CHERYL & CHARLES TRS**

CUSHMAN REVOCABLE TRUST

PO BOX 540083 MILLIS, MA 02054

Mailing Address:

BAHETI SRIKANTH JAHURKER

PRANATHI

7 HIGHWOOD DR FRANKLIN, MA 02038

Mailing Address: CONNORS NICOLE E

8 HIGHWOOD DR FRANKLIN, MA 02038

Mailing Address: DUGGAN BRIAN PATRICK

9 HIGHWOOD DRIVE FRANKLIN, MA 02038

Mailing Address:

BENNETT STEPHEN C & DAVID M TRS SC BENNETT REALTY TRUST

10 HIGHWOOD DR FRANKLIN, MA 02038

Mailing Address:

DEBAGGIS DAVID F & SUSAN M TRS D & S DEBAGGIS REALTY TRUST

11 HIGHWOOD DR FRANKLIN, MA 02038

Mailing Address: LARNIS DEIDRA

12 HIGHWOOD DR FRANKLIN, MA 02038

Mailing Address: DEVINE THOMAS A DEVINE BARBARA H 59 SOUTH ST

FRANKLIN, MA 02038

Mailing Address:

HENDERSON YUDYD A 14 HIGHWOOD DR FRANKLIN, MA 02038

Mailing Address:

BORDEN DEREK BORDEN ANASTASIA 15 HIGHWOOD DR

FRANKLIN, MA 02038

Mailing Address:

MITCHELL JON C MITCHELL ESTER 16 HIGHWOOD DR

FRANKLIN, MA 02038

Mailing Address: PETRILLO EMILIO

17 HIGHWOOD DR FRANKLIN, MA 02038



Franklin, MA June 08, 2023

Parcel Number: CAMA Number: 270-040-000

Property Address:

270-040-000-018 18 HIGHWOOD DR

Parcel Number:

CAMA Number:

270-040-000 270-040-000-019

Property Address: 19 HIGHWOOD DR

Parcel Number:

CAMA Number:

270-040-000 270-040-000-020 Property Address: 20 HIGHWOOD DR

Parcel Number: CAMA Number:

270-040-000 270-040-000-021 Property Address: 21 HIGHWOOD DR

Parcel Number: CAMA Number:

270-040-000

270-040-000-022

Property Address: 22 HIGHWOOD DR

Parcel Number: CAMA Number:

270-040-000 270-040-000-023 Property Address: 23 HIGHWOOD DR

Parcel Number: CAMA Number:

270-041-000 270-041-000-000

Property Address: 90-97 HIGHWOOD DR

Parcel Number: 270-041-000 CAMA Number: 270-041-000-001

Property Address: 90 HIGHWOOD DR

Parcel Number: CAMA Number:

270-041-000-002 Property Address: 91 HIGHWOOD DR

270-041-000

Parcel Number: CAMA Number:

270-041-000 270-041-000-003

270-041-000

Property Address: 92 HIGHWOOD DR

Parcel Number: CAMA Number:

270-041-000-004 Property Address: 93 HIGHWOOD DR

Parcel Number: CAMA Number:

270-041-000 270-041-000-005 Property Address: 94 HIGHWOOD DR Mailing Address: PELLEGRI GEORGE E & JANE E TRS

PELLEGRI FAMILY REALTY TRUST

98 JORDAN RD FRANKLIN, MA 02038

Mailing Address:

CLEAVES DIANE J L/E CLEAVES FAMILY TRUST OF 2019 DEPTULA, ALISHA R TR

19 HIGHWOOD DR FRANKLIN, MA 02038

HICKEY EUGENE Mailing Address:

20 HIGHWOOD DR FRANKLIN, MA 02038

Mailing Address: WILSON MARGARET J 21 HIGHWOOD DR FRANKLIN, MA 02038

Mailing Address: GOGUEN JASON R

22 HIGHWOD DRIVE FRANKLIN, MA 02038

Mailing Address: DEVLIN LORI

9 CEDAR POINT DRIVE POCASSET, MA 02559

Mailing Address:

HIGHWOOD CONDOMINIUM II PIONEER PROPERTY MANAGEMENT ROY

BLANCHARD 146 FOREST ST FRANKLIN, MA 02038

PERDUE MELODY PERDUE, PATRICK L Mailing Address:

MALIK, TONYA R 90 HIGHWOOD DR FRANKLIN, MA 02038

BODAH TIMOTHY S Mailing Address:

91 HIGHWOOD DR FRANKLIN, MA 02038

Mailing Address:

KRALIAN NATHAN & MEAGAN TRS THE

KRALIAN FAMILY TRUST 2020 26 ROBIN HILL RD

DANVERS, MA 01923-1276

DONOHOE JESSE A Mailing Address:

93 HIGHWOOD DR FRANKLIN, MA 02038

Mailing Address:

WELLING STUART 94 HIGHWOOD DR FRANKLIN, MA 02038





Parcel Number:

270-041-000

CAMA Number:

270-041-000-006 Property Address: 95 HIGHWOOD DR Mailing Address:

KAUR KULJIT CANDELARIA MANPREET

3 NORWAY FARMS DRIVE NORFOLK, MA 02056

Parcel Number: CAMA Number: 270-041-000

Property Address: 96 HIGHWOOD DR

270-041-000-007

Mailing Address:

DIAZ-CARTAGENA BERNARDO FALCON

SANTIAGO CARMEN JULIA

96 HIGHWOOD DR FRANKLIN, MA 02038

Parcel Number: CAMA Number:

270-041-000 270-041-000-008 Property Address: 97 HIGHWOOD DR

Mailing Address:

BHATIA DEVYANDU & DEEPIKA TRS

BHATIA LIVING TRUST 25 MARY JANE RD FRANKLIN, MA 02038

Parcel Number: CAMA Number: 270-041-000 270-041-000-009

Property Address: 98 HIGHWOOD DR

Mailing Address:

AVELAR MARIAN C MARTINEZ NELSON

98 HIGHWOOD DR FRANKLIN, MA 02038

Parcel Number: CAMA Number:

270-041-000 270-041-000-010 Property Address: 99 HIGHWOOD DR Mailing Address:

CALLAN BARBARA J 99 HIGHWOOD DR FRANKLIN, MA 02038

Parcel Number: CAMA Number:

Property Address:

270-041-000 270-041-000-011 100 HIGHWOOD DR Mailing Address:

MATHEW A. & VIDYA M.D.SOUZA TRS

ARUN & VIDYA LIVING TR 100 HIGHWOOD DR FRANKLIN, MA 02038

Parcel Number: CAMA Number:

270-041-000 270-041-000-012 Property Address: 101 HIGHWOOD DR

Mailing Address: RICHARD HARLOW INVESTMENTS LLC

C/O RICHARD HARLOW - MANAGER

120 ORCHARD ST MILLIS, MA 02054

Parcel Number: CAMA Number:

270-041-000 270-041-000-013 Property Address: 102 HIGHWOOD DR Mailing Address:

MAHONEY DIANNE W

35 VILLAGE GREEN DENNIS, MA 02638

Parcel Number: CAMA Number:

270-041-000 270-041-000-014 Property Address: 103 HIGHWOOD DR Mailing Address:

MEADOWS JACQUELINE 103 HIGHWOOD DR FRANKLIN, MA 02038

Parcel Number: CAMA Number:

270-042-000

Property Address: 104-109 HIGHWOOD DR

270-042-000-000

Mailing Address:

HIGHWOOD CONDOMINIUM II PIONEER

PROPERTY MANAGEMENT ROY

BLANCHARD 146 FOREST ST FRANKLIN, MA 02038

Parcel Number: CAMA Number:

270-042-000 270-042-000-001 Property Address: 104 HIGHWOOD DR Mailing Address:

MCGUIRE DIANE C 104 HIGHWOOD DR FRANKLIN, MA 02038

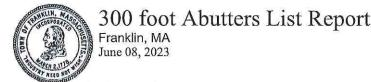
Parcel Number: CAMA Number:

270-042-000 270-042-000-002 Property Address: 105 HIGHWOOD DR Mailing Address:

HUNT MARY-ELLEN TR HUNT FAMILY REALTY TRUST

105 HIGHWOOD DR FRANKLIN, MA 02038





Parcel Number:

270-042-000

CAMA Number: Property Address: 270-042-000-003

106 HIGHWOOD DR

Mailing Address: MANUEL MAXIME

106 HIGHWOOD DR FRANKLIN, MA 02038

Parcel Number: CAMA Number: 270-042-000

Property Address: 107 HIGHWOOD DR

Property Address: 109 HIGHWOOD DR

270-042-000-004

Mailing Address: MACALUSO SANDRA

107 HIGHWOOD DR

FRANKLIN, MA 02038

Parcel Number: CAMA Number:

Property Address:

270-042-000

270-042-000-005 108 HIGHWOOD DR Mailing Address:

MCCALLISTER ALISON C

108 HIGHWOOD DR FRANKLIN, MA 02038

Parcel Number: CAMA Number: 270-042-000

270-042-000-006

Mailing Address:

ROY ADITI TR ROY FAMILY REALTY

TRUST

109 HIGHWOOD DR FRANKLIN, MA 02038

Parcel Number: **CAMA Number:**

Property Address:

270-042-000

270-042-000-007 110 HIGHWOOD DR Mailing Address:

GREENWOOD KENNETH J TR

GREENWOOD IRREVOCABLE TRUST

110 HIGHWOOD DR FRANKLIN, MA 02038

Parcel Number: CAMA Number:

270-042-000

270-042-000-008 Property Address: 111 HIGHWOOD DR

Mailing Address: FLATEAU ERICHA L

111 HIGHWOOD DR FRANKLIN, MA 02038

Parcel Number: CAMA Number: 270-042-000

270-042-000-009

Property Address: 112 HIGHWOOD DR

Mailing Address: ANNICCHIARICO PATRICIA TR 112

HIGHWOOD DR REALTY TR

112 HIGHWOOD DR FRANKLIN, MA 02038

Parcel Number: CAMA Number: 270-042-000 270-042-000-010

Property Address: 113 HIGHWOOD DR

Mailing Address: MONTVILLE TROY MACKAY-MONTVILLE

SARAH

113 HIGHWOOD DR FRANKLIN, MA 02038

Parcel Number: CAMA Number:

270-042-000

270-042-000-011 Property Address: 114 HIGHWOOD DR Mailing Address:

MCCARTHY CHRISTOPHER F

MCCARTHY JODI E 114 HIGHWOOD DR FRANKLIN, MA 02038

Parcel Number:

270-042-000

Mailing Address:

TURPIN ZACHARY D CAPEN JILLIAN

RAE

CAMA Number:

270-042-000-012 Property Address: 115 HIGHWOOD DR

270-043-000-000

115 HIGHWOOD DR FRANKLIN, MA 02038

Parcel Number: CAMA Number: 270-043-000

Property Address: 116-123 HIGHWOOD DR

Mailing Address:

HIGHWOOD CONDOMINIUM III SHERI

LEONE

138 HIGHWOOD DR FRANKLIN, MA 02038

Parcel Number:

270-043-000

Mailing Address:

SHEA MARYELLEN

CAMA Number:

270-043-000-001

116 HIGHWOOD DR

Property Address: 116 HIGHWOOD DR



Parcel	Number:
CANAA	N Is complete as we

270-043-000

CAMA Number: Property Address: 270-043-000-002 117 HIGHWOOD DR Mailing Address:

IACOBUCCI DIANE F TR HIGHWOOD

IRREVOCABLE TRUST 117 HIGHWOOD DR FRANKLIN, MA 02038

Parcel Number:

270-043-000

Mailing Address:

WYLLIE WAYNE J 118 HIGHWOOD DR

FRANKLIN, MA 02038

CAMA Number: Property Address:

Parcel Number:

270-043-000-003 118 HIGHWOOD DR

Mailing Address:

SACKETT ROBERT A SACKETT MARY

119 HIGHWOOD DR FRANKLIN, MA 02038

CAMA Number: Property Address:

270-043-000-004 119 HIGHWOOD DR

270-043-000

Mailing Address: FICCO THOMAS J FICCO SHARON E

120 HIGHWOOD DR

Parcel Number: CAMA Number:

270-043-000 270-043-000-005 Property Address: 120 HIGHWOOD DR

FRANKLIN, MA 02038

Parcel Number: CAMA Number: 270-043-000

Mailing Address:

TUFFO ANTHONY

61 RICHMOND AVE #1 WORCESTER, MA 01602

270-043-000-006 Property Address: 121 HIGHWOOD DR

WESMAN LAURIE WESMAN TODD

122 HIGHWOOD DR FRANKLIN, MA 02038

Parcel Number: CAMA Number: Property Address: 122 HIGHWOOD DR

270-043-000 270-043-000-007 Mailing Address:

Mailing Address:

SASTER CAROL M TR SASTER FAM 2017 IRREVOCABLE TR LLOYD, LISA TR

123 HIGHWOOD DR FRANKLIN, MA 02038

Parcel Number: CAMA Number:

Parcel Number:

270-043-000-008 Property Address: 123 HIGHWOOD DR

270-043-000

270-043-000

Mailing Address: PAPSIS STEPHEN G PAPSIS FRANCES

124 HIGHWOOD DR FRANKLIN, MA 02038

CAMA Number:

270-043-000-009 Property Address: 124 HIGHWOOD DR

Mailing Address:

BRADY JAMES L BRADY PATRICIA A

125 HIGHWOOD DR FRANKLIN, MA 02038

Parcel Number: CAMA Number:

270-043-000-010 Property Address: 125 HIGHWOOD DR

270-043-000

WALKER LINDA M

126 HIGHWOOD DR

Parcel Number:

CAMA Number:

270-043-000 270-043-000-011

Property Address: 126 HIGHWOOD DR

Mailing Address:

FRANKLIN, MA 02038

Parcel Number: CAMA Number: 270-043-000 270-043-000-012

Property Address: 127 HIGHWOOD DR

Property Address: 128 HIGHWOOD DR

Mailing Address:

PEARCE MATTHEW M PETERSON ERIN

127 HIGHWOOD DR FRANKLIN, MA 02038

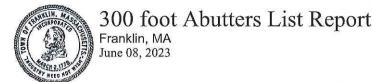
Parcel Number: CAMA Number: 270-043-000

270-043-000-013

Mailing Address:

HENRY MONA A

128 HIGHWOOD DR FRANKLIN, MA 02038



270-043-000

270-043-000-014 Property Address: 129 HIGHWOOD DR

Property Address: 130 HIGHWOOD DR

Property Address: 133 HIGHWOOD DR

Mailing Address: FLANNERY LAURA A

129 HIGHWOOD DR FRANKLIN, MA 02038

Parcel Number: CAMA Number: 270-043-000 270-043-000-015

Mailing Address: PLANTE LISA A

130 HIGHWOOD DR FRANKLIN, MA 02038

Parcel Number:

270-043-000

Mailing Address:

NORMAN TYLER

131 HIGHWOOD DR

CAMA Number:

270-043-000-016 Property Address: 131 HIGHWOOD DR

FRANKLIN, MA 02038

Parcel Number: CAMA Number:

270-043-000 270-043-000-017 Property Address: 132 HIGHWOOD DR Mailing Address:

STUMM JANET WILEY

132 HIGHWOOD DR FRANKLIN, MA 02038

Parcel Number: CAMA Number: 270-043-000 270-043-000-018

Mailing Address: RYAN JOHN T SIMONE MICHELE V

133 HIGHWOOD DR FRANKLIN, MA 02038

Parcel Number:

270-043-000

Mailing Address: KALLAPPA LOKESH 134 HIGHWOOD DR

FRANKLIN, MA 02038

CAMA Number: Parcel Number:

270-043-000-019 Property Address: 134 HIGHWOOD DR

Mailing Address:

OCONNELL ANDREW J

135 HIGHWOOD DR FRANKLIN, MA 02038

CAMA Number:

Parcel Number:

CAMA Number:

270-043-000-020 Property Address: 135 HIGHWOOD DR

KENZERSKI MARTIN KENZERSKI

270-043-000 270-043-000-021 Property Address: 136 HIGHWOOD DR

270-043-000

Mailing Address:

KATHLEEN ANN 136 HIGHWOOD DR

Parcel Number: CAMA Number:

270-043-000 270-043-000-022 Property Address: 137 HIGHWOOD DR Mailing Address:

MILOT WENDY

137 HIGHWOOD DR FRANKLIN, MA 02038

FRANKLIN, MA 02038

Parcel Number:

270-044-000

Mailing Address: HIGHWOOD CONDOMINIUM III SHERI

CAMA Number:

270-044-000-000

LEONE

Property Address: 178-183 HIGHWOOD DR

138 HIGHWOOD DR FRANKLIN, MA 02038

Parcel Number: CAMA Number:

270-044-000 270-044-000-001 Property Address: 178 HIGHWOOD DR Mailing Address:

MUDREY LAWRENCE J MUDREY

SUSAN E

178 HIGHWOOD DR FRANKLIN, MA 02038

Parcel Number: CAMA Number:

270-044-000 270-044-000-002

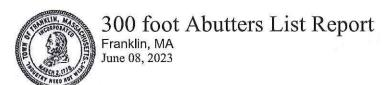
Property Address: 179 HIGHWOOD DR

Mailing Address:

LABIB NADIA K TR HIGHWOOD DR

REALTY TRUST 30 GRYZBOSKA CIR FRAMINGHAM, MA 01702





270-044-000

270-044-000-003

Property Address: 180 HIGHWOOD DR

Mailing Address: MOSCATELLI ANGELINA

> 180 HIGHWOOD DR FRANKLIN, MA 02038

Parcel Number: CAMA Number: 270-044-000

270-044-000-004 Property Address: 181 HIGHWOOD DR Mailing Address: JANUK LLC

11 FLYNN RD

FRANKLIN, MA 02038

Parcel Number:

270-044-000

CAMA Number: 270-044-000-005 Property Address: 182 HIGHWOOD DR Mailing Address:

GRIFFIN DIANE R MERCON GRIFFIN

THOMAS

182 HIGHWOOD DR FRANKLIN, MA 02038

Parcel Number: CAMA Number:

270-044-000

270-044-000-006 Property Address: 183 HIGHWOOD DR Mailing Address:

PATETE JOHN D PATETE EILEEN

33 LAKESHORE DR BELLINGHAM, MA 02019

Parcel Number: CAMA Number:

Property Address:

270-045-000

270-045-000-000 80-89 HIGHWOOD DR Mailing Address:

HIGHWOOD CONDOMINIUM II PIONEER

PROPERTY MANAGEMENT ROY

BLANCHARD 146 FOREST ST FRANKLIN, MA 02038

Parcel Number: CAMA Number: 270-045-000

270-045-000-001 Property Address: 80 HIGHWOOD DR Mailing Address:

YERGATIAN VERNON C

80 HIGHWOOD DR FRANKLIN, MA 02038

Parcel Number: CAMA Number: 270-045-000

270-045-000-002 Property Address: 81 HIGHWOOD DR Mailing Address:

LANZILLO MEGAN M LANZILLO

ANTHONY J

81 HIGHWOOD DR FRANKLIN, MA 02038

Parcel Number:

270-045-000 270-045-000-003

CAMA Number: Property Address: 82 HIGHWOOD DR

Property Address: 84 HIGHWOOD DR

Property Address: 86 HIGHWOOD DR

Mailing Address:

KANTHETI SRINIVASARAO NALLURI

UMADEVI

71 PALOMINO DR FRANKLIN, MA 02038

Parcel Number: CAMA Number:

270-045-000 270-045-000-004 Property Address: 83 HIGHWOOD DR Mailing Address:

MCSHANE JESSICA

83 HIGHWOOD DR FRANKLIN, MA 02038

Parcel Number: CAMA Number:

270-045-000

270-045-000-005

Mailing Address: ST JEAN SHAWNA A

84 HIGHWOOD DR FRANKLIN, MA 02038

Parcel Number: CAMA Number: 270-045-000

270-045-000-006 Property Address: 85 HIGHWOOD DR Mailing Address:

TARQUI MULLUNI LUZ TARQUI MULLUNI

YANITZA

85 HIGHWOOD DR FRANKLIN, MA 02038

Parcel Number: CAMA Number: 270-045-000 270-045-000-007 Mailing Address:

MACASKILL KRISTIN 86 HIGHWOOD DR





Franklin, MA June 08, 2023

Parcel Number: CAMA Number: 270-045-000

270-045-000-008

Property Address: 87 HIGHWOOD DR

Parcel Number: CAMA Number: 270-045-000

270-045-000-009 Property Address: 88 HIGHWOOD DR

Parcel Number: CAMA Number:

270-045-000

270-045-000-010 Property Address: 89 HIGHWOOD DR

Parcel Number: CAMA Number:

270-046-000 270-046-000-000

Property Address: 50-59 HIGHWOOD DR

Parcel Number: CAMA Number:

270-046-000 270-046-000-001 Property Address: 50 HIGHWOOD DR

Parcel Number:

270-046-000 270-046-000-002

CAMA Number: Property Address: 51 HIGHWOOD DR

Parcel Number:

270-046-000 CAMA Number: 270-046-000-003 Property Address: 52 HIGHWOOD DR

Parcel Number:

270-046-000 CAMA Number: Property Address:

270-046-000-004 53 HIGHWOOD DR

270-046-000

Parcel Number: CAMA Number:

270-046-000 270-046-000-005 Property Address: 54 HIGHWOOD DR

Parcel Number:

270-046-000 CAMA Number: 270-046-000-006 Property Address: 55 HIGHWOOD DR

Parcel Number:

CAMA Number: 270-046-000-007 Property Address: 56 HIGHWOOD DR

Parcel Number: 270-046-000 CAMA Number: 270-046-000-008 Property Address: 57 HIGHWOOD DR Mailing Address: RICHARD HARLOW INVESTMENTS LLC

C/O RICHARD HARLOW 120 ORCHARD ST MILLIS, MA 02054

HARVEY LISA A TR LISA A HARVEY Mailing Address:

REVOCABLE TRUST 88 HIGHWOOD DR FRANKLIN, MA 02038

Mailing Address: CHAHWAN ELIAS

89 HIGHWOOD DR FRANKLIN, MA 02038

Mailing Address:

HIGHWOOD CONDOMINIUM PIONEER PROPERTY MANAGEMENT ROY

> **BLANCHARD** 146 FOREST ST FRANKLIN, MA 02038

Mailing Address: KHOURY GEORGE EL 50 HIGHWOOD DR FRANKLIN, MA 02038

Mailing Address:

JOANNE FERULLO REALTY TRUST

51 HIGHWOOD DR FRANKLIN, MA 02038

FARRAND MARINA R Mailing Address:

369 SOUTH ST

PLAINVILLE, MA 02762

Mailing Address: BAYER RUTH A

53 HIGHWOOD DR FRANKLIN, MA 02038

KUTLINA ELENA Mailing Address:

54 HIGHWOOD DR FRANKLIN, MA 02038

ATTUBATO LAURA Mailing Address:

55 HIGHWOOD DR FRANKLIN, MA 02038

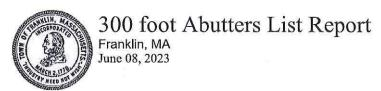
Mailing Address: MORRISSEY BRIAN E

56 HIGHWOOD DR FRANKLIN, MA 02038

Mailing Address: PINI PATRICK

57 HIGHWOOD DRIVE FRANKLIN, MA 02038





270-046-000

270-046-000-009 Property Address: 58 HIGHWOOD DR Mailing Address: CHANDLER BRIAN M CHANDLER

> KATHERINE T 58 HIGHWOOD DR FRANKLIN, MA 02038

Parcel Number: CAMA Number: 270-046-000

Mailing Address:

ANSHU KUNAL ANSHU VIKTORIA

SADLOVSKA 860 MARSHALL ST HOLLISTON, MA 01746

270-046-000-010 Property Address: 59 HIGHWOOD DR

Mailing Address:

MAZZEO PAUL C

40 HIGHWOOD DR FRANKLIN, MA 02038

Parcel Number: CAMA Number:

270-046-000 270-046-000-011 Property Address: 40 HIGHWOOD DR

Parcel Number: CAMA Number: 270-046-000 270-046-000-012

Mailing Address:

MUNRO SAMANTHA

41 HIGHWOOD DR FRANKLIN, MA 02038

Parcel Number:

Property Address: 41 HIGHWOOD DR

RAYMOND ANGELIKA U

CAMA Number:

270-046-000 270-046-000-013 Property Address: 42 HIGHWOOD DR Mailing Address:

42 HIGHWOOD DR. FRANKLIN, MA 02038

Parcel Number: CAMA Number:

270-046-000 270-046-000-014 Property Address: 43 HIGHWOOD DR Mailing Address:

MORONTA RAUL L MORONTA GISSELL

43 HIGHWOOD DR FRANKLIN, MA 02038

Parcel Number: **CAMA Number:**

270-046-000 270-046-000-015 Mailing Address:

MACKINNON KAREN M

44 HIGHWOOD DR FRANKLIN, MA 02038

Parcel Number:

270-046-000

Property Address: 44 HIGHWOOD DR

Mailing Address: OZGUR CEM

45 HIGHWOOD DR FRANKLIN, MA 02038

CAMA Number:

270-046-000-016 Property Address: 45 HIGHWOOD DR

Parcel Number: **CAMA Number:**

270-046-000 270-046-000-017 Property Address: 46 HIGHWOOD DR Mailing Address:

JANUS REAL ESTATE GROUP LLC

120 ORCHARD ST MILLIS, MA 02054

Parcel Number: **CAMA Number:**

270-046-000 270-046-000-018 Property Address: 47 HIGHWOOD DR Mailing Address:

POTTER THOMAS W

47 HIGHWOOD DR FRANKLIN, MA 02038

Parcel Number: **CAMA Number:**

270-046-000 270-046-000-019

Property Address: 48 HIGHWOOD DR

Mailing Address:

PATEL PRIYA J 48 HIGHWOOD DR

FRANKLIN, MA 02038

Parcel Number:

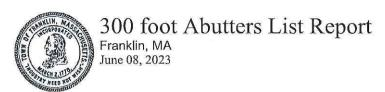
270-046-000

Mailing Address: SEKULA DONNA M

49 HIGHWOOD DR

CAMA Number: Property Address: 49 HIGHWOOD DR

270-046-000-020



270-047-000 270-047-000-000

Property Address:

24-29 HIGHWOOD DR

HIGHWOOD CONDOMINIUM PIONEER Mailing Address:

PROPERTY MANAGEMENT ROY

BLANCHARD 146 FOREST ST

FRANKLIN, MA 02038

Parcel Number: CAMA Number:

270-047-000 270-047-000-001 Property Address: 24 HIGHWOOD DR Mailing Address:

DARCY KATHERINE M

24 HIGHWOOD DR - UNIT 24

FRANKLIN, MA 02038

Parcel Number: CAMA Number: 270-047-000

270-047-000-002 Property Address: 25 HIGHWOOD DR Mailing Address:

CHIANG LEAH CHIANG SUSAN

7 DONATO DR

FRANKLIN, MA 02038

Parcel Number: CAMA Number:

270-047-000 270-047-000-003 Property Address: 26 HIGHWOOD DR

Mailing Address: GEARIN CATHERINE

26 HIGHWOOD DR FRANKLIN, MA 02038

Parcel Number: CAMA Number: 270-047-000 270-047-000-004

Property Address: 27 HIGHWOOD DR

Mailing Address:

COFFIN STEPHEN P COFFIN CHERYL S

27 HIGHWOOD DR FRANKLIN, MA 02038

Parcel Number: CAMA Number:

270-047-000 270-047-000-005 Property Address: 28 HIGHWOOD DR Mailing Address:

MISSAL MONA 28 HIGHWOOD DR FRANKLIN, MA 02038

Parcel Number: CAMA Number:

270-047-000 270-047-000-006 Property Address: 29 HIGHWOOD DR Mailing Address:

DOLAN TIMOTHY PATRICK DOLAN

LAURA ELIZABETH 29 HIGHWOOD DR FRANKLIN, MA 02038

Parcel Number: CAMA Number:

270-047-000 270-047-000-007 Property Address: 30 HIGHWOOD DR Mailing Address:

RAMALINGESH SRILAKSHMI

BISILAHALLI GANDLA UMA

MAHESHWAR 30 HIGHWOOD DR FRANKLIN, MA 02038

Parcel Number:

270-047-000 270-047-000-008

270-047-000

Mailing Address:

VLADYKA JOY

31 HIGHWOOD DR FRANKLIN, MA 02038

CAMA Number: Property Address:

31 HIGHWOOD DR

Mailing Address: MUCCIARONE JUDITH M JOLLY, LUANA

M KILEY, LISA A 51 EVERETT ST FRANKLIN, MA 02038

Parcel Number: CAMA Number:

270-047-000-009 Property Address: 32 HIGHWOOD DR

WALSH KAREN F

Parcel Number: CAMA Number:

270-047-000 270-047-000-010 Property Address: 33 HIGHWOOD DR Mailing Address:

33 HIGHWOOD DR FRANKLIN, MA 02038

Parcel Number: CAMA Number:

270-047-000 270-047-000-011 Property Address: 34 HIGHWOOD DR

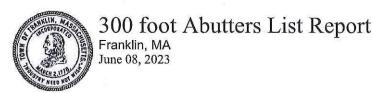
Mailing Address:

TYNAN EDWARD L/E C/O TYNAN GLEN

26 ASPEN AVE

GRAFTON, MA 01560





Parcel Number:

270-047-000

CAMA Number:

270-047-000-012 Property Address: 35 HIGHWOOD DR

36 HIGHWOOD DR

Mailing Address:

CURRY CHAD P

35 HIGHWOOD DR FRANKLIN, MA 02038

Parcel Number: CAMA Number:

Property Address:

270-047-000 270-047-000-013

Mailing Address:

ABRAMSON DMITRY J 36 HIGHWOOD DR

FRANKLIN, MA 02038

Parcel Number: **CAMA Number:** 270-047-000

270-047-000-014 Property Address: 37 HIGHWOOD DR Mailing Address:

NECCHI CHRISTOPHER A

37 HIGHWOOD DR FRANKLIN, MA 02038

Parcel Number: **CAMA Number:** 270-047-000

Mailing Address: RICHARD HARLOW INVESTMENTS LLC

120 ORCHARD ST

Property Address:

270-047-000-015 38 HIGHWOOD DR

MILLIS, MA 02064

Parcel Number: CAMA Number: 270-047-000

270-047-000-016 Property Address: 39 HIGHWOOD DR Mailing Address:

GENTILI KRISTIN M 39 HIGHWOOD DR

FRANKLIN, MA 02038

Parcel Number: CAMA Number:

271-031-000

271-031-000-000 Property Address: 648-A-D OLD WEST CENTRAL ST

Mailing Address:

FRANKLIN GOLDFIELD PROPERTIES

C/O KEY POINT PARTNERS

ONE VAN DER GRAAFF DRIVE - STE 402

Parcel Number: CAMA Number: 271-046-000

Property Address: 657 OLD WEST CENTRAL ST

271-046-000-000

Mailing Address:

BURLINGTON, MA 01803 LIEBERMAN NICOLE C

657 OLD WEST CENTRAL STREET

FRANKLIN, MA 02038

Parcel Number:

271-047-000

271-047-000-000

CAMA Number: Property Address: 2 ROLLING RIDGE RD Mailing Address:

GRUPPOSO KATHIE A

2 ROLLING RIDGE RD FRANKLIN, MA 02038

Parcel Number: CAMA Number: 271-048-000

Property Address: 4 ROLLING RIDGE RD

271-048-000-000

Mailing Address:

SAVARIA MICHAEL SAVARIA DAWN

4 ROLLING RIDGE RD

FRANKLIN, MA 02038

Parcel Number: CAMA Number: 271-049-000

Mailing Address: BERGAN JAMES E BERGAN SKYE

6 ROLLING RIDGE RD FRANKLIN, MA 02038

Property Address: 6 ROLLING RIDGE RD

271-049-000-000

HARROP CODY J HORSMAN NICOLE 7 ROLLING RIDGE RD

CAMA Number: Property Address: 7 ROLLING RIDGE RD

Parcel Number:

271-052-000

271-052-000-000

Mailing Address:

FRANKLIN, MA 02038

Parcel Number:

271-053-000

Mailing Address:

ALIM JOSEPH A RIVARD JACQUELYN M

CAMA Number: 271-053-000-000 Property Address: 5 ROLLING RIDGE RD 5 ROLLING RIDGE RD FRANKLIN, MA 02038





Franklin, MA June 08, 2023

Parcel Number:

271-054-000

CAMA Number: Property Address:

271-054-000-000 3 ROLLING RIDGE RD

Parcel Number:

271-055-000

CAMA Number:

271-055-000-000 Property Address: 1 ROLLING RIDGE RD

Parcel Number: CAMA Number: 271-056-000 271-056-000-000

Property Address: 1-A ROLLING RIDGE RD

Parcel Number: CAMA Number: 271-057-000 271-057-000-000

Property Address: 649 OLD WEST CENTRAL ST

Parcel Number:

271-058-000 271-058-000-000

CAMA Number:

Property Address: 647 OLD WEST CENTRAL ST

Parcel Number: CAMA Number: 271-059-000 271-059-000-000

Property Address: 623 OLD WEST CENTRAL ST

Mailing Address: GOIN COLIN C

3 ROLLING RIDGE RD FRANKLIN, MA 02038

Mailing Address: HOLLOWAY DAVID E HOLLOWAY

EDWIDGE

1 ROLLING RIDGE RD FRANKLIN, MA 02038

Mailing Address:

WU CINDY YEH HUA 1A ROLLING RIDGE RD FRANKLIN, MA 02038

Mailing Address:

CHOUINARD WILLIAM J PICCIOLI

JENNIFER V

649 OLD WEST CENTRAL ST

FRANKLIN, MA 02038

Mailing Address:

SCHLIEFKE JAMES A SCHLIEFKE

KIMBERLY A

647 OLD WEST CENTRAL ST

FRANKLIN, MA 02038

Mailing Address: BARBERO ROBIN

623 OLD WEST CENTRAL ST

Evni MM Voyle, 6-8-2023

APPENDIX 2:
TOWN FORM
WPA FORM 4A
ABBREVIATED NOTICE OF RESOURCE AREA DELINEATION (ANRAD)
WETLAND DELINEATION REPORT



Important: When filling out forms on the computer, use only the tab key to move your cursor - do not use the return

key.

Note: Before completing this form consult your

local Conservation Commission regarding any municipal bylaw or ordinance.

Massachusetts Department of Environmental ProtectionBureau of Resource Protection - Wetlands

WPA Form 4A – Abbreviated Notice of Resource Area Delineation

Massachusetts Wetlands Protection Act M.G.L. c. 131, §40

Provided by MassDEP:				
MassDEF	P File Number			
Documer	nt Transaction Number			
Franklir	n, MA			

City/Town

A. General Information

1.	Project Location (Note: electronic filers will cl	lick on button for GIS locator):		
	147 Pond St	Franklin	02038	
	a. Street Address	b. City/Town	c. Zip Code	
		42.10° N	71.42° W	
	Latitude and Longitude:	d. Latitude	e. Longitude	
	259	004-000-000	G	
	f. Assessors Map/Plat Number	g. Parcel /Lot Number		
2.	Applicant:			
	Karen	Maguire		
	a. First Name	b. Last Name		
	School Superintendent, Tri-County Regional		nool	
	c. Organization	Vocational recrimeal riight oci	1001	
	147 Pond St			
	d. Mailing Address			
	Franklin	MA	02038	
	e. City/Town	f. State	g. Zip Code	
	508-528-5400 x101 508-528-6074	maguire@tri-county.us	g. <u>Lip 3000</u>	
	h. Phone Number i. Fax Number	j. Email Address		
3.	Property owner (if different from applicant): Same as above	Check if more than one owner (attach additional sheet with names and contact information)		
	a. First Name	b. Last Name		
	c. Organization			
	d. Mailing Address			
	e. City/Town	f. State	g. Zip Code	
	h. Phone Number i. Fax Number	j. Email Address		
4.	Representative (if any):			
	Stephen	Powers		
	a. Contact Person First Name	b. Contact Person Last Name		
	Samiotes Consultants, Inc.			
	c. Organization			
	20 A Street			
	d. Mailing Address			
	Framingham	MA	01701	
	e. City/Town	f. State	g. Zip Code	
	508-877-6688	SPowers@samiotes.com		
	h. Phone Number i. Fax Number	j. Email Address		
5	Total WPA Fee Paid (from attached ANRAD)	·	n).	

calculated for online users.

EXEMPT

a. Total Fee Paid

Fees will be

EXEMPT

b. State Fee Paid

EXEMPT

c. City/Town Fee Paid



B.

Massachusetts Department of Environmental Protection Bureau of Resource Protection - Wetlands

WPA Form 4A – Abbreviated Notice of Resource Area Delineation

Massachusetts Wetlands Protection Act M.G.L. c. 131, §40

MassDEP File Number

Document Transaction Number

d. Linear Feet Delineated

Franklin, MA City/Town

Ar	rea(s) De	elineated			
1.	Bordering Vegetated Wetland (BVW)		2,609 Linear Feet of Boundary Delineated		
2.	Check all methods used to delineate the Bordering Vegetated Wetland (BVW) boundary:			VW) boundary:	
	a. 🛛 Ma	ssDEP BVW Field Data Form (attach	ned)		
	b. 🛛 Oth	ner Methods for Determining the BVV	V boundary (attach docum	entation):	
	1. 🖂	50% or more wetland indicator plan	ts		
	2. 🔀	Saturated/inundated conditions exis	t		
	3.	Groundwater indicators			
	4. 🖂	Direct observation			
	5. 🖂	Hydric soil indicators			
	6.	Credible evidence of conditions price	or to disturbance		
3.	Indicate an	y other resource area boundaries tha	at are delineated:		
	Isolated Vegetated Wetland (IVW) 775				
a. R	a. Resource Area b. Linear Feet Delineated				

C. Additional Information

c. Resource Area

Applicants must include the following plans with this Abbreviated Notice of Resource Area Delineation. See instructions for details. **Online Users:** Attach the Document Transaction Number (provided on your receipt page) for any of the following information you submit to the Department.

- 1. ANRAD (Delineation Plans only)
- 2. Subject to the conservation Commission and the Department to locate the site. (Electronic filers may omit this item.)
- 3. Plans identifying the boundaries of the Bordering Vegetated Wetlands (BVW) (and/or other resource areas, if applicable).
- 4. List the titles and final revision dates for all plans and other materials submitted with this Abbreviated Notice of Resource Area Delineation.

wpaform4a.doc • rev. 12/11 Page 2 of 4



Massachusetts Department of Environmental Protection Bureau of Resource Protection - Wetlands

WPA Form 4A – Abbreviated Notice of Resource Area Delineation

Massachusetts Wetlands Protection Act M.G.L. c. 131, §40

Provi	ded by MassDEP:
Ī	MassDEP File Number
_	
I	Document Transaction Number
	Franklin, MA
_	City/Town

D. Fees

The fees for work proposed under each Abbreviated Notice of Resource Area Delineation must be calculated and submitted to the Conservation Commission and the Department (see Instructions and Wetland Fee Transmittal Form).

1. The Exempt: No filing fee shall be assessed for projects of any city, town, county, or district of the Commonwealth, federally recognized Indian tribe housing authority, municipal housing authority, or the Massachusetts Bay Transportation Authority.

Applicants must submit the following information (in addition to the attached Wetland Fee Transmittal Form) to confirm fee payment:

N/A	
2. Municipal Check Number	3. Check date
4. State Check Number	5. Check date
6. Payor name on check: First Name	7. Payor name on check: Last Name

wpaform4a.doc • rev. 12/11 Page 3 of 4



Massachusetts Department of Environmental Protection Bureau of Resource Protection - Wetlands

WPA Form 4A – Abbreviated Notice of Resource Area Delineation

Massachusetts Wetlands Protection Act M.G.L. c. 131, §40

Pr	ovided by MassDEP:
	MassDEP File Number
	Document Transaction Number
	Franklin, MA

City/Town

E. Signatures

I certify under the penalties of perjury that the foregoing Abbreviated Notice of Resource Area Delineation and accompanying plans, documents, and supporting data are true and complete to the best of my knowledge. I understand that the Conservation Commission will place notification of this Notice in a local newspaper at the expense of the applicant in accordance with the wetlands regulations, 310 CMR 10.05(5)(a).

I further certify under penalties of perjury that all abutters were notified of this application, pursuant to the requirements of M.G.L. c. 131, § 40. Notice must be made in writing by hand delivery or certified mail (return receipt requested) to all abutters within 100 feet of the property line of the project location.

I hereby grant permission, to the Agent or member of the Conservation Commission and the Department of Environmental Protection, to enter and inspect the area subject to this Notice at reasonable hours to evaluate the wetland resource boundaries subject to this Notice, and to require the submittal of any data deemed necessary by the Conservation Commission or Department for that evaluation.

I acknowledge that failure to comply with these certification requirements is grounds for the Conservation Commission or the Department to take enforcement action.

Haren M. Maguer	6/5/23
1. Signature of Appilcant	2. Dale
3. Signature of Property Owner (if different)	4. Date
5. Signature of Representative (if any)	8/30/23 6. Date

For Conservation Commission:

Two copies of the completed Abbreviated Notice of Resource Area Delineation (Form 4A), including supporting plans and documents; two copies of the ANRAD Wetland Fee Transmittal Form; and the city/town fee payment must be sent to the Conservation Commission by certified mail or hand delivery.

For MassDEP:

One copy of the completed Abbreviated Notice of Resource Area Delineation (Form 4A), including supporting plans and documents; one copy of the ANRAD Wetland Fee Transmittal Form; and a copy of the state fee payment must be sent to the MassDEP Regional Office (see Instructions) by certified mail or hand delivery. (E-filers may submit these electronically.)

The original and copies must be sent simultaneously. Failure by the applicant to send copies in a timely manner may result in dismissal of the Notice of Intent.

Important: When filling out forms on the computer, use only the tab key to move your cursor do not use the



return key.



□ Online users: check box if fee exempt.

Massachusetts Department of Environmental ProtectionBureau of Resource Protection - Wetlands

ANRAD Wetland Fee Transmittal Form

Massachusetts Wetlands Protection Act M.G.L. c. 131, §40

Α.	App	licant Inform	nation				
1.	Location	on of Project:					
	147 Pc	and St		Franklin			
		t Address		b. City/Town			
		XEMPT		N/A			
	c. Fee a			d. Check number			
	Applic	ant:				egional Vocational	
	Karen			School Superintendent)	Technical Hi	gh School	
	a. First l		b. Last Name)	c. Company		
		re@tri-county.us					
	d. Mailir	ng Address					
	Frankl			MA		02038	
	e. City/1	own		f. St	ate	g. Zip Code	
	508-52	28-5400 x101					
	h. Phon	e Number					
3.	Prope	rty Owner (if differ	ent):				
	Same	as above					
	a. First l	Name	b. Last Name)	c. Company		
	d. Mailir	ng Address					
	e. City/T	ōwn		f. St	ate	g. Zip Code	
	h. Phon	e Number					
D	Fees						
О.	геез						
app Are	olicable a Delin ivity.	project type). The eations, is \$200 a	maximum fee for each	e Area Delineation incluch ANRAD, regardless with a single-family hous	of the number	of Resource	
	1	single family house project	a. feet of BVW	x \$2.00 =	b. Fee for I	3VW	
	2. 🗌	all other	a. loct of DVVV	χ ψ2.00 =	D. 1 CC 101 1	5 V V V	
	2	projects	a. feet of BVW	x \$2.00 =	b. Fee for I	3VW	
		projects	a. 1001 01 D 1 11	χ ψ2.00 =	2.1001011		
	Other	Other Resource Area (e.g., bank, riverfront area, etc.):					
	3. 🗌	cinalo family					
	э. 🗀	single family house project	a. linear feet	x \$2.00 =	b. Fee		
	4. 🗆	all other	a. iiridai idat	λ ψ2.00 =	D. 1 CC		
	4. 🔝	projects	a. linear feet	x \$2.00 =	b. Fee		
			Total Foo	e for all Resource Areas			
			i Otal i ee	TOT All INESOUTED ATEAS	· Fee		
				State share of filing fee	5. 1/2 of to	tal fee less \$12.50	
			City/	Town share of filing fee	e: 6. 1/2 of to	tal fee plus \$12.50	



Massachusetts Department of Environmental Protection

Bureau of Resource Protection - Wetlands

ANRAD Wetland Fee Transmittal Form

Massachusetts Wetlands Protection Act M.G.L. c. 131, §40

C. Submittal Requirements

a.) Send a copy of this form, with a check or money order for the state share of the fee, payable to the Commonwealth of Massachusetts, to:

Department of Environmental Protection Box 4062 Boston, MA 02211

- b.) **To the Conservation Commission:** Send the Abbreviated Notice of Resource Area Delineation; a **copy** of this form; and the city/town fee payment.
- c.) **To DEP Regional Office**: Send one copy of the Abbreviated Notice of Resource Area Delineation (and any additional documentation required as part of a Simplified Review Buffer Zone Project); a **copy** of this form; and a **copy** of the state fee payment. (E-filers of Notices of Intent may submit these electronically.)

ECR

Environmental Consulting & Restoration, LLC



WETLAND DELINEATION REPORT

TO: Samiotes

FROM: Brad Holmes @ ECR, LLC

DATE: April 7, 2023

RE: Tri County Regional Vocational Technical High School, Franklin

Per your request, Environmental Consulting & Restoration, LLC (ECR) performed a wetland delineation on March 23, 2023 at the Tri County Regional Vocational Technical High School in Franklin (the site). The purpose of the delineation was to identify the landward limits of the wetland resource areas on and near the site. The site consists of a high school with typical appurtenances including pave roadways, parking, athletic fields, recreational areas as well as a solar field. The weather on March 23rd was sunny, clear and cold (approximately 45 degrees) with light wind and dry site conditions. The weather was suitable for a wetland delineation, there was no snow cover or frozen ground conditions.

Wetland Delineation

ECR located the landward limits of several Bordering (BVW) and Isolated Vegetated Wetlands (IVW) located through the site. The wetland is part of a larger wetland system located off site to the north and east. The wetlands are part of multiple systems located within various portions of the site. Some of the wetlands are isolated lowlands while others area associated with intermittent flow and stormwater collection. Wetland flags (pink & black striped ribbon) were placed at the landward limits of the wetlands as follows:

BVW A1 to A30 BVW B1 to B40 IVW C1 to C12 BVW D1 to D17 BVW F1 to F25 IVW G1 to G13

The "A" through "D" wetlands are located to the southwest of the school and the "G" and "F" wetlands are located within the northwestern portion of the site. Please note, ECR observed several non-jurisdictional ditches located along the solar array and the roadways through the site. These ditches appear to manage stormwater throughout the site, but are not associated with any jurisdictional wetlands.

Wetland Delineation Methodology

The BVWs and IVWs were delineated following the methodology established by the Massachusetts Department of Environmental Protection (DEP) regulations found at 310 CMR 10.55 pertaining to the delineation of Bordering Vegetated Wetlands. The delineation was performed by analyzing vegetation, hydrology within 12 inches of the surface, and soil conditions within 20 inches of the surface. The vegetated wetlands contain hydric soils, saturated soils, and dominant wetland indicator plants. One transect with two examination plots (yellow numbered plastic ribbons) was conducted in order to verify the accuracy of this wetland delineation (please refer to the DEP BVW Field Data Sheets attached).

ECR

Environmental Consulting & Restoration, LLC



As a result of ECR's field work and review of available environmental databases, ECR is able to confirm that the site contains the following wetland resource areas and areas of Conservation Commission jurisdiction:

- Bordering Vegetated Wetlands
- Isolated Vegetated Wetlands
- 100-foot buffer zone to BVW & IVW

Also, a review of the MassMapper database reveals the following:

- The site <u>is not located</u> within Estimated/Priority Habitat for Rare Species according to the Massachusetts Natural Heritage & Endangered Species Program (MaNHESP).
- The site does not contain Certified Vernal Pools according to the MaNHESP.
- The site does not contain U.S.G.S. mapped stream/river.
- The site is not located within an Area of Critical Environmental Concern.

Attachments

- 1. USGS Locus Map
- 2. FEMA F.I.R.M.
- 3. NHESP Map
- 4. DEP BVW Field Data Forms

Upon review of this wetland delineation report, please contact me at (617) 529 – 3792 or Brad@ecrwetlands.com with any questions or requests for additional information.

Sincerely yours,

Environmental Consulting & Restoration, LLC



Brad Holmes, PWS, MCA Manager

ECR





WETLAND DELINEATION REPORT UPDATE

TO: Samiotes Consulting, Inc. **FROM:** Brad Holmes @ ECR, LLC

DATE: March 4, 2024

RE: Tri County Regional Vocational Technical High School, Franklin

Please include this Wetland Delineation Report Update to Environmental Consulting & Restoration, LLC's (ECR) April 7, 2023 Wetland Delineation Report for delineation activities at the Tri County Regional Vocational Technical High School in Franklin (the site). ECR performed additional wetland delineation activities on and near the solar field portion of the site on February 1, 2024. ECR delineated the limits of stormwater basins in the northwest and southwest portions of the solar field, which is located to the east of the school building and parking lot. ECR delineated these basins as Isolated Vegetated Wetlands that may be jurisdictional under the Town of Franklin Wetland Bylaw. The ditches under the solar panels were not delineated during the February 1st review but have been located by the survey crew and are also potential Isolated Vegetated Wetlands that may be jurisdictional to the Town of Franklin Wetland Bylaw. These areas are not wetland resource areas as defined in the Massachusetts Wetlands Protection Act or its associated Regulations found at 310 CMR 10.00.

During the February 1st review, ECR placed flags to mark the limit of these stormwater basins as follows:

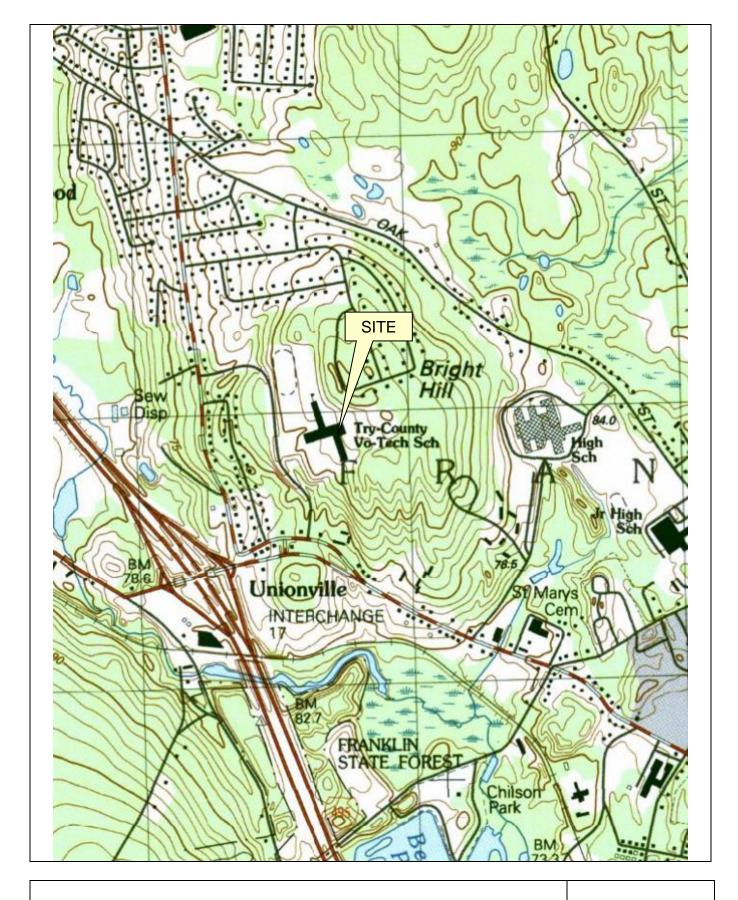
- Southwest Stormwater Basin ECR flags Swale #1 to #6, connect #6 to Basin
 #1. Basin #1 runs to Basin #9. Connect Basin #9 to Swale #106 end at Swale #100.
- Northwest Stormwater Basin ECR flags #200 to #219.

Upon review of this wetland delineation report update, please contact me at (617) 529 – 3792 or Brad@ecrwetlands.com with any questions or requests for additional information.

Sincerely yours, Environmental Consulting & Restoration, LLC



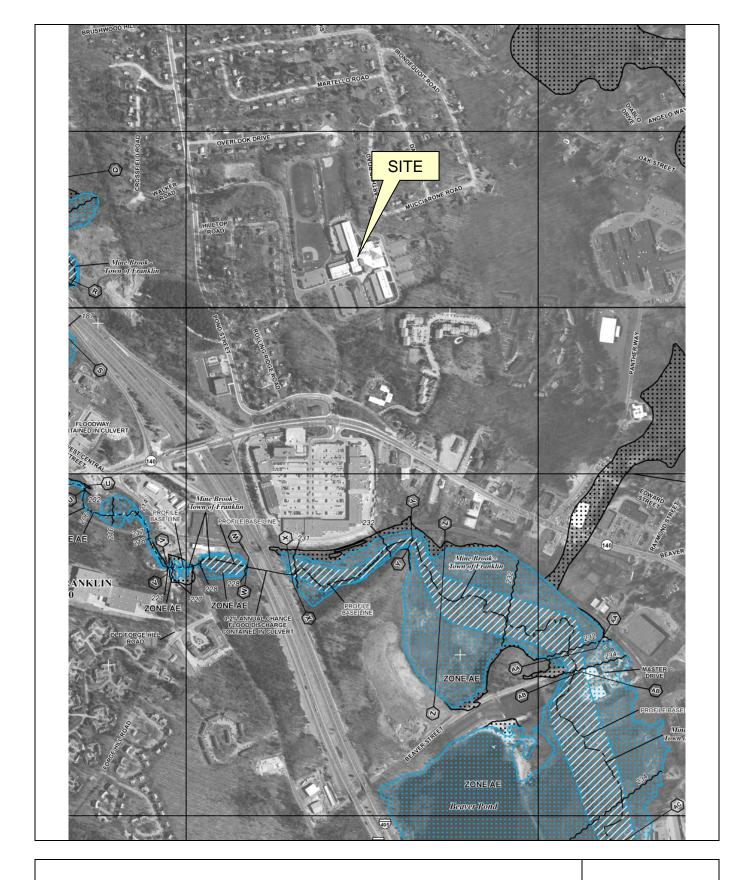
Brad Holmes, PWS, MCA Manager



USGS SITE LOCUS MAP
Tri County Regional Vocational Technical High School
Franklin, Massachusetts

Source: MassMapper - USGS Topographic Quadrangle Images

N A

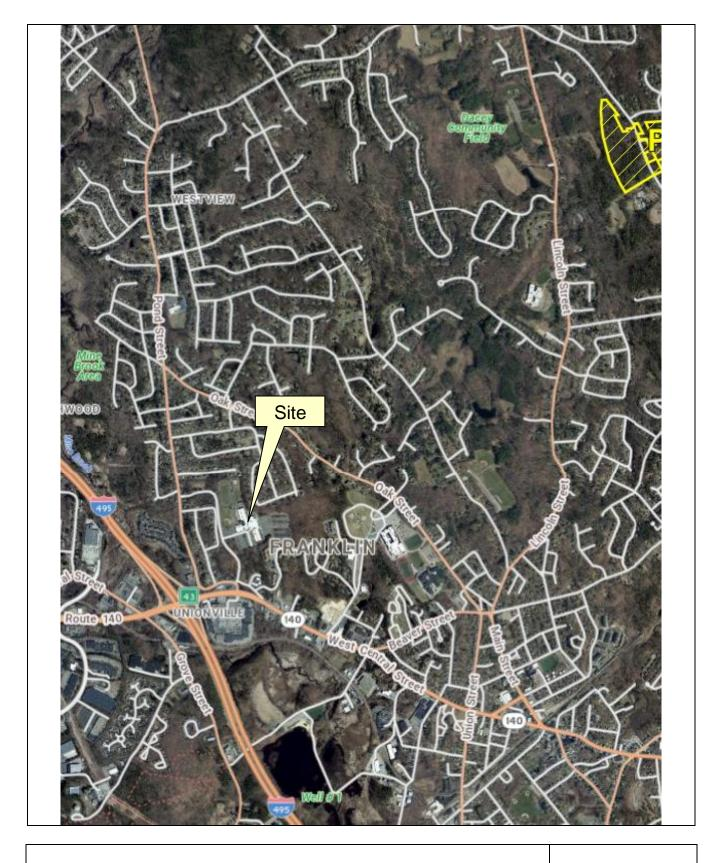


FEMA F.I.R.M

Tri County Regional Vocational Technical High School
Franklin, Massachusetts

Source: F.I.R.M. Panel 25021C0306E & 25021C0308E, Eff: 07/17/2012

N A



Priority Habitat of Rare Species, Estimated Habitat of Rare Wildlife & Certified Vernal Pool Map
Tri County Regional Vocational Technical High School
Franklin, Massachusetts

Source: MassMapper - 15th Edition of the Massachusetts Natural Heritage Atlas

N A

✓ Vegetation an	one presumed ad other indica	ations of hydrolog	lineate BVW boundary:fill out Sections used to delineate BVW boundary		i <u>on, LLC</u> F	Project Location:	Tri County Regional Voc Franklin, MA	
✓ Method other	than dominar	nce test used (at	tach additional information)					
Section I. Vegeta	ntion		Transect A	Plot 1	Date: 3/23/23			
A. Sample Layer		ecies	<u>Transcourt</u>	B. Basal Area (or percent cover)	C. Percent Dominance	D. Dominant Plant	Wetland Indicator Status	
Trees	Black Birc	h	Betula lenta	16,10,5,6= 323.7	37.3%	Yes	FACU-	
	Black Oak		Quercus valentina	26= 496.6	57.2%	Yes	FACU	
	White Oak	(Quercus alba	5,6= 48.3	5.6%	No	FACU	
				Total = 868.6				
Saplings	Black Birc	h	Betula lenta	30.0%	85.7%	Yes	FACU-	
	American	Beech	Fagus grandifolia	5.0%	14.3%	No	FACU	
Shrubs	Witch Haz	el	Hamamelis virginiana	10.0%	100.0%	Yes	FAC-	
Herbaceous	None							
Vines	None			131, s. 40); plants in the genus Sphagnum; plants listed as				
	that are acting as	Hydrophytes (buttress	adaptation next to the asterisk. s roots, adventitous buds, etc.)		Number of dominant	non-wetland indicator plants:	4	
Is the number of	dominant we	etland plants eq	ual to or greater than the numbe	r of dominant non-wetland plants? Yes				
If vegetation alone is pre	esumed adequate	to delineate the BVW	boundary, submit this form with the Request for	or Determination of Applicability or Notice of Intent.	1			
Section II. Indica	ators of Hydr	ology			Other Indicators of Hydrology (check all that apply)			
Hydric Soil Interpre	etation				Site inundated? No			
1. Soil Survey					Depth to free water in observation hole: None			
Is there a publishe	ed soil survey	for this site?	✓ Yes ☐ No		Depth to soil saturation in observation hole: 12"		12"	
title/date:	http://webs	soilsurvey.nrcs.u	sda.gov/app/WebSoilSurvey.aspx		Water lines: Y		Yes	
map number:	Mass Map	per			Drift Marks:		No	
soil type map:	Upland lar	nd, Montauk, Hol	lis & Charlton		Sediment Deposits:		Yes	
hydric soil inclusio	ns: No				Drainage Patterns in BVW: Yes		Yes	
Are field observati	ions consisten	t with soil survey	/? ✓ Yes	☐ No	Oxidized Rhizospheres: No			
Remarks:					Water Stained Leaves: Yes			
Soil Description	n				Recorded data (stream, tidal gauge; aerial photo; other)			
Horizon	Depth	Matrix	Texture	Redoximorphic Features				
0	0-4"	10YR2/1	Organic		Other: F	Plot is in wetland below wetlan	d flag #A1	
A	4"-14"	10YR3/1		Redox.	Evidence of flooding			
В	14"-20"	10YR4/1		Redox.	Number of wetland p	lants > than Yes	√ No	
					number of non-wetla			
					Wetland hydrology p	_	_	
					hydric soil	✓ Yes	☐ No	
					other indicators	✓ Yes	No	
3. Other	_				SAMPLE PLOT IS IN	I A BVW YES	☐ NO	

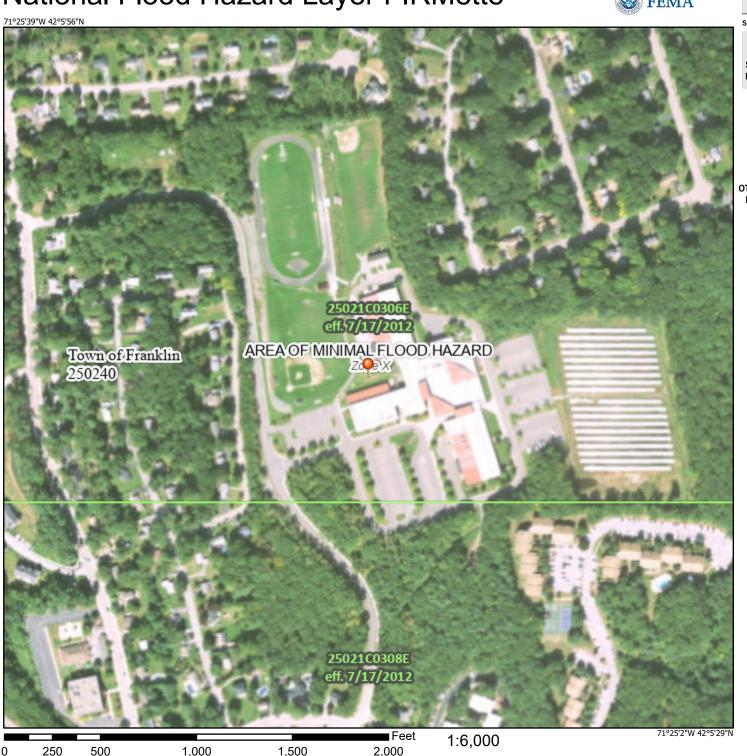
Is soil hydric?

Applicant:	Prepared by: Brad Holmes, Environmental Consulting & Restoration, LLC Project Location:	Tri County Regional Voc			
Check all that apply:		Franklin, MA			
Vegetation alone presumed ac	dequate to delineate BVW boundary:fill out Section I only	· 			
☑ Vegetation and other indications of hydrology used to delineate BVW boundary: fill out sections I and II					
Method other than dominance	e test used (attach additional information)				

Section I. Vegetation			Plot 2 Date: 3/23/23				
			B. Basal Area (or percent cover)	C. Percent Dominance	D. Dominant Plant	Wetland Indicator Status	
Trees	Black Oak	Quercus valentina	22,12,30,16= 1395.8	56.3%	Yes	FACU	
	White Pine	Pinus strobus	34,12= 926.7	37.4%	Yes	FACU	
	Swamp Tupelo	Nyssa sylvatica	5,5= 39.2	1.6%	No	FACW+	
	Norway Maple	Acer platanoides	6= 28.7	1.2%	No	UPL	
	Black Birch	Betula lenta	5,5= 39.2	1.6%	No	FACU-	
	Shagbark Hickory	Carya ovata	5,6= 48.3	1.9%	No	FACU	
			Total = 2477.9				
Saplings	White Pine	Pinus strobus	10.0%	50.0%	Yes	FACU	
	Shagbark Hickory	Carya ovata	10.0%	50.0%	Yes	FACU	
Shrubs	Witch Hazel	Hamamelis virginiana	15.0%	100.0%	Yes	FAC-	
Herbaceous	Pennsylvania Sedge	Carex pensylvanica	20.0%	100.0%	Yes	FAC	
Vines	Bittersweet	Celastrus scandens	10.0%	100.0%	Yes	FACU-	
** Use to identify plants	that are acting as Hydrophytes (buttre	ess roots, adventitous buds, etc.)					
Vegetation Cond		4				•	
	ant wetland indicator plants:			Number of dominant	non-wetland indicator plants:	6	
	-		per of dominant non-wetland plants? No				
	·	W boundary, submit this form with the Request	for Determination of Applicability or Notice of Intent.	Other Indicators of LL	idralagi. (abaak all that apply)		
Section II. Indicators of Hydrology				Other Indicators of Hydrology (check all that apply) Site inundated? No			
Hydric Soil Interpretation 1. Soil Survey				Depth to free water in observation hole: None			
		√ Yes No		<u> </u>			
				Depth to soil saturation in observation hole: None			
title/date:		s.usda.gov/app/WebSoilSurvey.asp	X	Water lines: No			
map number:	Mass Mapper	In III: 0. Oh ankan		Drift Marks: No			
soil type map:	Upland land, Montauk, H	Hollis & Chariton		Sediment Deposits: No			
hydric soil inclusion		-		Drainage Patterns in BVW: No			
Are field observat	ions consistent with soil sur	vey?	☐ No	Oxidized Rhizospheres: No			
Remarks:				Water Stained Leaves: No			
2. Soil Descriptio		Tantona	Dadavira ambia Faatuus	Recorded data (strea	m, tidal gauge; aerial photo; o	other)	
Horizon	Depth Matrix		Redoximorphic Features	Other	to Carla and to Late and a second and	10 // 10 4	
^	1"-0	Fibric		Other: P	lot is in upland above wetland	ı ilag #A1	
0	0-2" 10YR3/2	Organic		Normalis and advantage of the			
Α.	2"-4" 10YR4/2	Defined at 40"		Number of wetland p	Yes	✓ No	
В	4"-12" 10YR5/6	Refusal at 12"		number of non-wetla			
				Wetland hydrology p		□ N-	
				hydric soil	Yes	✓ No	
				other indicators	Yes	✓ No	
3. Other	☐ Yes ☑ No			SAMPLE PLOT IS IN	A BVW YES	✓ NO	
ls soil hydric?	res ivo						


National Flood Hazard Layer FIRMette





Legend

SEE FIS REPORT FOR DETAILED LEGEND AND INDEX MAP FOR FIRM PANEL LAYOUT



This map complies with FEMA's standards for the use of digital flood maps if it is not void as described below. The basemap shown complies with FEMA's basemap

accuracy standards

The pin displayed on the map is an approximate point selected by the user and does not represent

an authoritative property location.

The flood hazard information is derived directly from the authoritative NFHL web services provided by FEMA. This map was exported on 3/12/2024 at 4:28 PM and does not reflect changes or amendments subsequent to this date and time. The NFHL and effective information may change or become superseded by new data over time.

This map image is void if the one or more of the following map elements do not appear: basemap imagery, flood zone labels, legend, scale bar, map creation date, community identifiers, FIRM panel number, and FIRM effective date. Map images for unmapped and unmodernized areas cannot be used for regulatory purposes.

APPENDIX 3: VARIANCE REQUESTS

March 14, 2024

Town of Franklin Conservation Commission ATTN: Breeka Li Goodlander 355 E. Central Street Franklin, MA 02038

Re: Tri-County Reginal Vocational Technical High School SCI#: 52033.00

147 Pond Street

Alternative Analysis Letter

Dear Ms. Goodlander:

As part of our Notice of Intent resubmission, we are respectfully submitting this alternative analysis as part of our waiver request for the Franklin Conservation Commission in accordance with the Franklin Wetlands Protection By-Law Rules and Regulations:

Based on the on-site resource areas noted within the Wetlands Protection By-Law, which includes the 25' No disturbance from the affected resource area, 25'-50' foot No Build buffer zone, and 50'-100' buffer zone, the design team is constrained in siting the Tri-County Regional Vocational Technical High School project within the 60.5-acre parcel, while keeping the existing school in operation as the new school and proposed site features are constructed. In addition to constructing a compact three-story, rectangular design fitting into the available buildable area into the sloping behind of the existing school, we have attempted to configure the site layout, grading, stormwater design to the greatest extent possible to comply with the applicable rules and regulations within jurisdiction of the Commission. In short, there have been many site layout design iterations during the design phase that have attempted to balance site and constraints code (including limiting resource area impact) to provide a functioning new school development.

Alternative Layout Development:

A number of alternative site and building layouts were investigated in order to accommodate Town regulations, including the Conservation Commission Bylaw and Franklin Town Code. The solar field was selected as the location of the new school as it satisfied a number of criteria for construction, including: 1) Phasing (could be constructed in an isolated area of the campus with limited impact to ongoing school program; 2) Originally away from other valuable on-site wetland resource areas; 3) Construction costs – Mass grading had already been performed to level out the topography as part of the solar field construction. Many areas throughout the campus for new construction were considered. The solar field was determined to be the best option for many of the reasons noted below, including environmental impacts.

During the course of the design process, site layout, grading, utility routing was revised to limit environmental impacts. Two examples are included within this Alternative Analysis to show the progression of design:

Samiotes Consultants, Inc. Civil Engineers + Land Surveyors

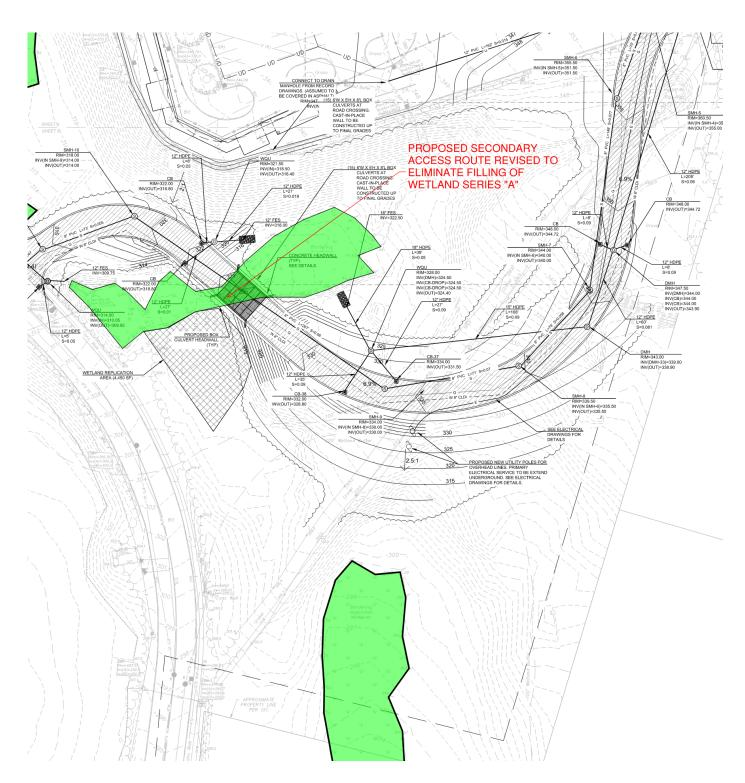
samiotes

20 A Street Framingham, MA 01701-4102

T 508.877.6688 **F** 508.877.8349

Tri-County Reg. Vocational Technical High School MSBA Schematic Design Submission (06-27-23)

Site/building layout proposed by the Design Team, including the wetlands delineation. The wetlands delineation shown within the MSBA Schematic Design Submission Utility Plan provided shows the proposed secondary access road was reconfigured to avoid the wetlands highlighted and use the existing utility access routing already in place (Note: Existing route proposed to be widened to accommodate larger emergency vehicle traffic, as well as larger vehicles during construction. Resulting access is shown on the current proposed set and will serve as emergency access for the site.



Tri-County Reg. Vocational Technical High Topographic Plan of Land Wetland Update (02-28-24)

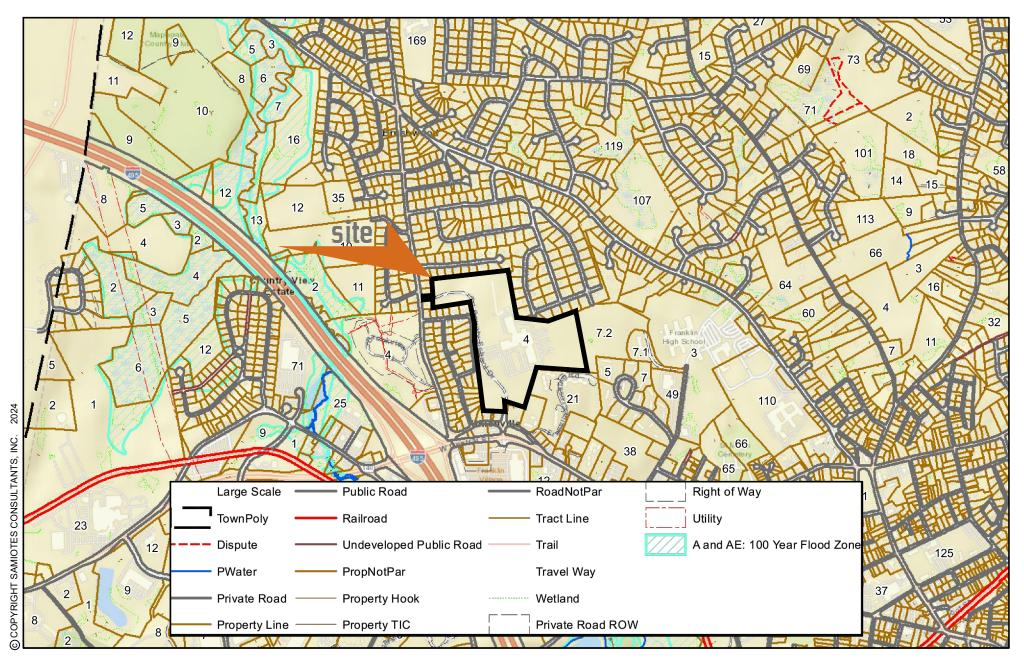
Additional resource areas under local Con-Com bylaw were delineated. A revised version of the Topographic Plan of Land by Samiotes Consultants Inc. was submitted to include this delineation. and submitted to the Town for review. The proposed building was shifted north and proposed parking was reconfigured to preserve as much of the local resource area as possible, while creating a potential future outdoor learning environment (SW and BA series flagging)



If you have any questions regarding this report or other issues, Stephen Powers, PE can be reached at 508-877-6688.

Sincerely,

APPENDIX 4: SKETCHES



SKCE-003

 Job #:
 52033.00

 Drawn by:
 KAH

 Scale:
 NTS

 Date:
 03/12/2024

Project: TRI-COUNTY REGIONAL

VOCATIONAL TECHNICAL

Title: HIGH SCHOOL FRANKLIN,MA
FEMA FLOOD MAP

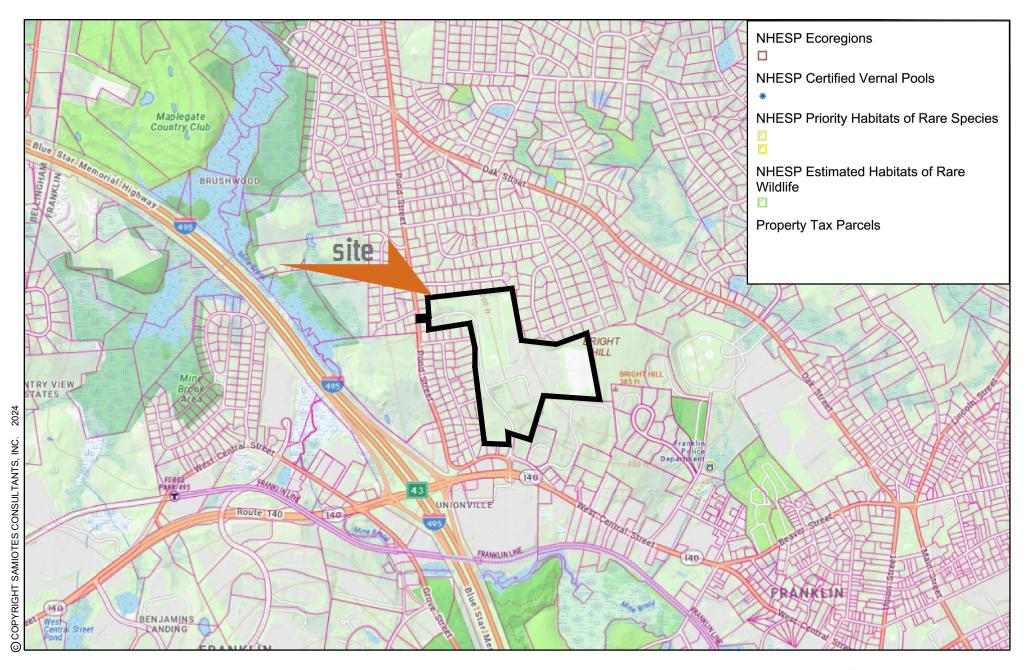
Samiotes Consultants Inc. Civil Engineers + Land Surveyors

20 A Street Framingham, MA 01701

T 508.877.6688 F 508.877.8349

www.samiotes.com





SKCE-002

 Job #:
 52033.00

 Drawn by:
 KAH

 Scale:
 NTS

 Date:
 03/12/2024

Project: TRI-COUNTY REGIONAL

VOCATIONAL TECHNICAL

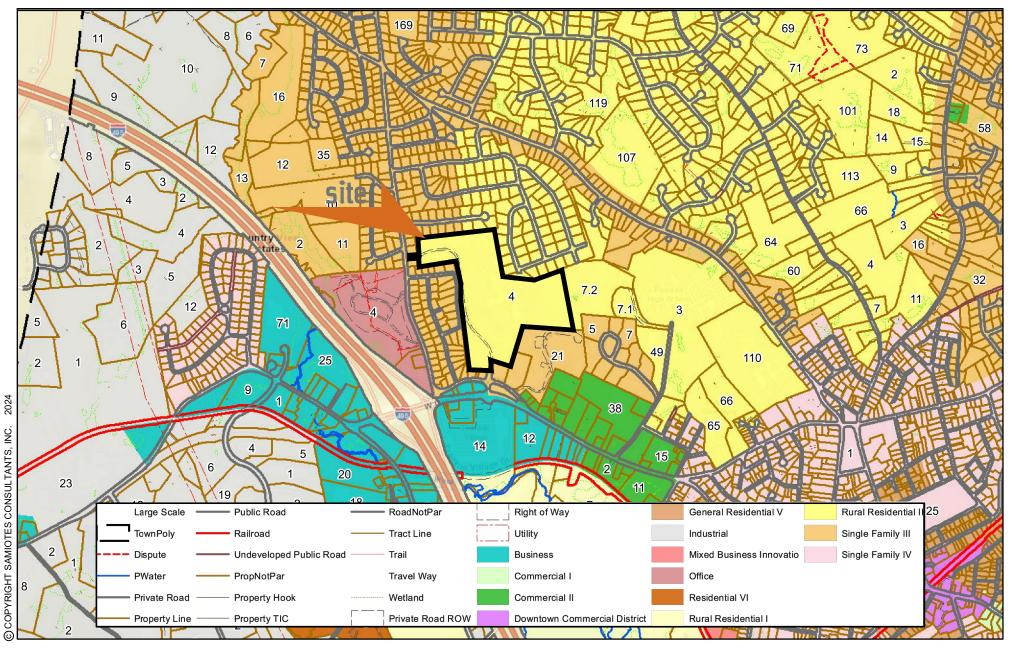
Title: HIGH SCHOOL FRANKLIN,MA
ZONING MAP

Samiotes Consultants Inc. Civil Engineers + Land Surveyors

20 A Street Framingham, MA 01701

T 508.877.6688 F 508.877.8349 www.samiotes.com





SKCE-003

 Job #:
 52033.00

 Drawn by:
 KAH

 Scale:
 NTS

 Date:
 03/12/2024

Project: TRI-COUNTY REGIONAL

VOCATIONAL TECHNICAL

Title: HIGH SCHOOL FRANKLIN,MA
ZONING MAP

Samiotes Consultants Inc. Civil Engineers + Land Surveyors

20 A Street Framingham, MA 01701

T 508.877.6688 F 508.877.8349

www.samiotes.com



DRAWING LIST

Drawing	Title	Date
	NOI Cover Sheet	03/21/2024
EX-1	Existing Conditions Site Plan of Land	04/21/2023
C001	General Notes	03/18/2024
C100	Site Preparation and Erosion Control Keysheet	03/18/2024
C101	Site Preparation and Erosion Control	03/18/2024
C102	Site Preparation and Erosion Control	03/18/2024
C103	Site Preparation and Erosion Control	03/18/2024
C104	Site Preparation and Erosion Control	03/18/2024
C105	Site Preparation and Erosion Control	03/18/2024
C200	Vehicular Layout Keysheet	03/18/2024
C201	Vehicular Layout	03/18/2024
C202	Vehicular Layout	03/18/2024
C203	Vehicular Layout	03/18/2024
C204	Vehicular Layout	03/18/2024
C205	Vehicular Layout	03/18/2024
C300	Civil Grading Plan Keysheet	03/18/2024
C301	Civil Grading Plan	03/18/2024
C302	Civil Grading Plan	03/18/2024
C303	Civil Grading Plan	03/18/2024
C304	Civil Grading Plan	03/18/2024
C305	Civil Grading Plan	03/18/2024
C400	Civil Utility Keysheet	03/18/2024
C401	Civil Utility Plan	03/18/2024
C402	Civil Utility Plan	03/18/2024
C403	Civil Utility Plan	03/18/2024
C404	Civil Utility Plan	03/18/2024
C405	Civil Utility Plan	03/18/2024
C500	Stormwater Management Keysheet	03/18/2024
C501	Stormwater Management Plan	03/18/2024
C502	Stormwater Management Plan	03/18/2024
C503	Stormwater Management Plan	03/18/2024
C504	Stormwater Management Plan	03/18/2024
C505	Stormwater Management Plan	03/18/2024
C601-C604	Civil Details	03/18/2024
L200	Landscape Overall Plan	03/18/2024
L201-L205	Landscape Materials Plans	03/18/2024
L301-L305	Landscape Grading Plans	03/18/2024
L401-L405	Landscape Planting Plans	03/18/2024
L501-L505	Landscape Details	03/18/2024