Notice of Intent Application Spruce Pond Aquatic Management Program

Franklin, MA

March 2023

<u>Prepared for:</u> Spruce Pond Village Association % Paul Langley 101 Highbank Road Franklin, MA 02038

<u>Prepared by:</u> SŌLitude Lake Management 590 Lake Street Shrewsbury, MA 01545



TABLE OF CONTENTS

- NOI Application Form
 - Wetlands Protection Act Form 3
 - Appendix A: Ecological Restoration Limited Project Checklists
- NOI Wetland Fee Transmittal Form
- ♦ ATTACHMENT A -Franklin Conservation Commission Forms
- ATTACHMENT B Environmental Monitor Affidavit of Service Abutters Notice Abutters Lists Proof of Mailings - Certified Receipts

•	ATTACHMENT C - Project Description			
	1.0 Introduction	1		
	2.0 Site Description	1		
3.0 Proposed Management Program				
	4.0 Alternative Analysis	6-7		
	5.0 Compliance	7		
6.0 Impacts of the Proposed Management Plan Specific to the Wetland				
	Protection Act	7-8		

♦ ATTACHMENT D - Figures

- Figure 1: Site Locus
- Figure 2: Vegetation Assemblage
- Figure 3: NHESP Map
- ♦ ATTACHMENT E Herbicide/Algaecide Information



Massachusetts Department of Environmental Protection Pro

Bureau of Resource Protection - Wetlands

Provided by MassDEP:

MassDEP File Number

WPA Form 3 – Notice of Intent

Document Transaction Number

Massachusetts Wetlands Protection Act M.G.L. c. 131, §40

Eranklin City/Town

Important: When filling out forms on the computer, use only the tab key to move your cursor - do not use the return key.



Note: Before completing this form consult your local Conservation Commission regarding any municipal bylaw or ordinance.

Spruce Pond a. Street Address Latitude and Longitude: f. Assessors Map/Plat Number Applicant: Paul a. First Name Spruce Pond Village Association c. Organization 101 Highbank Road d. Street Address Franklin M e. City/Town f. St 508-528-5324 j. Er Property owner (required if different from applicant):	A	
Latitude and Longitude: f. Assessors Map/Plat Number Applicant: Paul a. First Name Spruce Pond Village Association c. Organization 101 Highbank Road d. Street Address Franklin M e. City/Town f. St 508-528-5324 i. Fax Number h. Phone Number i. Fax Number	42.06784 d. Latitude g. Parcel /Lot Number Langley b. Last Name	
f. Assessors Map/Plat Number Applicant: Paul a. First Name Spruce Pond Village Association c. Organization 101 Highbank Road d. Street Address Franklin M e. City/Town f. St 508-528-5324 j. Fax Number h. Phone Number i. Fax Number	d. Latitude g. Parcel /Lot Number Langley b. Last Name	e. Longitude
Applicant: Paul a. First Name Spruce Pond Village Association c. Organization 101 Highbank Road d. Street Address Franklin M e. City/Town f. St 508-528-5324 j. Fax Number h. Phone Number i. Fax Number j. Er	<u>Langley</u> b. Last Name A	02038
Paul a. First Name Spruce Pond Village Association c. Organization 101 Highbank Road d. Street Address Franklin M e. City/Town f. St 508-528-5324 j. Fax Number h. Phone Number i. Fax Number	b. Last Name	02038
a. First Name Spruce Pond Village Association c. Organization 101 Highbank Road d. Street Address Franklin M e. City/Town f. St 508-528-5324 i. Fax Number j. Er	b. Last Name	02038
Spruce Pond Village Association c. Organization 101 Highbank Road d. Street Address Franklin M e. City/Town f. St 508-528-5324 j. Er h. Phone Number i. Fax Number j. Er	A	02038
c. Organization 101 Highbank Road d. Street Address Franklin M e. City/Town f. St 508-528-5324 j. Er h. Phone Number i. Fax Number j. Er	A	02038
d. Street Address	ate	
Franklin M e. City/Town f. St 508-528-5324	ate	
e. City/Town f. St <u>508-528-5324</u> h. Phone Number i. Fax Number j. Er	ate	
508-528-5324 h. Phone Number i. Fax Number j. Er		a (in Code
h. Phone Number i. Fax Number j. Er	and a second second second	g. zip Code
	oglcov@comcast.net nail Address	
a. First Name	b. Last Name	
c. Organization		
d. Street Address	a a a cha dhach a bhannain an a su an	
e. City/Town f. St	ite	g. Zip Code
h. Phone Number i. Fax Number j. Er	ail address	
Representative (if any):		
Shawn	McCarthy	
a. First Name	b. Last Name	
SOLitude Lake Management		
c. Company		
c. Company <u>590 Lake Street</u> d. Street Address		
590 Lake Street d. Street Address Shrewsbury M		01545
590 Lake Street d. Street Address		01545 g. Zip Code
e. City/Town f. St h. Phone Number i. Fax Number j. Er Representative (if any):	nail address	g. Zip Code

5. Total WPA Fee Paid (from NOI Wetland Fee Transmittal Form):

\$500.00	\$237.50	\$262.50
a. Total Fee Paid	b. State Fee Paid	c. City/Town Fee Paid

Page 2 of 9

MassDEP File Number

Provided by MassDEP:

Document Transaction Number Franlin City/Town

Massachusetts Department of Environmental Protection Bureau of Resource Protection - Wetlands

WPA Form 3 – Notice of Intent

Massachusetts Wetlands Protection Act M.G.L. c. 131, §40

A. General Information (continued)

6. General Project Description:

The Applicant is seeking an Order of Conditions for an Aquatic Management Program at Spruce Pond to control invasive/nuisance plant and algae growth. Utilizing regular monitoring and treatment with USEPA/MA State registered aquatic herbicides, algaecides, and other BMPs. (See Project Description)

7a. Project Type Checklist: (Limited Project Types see Section A. 7b.)

1.		Single Family Home	2.		Residential Subdivision
3.	_	Commercial/Industrial	4.		Dock/Pier
5.	_	Utilities	6.	_	Coastal engineering Structure
7.	_	Agriculture (e.g., cranberries, forestry)	8.	_	Transportation

- 9. X Other
- 7b. Is any portion of the proposed activity eligible to be treated as a limited project (including Ecological Restoration Limited Project) subject to 310 CMR 10.24 (coastal) or 310 CMR 10.53 (inland)?

If yes, describe which limited project applies to this project. (See 310 CMR 1. X Yes _ No 10.24 and 10.53 for a complete list and description of limited project types) 310 CMR 10.53(4) improving the natural capacity of a Resource Area through the removal of aquatic invasive/nuisance vegeation to retard pond and lake eutrophication. 2. Limited Project Type

If the proposed activity is eligible to be treated as an Ecological Restoration Limited Project (310 CMR10.24(8), 310 CMR 10.53(4)), complete and attach Appendix A: Ecological Restoration Limited Project Checklist and Signed Certification.

8. Property recorded at the Registry of Deeds for:

Norfolk a. County	b. Certificate # (if registered land)
c. Book	d. Page Number

B. Buffer Zone & Resource Area Impacts (temporary & permanent)

- Buffer Zone Only Check if the project is located only in the Buffer Zone of a Bordering 1. 💻 Vegetated Wetland, Inland Bank, or Coastal Resource Area.
- △ Inland Resource Areas (see 310 CMR 10.54-10.58; if not applicable, go to Section B.3, 2. Coastal Resource Areas).

Check all that apply below. Attach narrative and any supporting documentation describing how the project will meet all performance standards for each of the resource areas altered, including standards requiring consideration of alternative project design or location.





For all projects affecting other Resource Areas, please attach a narrative explaining how the resource area was delineated.

Massachusetts Department of Environmental Protection Provided by MassDEP:

Bureau of Resource Protection - Wetlands

WPA Form 3 – Notice of Intent

Massachusetts Wetlands Protection Act M.G.L. c. 131, §40

MassDEP File Number

Document Transaction Number

Eranklin City/Town

B. Buffer Zone & Resource Area Impacts (temporary & permanent) (cont'd)

Resou	rce Area	Size of Proposed Alteration	Proposed Replacement (if any)		
a. 🛲	Bank	1. linear feet	2. linear feet		
b. 👝	Bordering Vegetated Wetland	1. square feet	2. square feet		
с. <u>Х</u>	Land Under Waterbodies and	228690 1. square feet	2. square feet		
	Waterways	3. cubic yards dredged	-		
Resou	rce Area	Size of Proposed Alteration	Proposed Replacement (if any)		
đ. 🕳	Bordering Land Subject to Flooding	1. square feet	2. square feet		
		3. cubic feet of flood storage lost	4. cubic feet replaced		
е	Isolated Land Subject to Flooding	1. square feet	-		
		2. cubic feet of flood storage lost	3. cubic feet replaced		
f. 👝	Riverfront Area	1. Name of Waterway (if available) - specify coastal or inland			
2.	Width of Riverfront Area	a (check one):			
	👝 25 ft Designated	Densely Developed Areas only			
	100 ft New agricu	Itural projects only			
	200 ft All other pr	oiects			
		-	1. A.		
3.	I otal area of Riverfront A	rea on the site of the proposed pro	Ject: square feet		
4.	Proposed alteration of the	e Riverfront Area:			
8.	total square feet	b. square feet within 100 ft.	c. square feet between 100 ft. and 200 ft.		
5.	Has an alternatives analy	sis been done and is it attached to	this NOI? Yes No		
6.	Was the lot where the act	ivity is proposed created prior to A	ugust 1, 1996? _ Yes _ No		
3. <u> </u>	astal Resource Areas: (Se	ee 310 CMR 10.25-10.35)			
Note:	Note: for coastal riverfront areas, please complete Section B.2.f. above.				



Online Users:

Massachusetts Department of Environmental Protection Provided by MassDEP:

Bureau of Resource Protection - Wetlands

WPA Form 3 – Notice of Intent

MassDEP File Number

Document Transaction Number

Massachusetts Wetlands Protection Act M.G.L. c. 131, §40

Franklin City/Town

B. Buffer Zone & Resource Area Impacts (temporary & permanent) (cont'd)

Check all that apply below. Attach narrative and supporting documentation describing how the project will meet all performance standards for each of the resource areas altered, including standards requiring consideration of alternative project design or location.

Include your		Resour	ce Area	Size of Propose	d Alteration	Proposed Replacement (if any)
document transaction number		a. 💻	Designated Port Areas	Indicate size ur	nder Land Unde	r the Ocean, below
(provided on your receipt page) with all		b. 🗕	Land Under the Ocean	1. square feet		
supplementary information you submit to the				2. cubic yards dredg	ed	
Department.		c. 👝	Barrier Beach	Indicate size und	ler Coastal Bea	ches and/or Coastal Dunes below
		d. 👝	Coastal Beaches	1. square feet		2. cubic yards beach nourishment
		e. 📖	Coastal Dunes	1. square feet		2. cubic yards dune nourishment
				Size of Propose	d Alteration	Proposed Replacement (if any)
		f. 👝	Coastal Banks	1. linear feet		
		g. 👝	Rocky Intertidal Shores	1. square feet		
		h. 📥	Salt Marshes	1. square feet		2. sq ft restoration, rehab., creation
		i. 🕳	Land Under Salt Ponds	1. square feet		
				2. cubic yards dredg	ed	
		j	Land Containing Shellfish	1. square feet		
		k	Fish Runs			ks, inland Bank, Land Under the er Waterbodies and Waterways,
				1. cubic yards dredg	ed	
			Land Subject to Coastal Storm Flowage	1. square feet		
	lf th squ	If the pr	storation/Enhancement oject is for the purpose of footage that has been ento			resource area in addition to the ve, please enter the additional
	-	a. square	feet of BVW		b. square feet of S	Salt Marsh
:	5.	_ Pro	ject Involves Stream Cros	sings		
	-	a. numbe	r of new stream crossings	a construit du construit an anna a construit de	b. number of repla	acement stream crossings



Provided by MassDEP: Massachusetts Department of Environmental Protection

Bureau of Resource Protection - Wetlands

WPA Form 3 – Notice of Intent

Massachusetts Wetlands Protection Act M.G.L. c. 131, §40

Document Transaction Number Franklin City/Town

MassDEP File Number

C. Other Applicable Standards and Requirements

This is a proposal for an Ecological Restoration Limited Project. Skip Section C and complete Appendix A: Ecological Restoration Limited Project Checklists - Required Actions (310 CMR 10.11).

Streamlined Massachusetts Endangered Species Act/Wetlands Protection Act Review

1. Is any portion of the proposed project located in Estimated Habitat of Rare Wildlife as indicated on the most recent Estimated Habitat Map of State-Listed Rare Wetland Wildlife published by the Natural Heritage and Endangered Species Program (NHESP)? To view habitat maps, see the Massachusetts Natural Heritage Atlas or go to http://maps.massgis.state.ma.us/PRI_EST_HAB/viewer.htm.

a. 👝 Yes 👝	No	If yes, include proof of mailing or hand delivery of NOI to:
		Natural Heritage and Endangered Species Program Division of Fisheries and Wildlife
h Date of man		1 Rabbit Hill Road Westborough, MA 01581

b. Date of map

If yes, the project is also subject to Massachusetts Endangered Species Act (MESA) review (321 CMR 10.18). To qualify for a streamlined, 30-day, MESA/Wetlands Protection Act review, please complete Section C.1.c. and include requested materials with this Notice of Intent (NOI); OR complete Section C.2.f, if applicable. If MESA supplemental information is not included with the NOI, by completing Section 1 of this form, the NHESP will require a separate MESA filing which may take up to 90 days to review (unless noted exceptions in Section 2 apply, see below).

c. Submit Supplemental Information for Endangered Species Review.

1. Percentage/acreage of property to be altered:

(a) within wetland Resource Area

percentage/acreage

(b) outside Resource Area

percentage/acreage

- Assessor's Map or right-of-way plan of site
- 2.
 Project plans for entire project site, including wetland resource areas and areas outside of wetlands jurisdiction, showing existing and proposed conditions, existing and proposed tree/vegetation clearing line, and clearly demarcated limits of work **
 - (a) 👝 Project description (including description of impacts outside of wetland resource area & buffer zone)
 - Photographs representative of the site (b) 👝

^{*} Some projects not in Estimated Habitat may be located in Priority Habitat, and require NHESP review (see https://www.mass.gov/maendangered-species-act-mesa-regulatory-review).

Priority Habitat includes habitat for state-listed plants and strictly upland species not protected by the Wetlands Protection Act. ** MESA projects may not be segmented (321 CMR 10.16). The applicant must disclose full development plans even if such plans are not required as part of the Notice of Intent process.



Massachusetts Department of Environmental Protection Provided by MassDEP:

Bureau of Resource Protection - Wetlands

WPA Form 3 – Notice of Intent

MassDEP File Number

Document Transaction Number

Massachusetts Wetlands Protection Act M.G.L. c. 131, §40

<u>Franklin</u> City/Town

C. Other Applicable Standards and Requirements (cont'd)

(c) ____ MESA filing fee (fee information available at <u>https://www.mass.gov/how-to/how-to-file-for-</u> a-mesa-project-review).

Make check payable to "Commonwealth of Massachusetts - NHESP" and *mail to NHESP* at above address

Projects altering 10 or more acres of land, also submit:

- (d) ____ Vegetation cover type map of site
- (e) _ Project plans showing Priority & Estimated Habitat boundaries
- (f) OR Check One of the Following
- Project is exempt from MESA review. Attach applicant letter indicating which MESA exemption applies. (See 321 CMR 10.14, https://www.mass.gov/service-details/exemptions-from-review-for-projectsactivities-in-priority-habitat; the NOI must still be sent to NHESP if the project is within estimated habitat pursuant to 310 CMR 10.37 and 10.59.)

2. _ Separate MESA review ongoing. ______a. NHESP Tracking # b. Date submitted to NHESP

- 3. Separate MESA review completed. Include copy of NHESP "no Take" determination or valid Conservation & Management Permit with approved plan.
- 3. For coastal projects only, is any portion of the proposed project located below the mean high water line or in a fish run?

a. ___ Not applicable - project is in inland resource area only b. ___ Yes ___ No

If yes, include proof of mailing, hand delivery, or electronic delivery of NOI to either:

South Shore - Cohasset to Rhode Island border, and North Shore - Hull to New Hampshire border: the Cape & Islands:

Division of Marine Fisheries -	Division of Marine Fisheries -
Southeast Marine Fisheries Station	North Shore Office
Attn: Environmental Reviewer	Attn: Environmental Reviewer
836 South Rodney French Blvd.	30 Emerson Avenue
New Bedford, MA 02744	Gloucester, MA 01930
Email: dmf.envreview-south@mass.gov	Email: dmf.envreview-north@mass.gov

Also if yes, the project may require a Chapter 91 license. For coastal towns in the Northeast Region, please contact MassDEP's Boston Office. For coastal towns in the Southeast Region, please contact MassDEP's Southeast Regional Office.

c. _ Is this an aquaculture project? d. _ Yes _ No

If yes, include a copy of the Division of Marine Fisheries Certification Letter (M.G.L. c. 130, § 57).



Provided by MassDEP: Massachusetts Department of Environmental Protection

Massachusetts Wetlands Protection Act M.G.L. c. 131, §40

Bureau of Resource Protection - Wetlands

WPA Form 3 – Notice of Intent

MassDEP File Number

Document Transaction Number Franklin City/Town

C. Other Applicable Standards and Requirements (cont'd)

4. Is any portion of the proposed project within an Area of Critical Environmental Concern (ACEC)?

Online Users: Include your document transaction number (provided on your receipt page) with all supplementary information you submit to the Department.

If yes, provide name of ACEC (see instructions to WPA Form 3 or MassDEP a. __ Yes __ No Website for ACEC locations). Note: electronic filers click on Website. b. ACEC 5. Is any portion of the proposed project within an area designated as an Outstanding Resource Water (ORW) as designated in the Massachusetts Surface Water Quality Standards, 314 CMR 4.00? a. __ Yes __ No 6. Is any portion of the site subject to a Wetlands Restriction Order under the Inland Wetlands

Restriction Act (M.G.L. c. 131, § 40A) or the Coastal Wetlands Restriction Act (M.G.L. c. 130, § 105)?

a. __ Yes __ No

- Is this project subject to provisions of the MassDEP Stormwater Management Standards?
 - Yes. Attach a copy of the Stormwater Report as required by the Stormwater Management a. ___ Standards per 310 CMR 10.05(6)(k)-(q) and check if:
 - Applying for Low Impact Development (LID) site design credits (as described in 1. 👝 Stormwater Management Handbook Vol. 2, Chapter 3)
 - A portion of the site constitutes redevelopment 2. 👝
 - Proprietary BMPs are included in the Stormwater Management System. 3. 🛲
 - No. Check why the project is exempt: b. .
 - Single-family house 1. ____
 - Emergency road repair 2. 🕳
 - Small Residential Subdivision (less than or equal to 4 single-family houses or less than 3. 🕳 or equal to 4 units in multi-family housing project) with no discharge to Critical Areas.

D. Additional Information

X This is a proposal for an Ecological Restoration Limited Project. Skip Section D and complete Appendix A: Ecological Restoration Notice of Intent - Minimum Required Documents (310 CMR 10.12).

Applicants must include the following with this Notice of Intent (NOI). See instructions for details.

Online Users: Attach the document transaction number (provided on your receipt page) for any of the following information you submit to the Department.

- USGS or other map of the area (along with a narrative description, if necessary) containing 1. ____ sufficient information for the Conservation Commission and the Department to locate the site. (Electronic filers may omit this item.)
- Plans identifying the location of proposed activities (including activities proposed to serve as 2. _ a Bordering Vegetated Wetland [BVW] replication area or other mitigating measure) relative to the boundaries of each affected resource area.



Massachusetts Department of Environmental Protection Provided by MassDEP:

Bureau of Resource Protection - Wetlands

WPA Form 3 – Notice of Intent

MassDEP File Number Document Transaction Number Franklin City/Town

Massachusetts	Wetlands	Protection	Act M.G.L.	c. 131,	, §40
---------------	----------	------------	------------	---------	-------

D. Additional Information (cont'd)

- Identify the method for BVW and other resource area boundary delineations (MassDEP BVW Field Data Form(s), Determination of Applicability, Order of Resource Area Delineation, etc.), and attach documentation of the methodology.
- 4. ____ List the titles and dates for all plans and other materials submitted with this NOI.

a.	Plan Title			
b.	Prepared By	c. Signed and Stamped by		
d. I	Final Revision Date	e. Scale		
f. A	dditional Plan or Document Title	g. Date		
5. 👝	If there is more than one property owner, p listed on this form.	please attach a list of these property owners not		
6. 👝	Attach proof of mailing for Natural Heritage	e and Endangered Species Program, if needed.		
7	Attach proof of mailing for Massachusetts Division of Marine Fisheries, if needed.			
8. <u>X</u>	Attach NOI Wetland Fee Transmittal Form			

9. ___ Attach Stormwater Report, if needed.

E. Fees

 Fee Exempt: No filing fee shall be assessed for projects of any city, town, county, or district of the Commonwealth, federally recognized Indian tribe housing authority, municipal housing authority, or the Massachusetts Bay Transportation Authority.

Applicants must submit the following information (in addition to pages 1 and 2 of the NOI Wetland Fee Transmittal Form) to confirm fee payment:

2. Municipal Check Number	3. Check date
Paid by credit card 4. State Check Number	5. Check date
SOLitude Lake Management 6. Payor name on check: First Name	7. Payor name on check: Last Name



Massachusetts Department of Environmental Protection Provided by MassDEP:

Bureau of Resource Protection - Wetlands

WPA Form 3 – Notice of Intent

Massachusetts Wetlands Protection Act M.G.L. c. 131, §40

Document 7	Transaction Number
Franklin	
Citv/Town	

MassDEP File Number

F. Signatures and Submittal Requirements

I hereby certify under the penalties of perjury that the foregoing Notice of Intent and accompanying plans, documents, and supporting data are true and complete to the best of my knowledge. I understand that the Conservation Commission will place notification of this Notice in a local newspaper at the expense of the applicant in accordance with the wetlands regulations, 310 CMR 10.05(5)(a).

I further certify under penalties of perjury that all abutters were notified of this application, pursuant to the requirements of M.G.L. c. 131, § 40. Notice must be made by Certificate of Mailing or in writing by hand delivery or certified mail (return receipt requested) to all abutters within 100 feet of the property line of the project location.

Paul Langley Paul Langley (Mar 1, 2023 11:46 EST)	03/01/23
1. Signature of Applicant	2. Date
3. Signature of Property Owner (if different)	4. Date
5. Signature of Representative (if any)	6. Date

For Conservation Commission:

Two copies of the completed Notice of Intent (Form 3), including supporting plans and documents, two copies of the NOI Wetland Fee Transmittal Form, and the city/town fee payment, to the Conservation Commission by certified mail or hand delivery.

For MassDEP:

One copy of the completed Notice of Intent (Form 3), including supporting plans and documents, one copy of the NOI Wetland Fee Transmittal Form, and a **copy** of the state fee payment to the MassDEP Regional Office (see Instructions) by certified mail or hand delivery.

Other:

If the applicant has checked the "yes" box in any part of Section C, Item 3, above, refer to that section and the Instructions for additional submittal requirements.

The original and copies must be sent simultaneously. Failure by the applicant to send copies in a timely manner may result in dismissal of the Notice of Intent.



Massachusetts Department of Environmental Protection

Bureau of Resource Protection - Wetlands

WPA Form 3 – Notice of Intent

Provided by MassDEP:

Franklin

City/Town

MassDEP File Number

Document Transaction Number

Appendix A: Ecological Restoration Limited Project Checklists Massachusetts Wetlands Protection Act M.G.L. c. 131, §40

Eligibility Checklist

This Ecological Restoration Limited Project Eligibility Checklist guides the applicant in determining if their project is eligible to file as an Inland or Coastal Ecological Restoration Limited Project (310 CMR 10.53(4) or 310 CMR 10.24(8) respectively). These criteria must be met when submitting the Ecological Restoration Limited Project Notice of Intent to ensure that the restoration and improvement of the natural capacity of a Resource Area(s) to protect and sustain the interests identified in the WPA is **necessary** to achieve the project's ecological restoration goals.

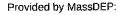
Important: When filling out forms on the computer, use only the tab key to move your cursor - do not use the return key.



Note: Before completing this form consult your local Conservation Commission regarding any municipal bylaw or ordinance.

Regulatory Features of All Coastal and Inland Ecological Restoration Limited Projects

- (a) <u>May result in the temporary or permanent loss of/or conversion of Resource Area</u>: An Ecological Restoration Limited Project that meets the requirements of 310 CMR 10.24(8) may result in the temporary or permanent loss of Resource Areas and/or the conversion of one Resource Area to another when such loss is necessary to the achievement of the project's ecological restoration goals.
- (b) Exemption from wildlife habitat evaluation: A NOI for an Ecological Restoration Limited Project that meets the minimum requirements for Ecological Restoration Projects and for a MassDEP Combined Application outlined in 310 CMR 10.12(1) and (2) is exempt from providing a wildlife habitat evaluation (310 CMR 10.60).
- (c) The following are considerations for applicants filing an Ecological Restoration Limited Project NOI and for the issuing authority approving a project as an Ecological Restoration Limited Project:
 - M The condition of existing and historic Resource Areas proposed for restoration.
 - Evidence of the extent and severity of the impairment(s) that reduce the capacity of the Resource Areas to protect and sustain the interests identified in M.G.L. c. 131, § 40.
 - The magnitude and significance of the benefits of the Ecological Restoration Project in improving the capacity of the affected Resource Areas to protect and sustain the other interests identified in M.G.L. c. 131, § 40.
 - The magnitude and significance of the impacts of the Ecological Restoration Project on existing Resource Areas that may be modified, converted and/or lost and the interests for which said Resource Areas are presumed significant in 310 CMR 10.00, and the extent to which the project will:
 - a. avoid adverse impacts to Resource Areas and the interests identified in M.G.L. c. 131, § 40, that can be avoided without impeding the achievement of the project's ecological restoration goals.
 - b. minimize adverse impacts to Resource Areas and the interests identified in M.G.L. c. 131, § 40, that are necessary to the achievement of the project's ecological restoration goals.
 - c. utilize best management practices such as erosion and siltation controls and proper construction sequencing to avoid and minimize adverse construction impacts to resource areas and the interests identified in M.G.L. c. 131, § 40.



Appendix A: Ecological Restoration Limited

MassDEP File Number

Document Transaction Number

Franklin City/Town

Massachusetts Wetlands Protection Act M.G.L. c. 131, §40

WPA Form 3 – Notice of Intent

Eligibility Criteria - Coastal Ecological Restoration Limited Projects (310 CMR 10.24(8))

Complete this Eligibility Criteria Checklist *before* filling out a Notice of Intent Application to determine if your project qualifies as a Coastal Ecological Restoration Limited Project. (310 CMR 10.24(8)) Sign the Eligibility Certification at the end of Appendix A, and attach the checklist with supporting documentation and the Eligibility Certification to your Notice of Intent Application.

General Eligibility Criteria for All Coastal Ecological Restoration Limited Projects

Notwithstanding the requirements of 310 CMR 10.25 through 10.35, 310 CMR 10.54 through 10.58, and the Wildlife Habitat evaluations in 310 CMR 10.60, the Issuing Authority may issue an Order of Conditions permitting an Ecological Restoration Project listed in 310 CMR 10.24(8)(e) as an Ecological Restoration Limited Project and impose such conditions as will contribute to the interests identified in the WPA M.G.L. provided that the project meets all the requirements in 310 CMR 10.24 (8).

- The project is an Ecological Restoration Project as defined in 310 CMR 10.04 and is a project type listed below [310 CMR 10.24(8)(e)].
- □ Tidal Restoration.

Project Checklists

- □ Shellfish Habitat Restoration.
- □ Other Ecological Restoration Limited Project Type.
- □ The project will further at least one of the WPA (M.G.L. c. 131, § 40) interests identified below.
 - Protection of public or private water supply.
 - Protection of ground water supply.
 - □ Flood control.
 - Storm damage prevention.
 - Prevention of pollution.
 - □ Protection of land containing shellfish.
 - Protection of fisheries.
 - Protection of wildlife habitat.
- □ If the project will impact an area located within estimated habitat which is indicated on the most recent Estimated Habitat Map of State-Listed Rare Wetlands, a NHESP preliminary written determination is attached to the NOI submittal that the project will not have any adverse long-term and short-term effects on specified habitat sites of Rare Species or the project will be carried out in accordance with an approved NHESP habitat management plan.



Provided by MassDEP:

MassDEP File Number

Document Transaction Number

WPA Form 3 – Notice of Intent

Appendix A: Ecological Restoration Limited Project Checklists

Franklin City/Town

Massachusetts Wetlands Protection Act M.G.L. c. 131, §40

Eligibility Criteria - Coastal Ecological Restoration Limited Projects (310 CMR 10.24(8)) (Cont.)

General Eligibility Criteria for All Coastal Ecological Restoration Limited Projects (cont.)

- □ If the project is located in a Coastal Dune or Barrier Beach, the project avoids and minimizes armoring of the Coastal Dune or Barrier Beach to the maximum extent practicable.
- The project complies with all applicable provisions of 310 CMR 10.24(1) through (6) and 310 CMR 10.24(9) and (10).

Additional Eligibility Criteria for Specific Coastal Ecological Restoration Limited Project Types

These additional criteria must be met to qualify as an Ecological Restoration Limited Project to ensure that the restoration and improvement of the natural capacity of a Resource Area to protect and sustain the interests identified in the WPA is **necessary** to achieve the project's ecological restoration goals.

This Ecological Restoration Limited Project application meets the eligibility criteria for Ecological Restoration Limited Project [310 CMR 10.24(8)(a) through (d) and as proposed, furthers at least one of the WPA interests is for the project type identified below.

□ Tidal Restoration Projects

□ A project to restore tidal flow that will not significantly increase flooding or storm damage impacts to the built environment, including without limitation, buildings, wells, septic systems, roads or other man-made structures or infrastructure.

□ Shellfish Habitat Restoration Projects

- The project has received a Special Projects Permit from the Division of Marine Fisheries or, if a municipality, has received a shellfish propagation permit.
- □ The project is made of cultch (e.g., shellfish shells from oyster, surf or ocean clam) or is a structure manufactured specifically for shellfish enhancement (e.g., reef blocks, reef balls, racks, floats, rafts, suspended gear).
- □ Other Ecological Restoration Projects that meet the criteria set forth in 310 CMR 10.24(8)(a) through (d).
 - Restoration, enhancement, or management of Rare Species habitat.
 - Restoration of hydrologic and habitat connectivity.
 - Removal of aquatic nuisance vegetation to impede eutrophication.
 - Thinning or planting of vegetation to improve habitat value.
 - Fill removal and re-grading.
 - □ Riparian corridor re-naturalization.



Appendix A: Ecological Restoration Limited

Provided by MassDEP:

MassDEP File Number

Document Transaction Number

Franklin City/Town

Massachusetts Wetlands Protection Act M.G.L. c. 131, §40

WPA Form 3 – Notice of Intent

Project Checklists

River floodplain re-connection.

Eligibility Criteria - Coastal Ecological Restoration Limited Projects (310 CMR 10.24(8)) (Cont.)

Additional Eligibility Criteria for Specific Coastal Ecological Restoration Limited Project Types

- In-stream habitat enhancement.
- Remediation of historic tidal wetland ditching.
- Eelgrass restoration.
- Invasive species management.
- □ Installation of fish passage structures.
- □ Other.

Describe:

- □ This project involves the construction, repair, replacement or expansion of public or private infrastructure (310 CMR 10.24(9).
 - □ The NOI attachment labeled _____ is an operation and maintenance plan to ensure that the infrastructure will continue to function as designed.
 - □ The operation and maintenance plan will be implemented as a continuing condition in the Orde of Conditions and the Certificate of Compliance.
 - □ This project proposes to replace an existing stream crossing (310 CMR 10.24(10). The crossing complies with the Massachusetts Stream Crossing Standards to the maximum extent practicable with details provided in the NOI. The crossing type:
 - Replaces an existing non-tidal crossing that is part of an Anadromous/Catadromous Fish Run (310 CMR 10.35)
 - □ Replaces an existing tidal crossing that restricts tidal flow. The tidal restriction will be eliminated to the maximum extent practicable.
 - At a minimum, in evaluating the potential to comply with the standards to the maximum extent practicable the following criteria have been consider site constraints in meeting the standard, undesirable effects or risk in meeting the standard, and the environmental benefit of meeting the standard compared to the cost, by evaluating the following:
 - □ The potential for downstream flooding;
 - Upstream and downstream habitat (in-stream habitat, wetlands);
 - Potential for erosion and head-cutting;
 - □ Stream stability;
 - Habitat fragmentation caused by the crossing;
 - □ The amount of stream mileage made accessible by the improvements;



Appendix A: Ecological Restoration Limited

Provided by MassDEP:

MassDEP File Number

Document Transaction Number

Franklin City/Town

Massachusetts Wetlands Protection Act M.G.L. c. 131, §40

□ Storm flow conveyance;

WPA Form 3 – Notice of Intent

Project Checklists

Eligibility Criteria - Coastal Ecological Restoration Limited Projects (310 CMR 10.24(8)) (Cont.)

Additional Eligibility Criteria for Specific Coastal Ecological Restoration Limited Project Types

- Engineering design constraints specific to the crossing;
- Hydrologic constraints specific to the crossing;
- □ Impacts to wetlands that would occur by improving the crossing;
- Potential to affect property and infrastructure; and
- Cost of replacement.

Eligibility Criteria - Inland Ecological Restoration Limited Project (310 CMR 10.53(4))

Complete this Eligibility Criteria Checklist **before** filling out a Notice of Intent Application to determine if your project qualifies as an Inland Ecological Restoration Limited Project. (310 CMR 10.53(4)) Sign the Eligibility Certification at the end of Appendix A, and attach the checklist with supporting documentation and the Eligibility Certification to your Notice of Intent Application.

General Eligibility Criteria for All Inland Ecological Restoration Limited Projects

Notwithstanding the requirements of any other provision of 310 CMR 10.25 through 10.35, 310 CMR 10.54 through 10.58, and 310 CMR 10.60, the Issuing Authority may issue an Order of Conditions permitting an Ecological Restoration Project listed in 310 CMR 10.53(4)(e) as an Ecological Restoration Limited Project and impose such conditions as will contribute to the interests identified in M.G.L. c. 131, § 40, provided that:

The project is an Ecological Restoration Project as defined in 310 CMR 10.04 and is a project type listed below [310 CMR 10.53(4)(e)].

Aquatic Vegetation Management

- Dam Removal
- E Freshwater Stream Crossing Repair and Replacement
- □ Stream Daylighting
- □ Tidal Restoration
- □ Rare Species Habitat Restoration
- □ Restoring Fish Passageways
- Other (describe project

type):



Appendix A: Ecological Restoration Limited

Provided by MassDEP:

MassDEP File Number

Document Transaction Number

Franklin City/Town

Project Checklists Massachusetts Wetlands Protection Act M.G.L. c. 131, §40

WPA Form 3 – Notice of Intent

Eligibility Criteria - Inland Ecological Restoration Limited Project (310 CMR 10.53(4)) (cont.)

General Eligibility Criteria for All Inland Ecological Restoration Limited Projects

- The project will further at least one of the WPA (M.G.L. c. 131, § 40) interests identified below.
 - □ Protection of public or private water supply
 - Protection of ground water supply
 - Flood control
 - □ Storm damage prevention
 - Prevention of pollution
 - Protection of land containing shellfish
 - Protection of fisheries
 - I Protection of wildlife habitat
- □ If the project will impact an area located within estimated habitat which is indicated on the most recent Estimated Habitat Map of State-Listed Rare Wetlands, a NHESP preliminary written determination is attached to the NOI submittal that the project will have no adverse long-term and short-term effects on specified habitat sites of Rare Species or the project will be carried out in accordance with an approved NHESP habitat management plan.
- □ The project will be carried out in accordance with any time of year restrictions or other conditions recommended by the Division of Marine Fisheries for coastal waters and the Division of Fisheries and Wildlife in accordance with 310 CMR 10.11(3).
- □ If the project involves the dredging of 100 cubic yards of sediment or more or dredging of any amount in an Outstanding Resource Water, a Water Quality Certification has been applied for or obtained.
- ☑ The project complies with all applicable provisions of 310 CMR 10.53(1), (2), (7), and (8).



Appendix A: Ecological Restoration Limited

Provided by MassDEP:

MassDEP File Number

Document Transaction Number

Franklin City/Town

Massachusetts Wetlands Protection Act M.G.L. c. 131, §40

WPA Form 3 – Notice of Intent

Eligibility Criteria - Inland Ecological Restoration Limited Project (310 CMR 10.53(4)) (cont.)

Additional Eligibility Criteria for Specific Inland Ecological Restoration Limited Project Types

These additional criteria must be met to qualify as an Ecological Restoration Limited Project to ensure that the restoration and improvement of the natural capacity of a Resource Area to protect and sustain the interests identified in the WPA is **necessary** to achieve the project's ecological restoration goals.

This project application meets the eligibility criteria for Ecological Restoration Limited Project in accordance with [310 CMR 10.53(4)(a) through (d) and as proposed, furthers at least one of the WPA interests is for the project type identified below:

Dam Removal

Project Checklists

- Project is consistent with MassDEP's 2007 Dam Removal Guidance.
- □ Freshwater Stream Crossing Repair and Replacement. The project as proposed and the NOI describes how:
 - Meeting the eligibility criteria set forth in 310 CMR 10.13 would result in significant stream instability or flooding hazard that cannot otherwise be mitigated, and site constraints make it impossible to meet said criteria.
 - □ The project design ensures that the stability of the bank is NOT impaired.
 - □ To the maximum extent practicable, the project provides for the restoration of the stream upstream and downstream of the structure as needed to restore stream continuity and eliminate barriers to aquatic organism movement.
 - The project complies with the requirements of 310 CMR 10.53(7) and (8).

□ Stream Daylighting Projects

- The project meets the eligibility criteria for Ecological Restoration Limited Project [310 CMR 10.53(4)(a) through (d)] and as proposed the NOI describes how the proposed project meets to the maximum extent practicable, consistent with the project's ecological restoration goals, all the performance standards for Bank and Land Under Water Bodies and Waterways.
- The project meets the requirements of 310 CMR 10.12(1) and (2) and a wildlife habitat evaluation is not included in the NOI.

Tidal Restoration Project

Restores tidal flow.



Provided by MassDEP:

MassDEP File Number

Document Transaction Number

Franklin City/Town

Appendix A: Ecological Restoration Limited Project Checklists

WPA Form 3 – Notice of Intent

Massachusetts Wetlands Protection Act M.G.L. c. 131, §40

□ the project, including any proposed flood mitigation measures, will not significantly increase flooding or storm damage to the built environment, including without limitation, buildings, wells, septic systems, roads or other man-made structures or infrastructure.

Eligibility Criteria - Inland Ecological Restoration Limited Project (310 CMR 10.53(4)) (cont.)

- Other Ecological Restoration Projects that meet the criteria set forth in 310 CMR 10.53 (4) (a) through (d).
 - □ Restoration, enhancement, or management of Rare Species habitat.
 - Restoration of hydrologic and habitat connectivity.
 - Removal of aquatic nuisance vegetation to impede eutrophication.
 - Thinning or planting of vegetation to improve habitat value.
 - □ Riparian corridor re-naturalization.
 - River floodplain re-connection.
 - In-stream habitat enhancement.
 - Fill removal and re-grading.
 - □ Flow restoration.
 - □ Installation of fish passage structures.
 - Invasive species management.

□ Other.

Describe:

- □ This project involves the construction, repair, replacement or expansion of public or private infrastructure. (310 CMR 10.53(7))
 - □ The NOI attachment labeled_____ is an operation and maintenance plan to ensure that the infrastructure will continue to function as designed.
 - □ The operation and maintenance plan will be implemented as a continuing condition in the Orde of Conditions and the Certificate of Compliance.
- □ This project replaces an existing stream crossing (310 CMR 10.53(8)). The crossing type:
 - Replaces an existing non-tidal crossing designed to comply with the Massachusetts Stream Crossing Standards to the maximum extent practicable with details provided in the NOI.
 - Replaces an existing tidal crossing that restricts tidal flow. The tidal restriction will be eliminated to the maximum extent practicable.



Appendix A: Ecological Restoration Limited

Provided by MassDEP:

MassDEP File Number

Document Transaction Number

Franklin City/Town

Massachusetts Wetlands Protection Act M.G.L. c. 131, §40

WPA Form 3 – Notice of Intent

Project Checklists

Eligibility Criteria - Inland Ecological Restoration Limited Project (310 CMR 10.53(4)) (cont.)

- At a minimum, in evaluating the potential to comply with the standards to the maximum extent practicable the following criteria have been consider site constraints in meeting the standard, undesirable effects or risk in meeting the standard, and the environmental benefit of meeting the standard compared to the cost, by evaluating the following:
 - □ The potential for downstream flooding;
 - Upstream and downstream habitat (in-stream habitat, wetlands);
 - Potential for erosion and head-cutting;
 - □ Stream stability;
 - Habitat fragmentation caused by the crossing;
 - The amount of stream mileage made accessible by the improvements;
 - □ Storm flow conveyance;
 - Engineering design constraints specific to the crossing;
 - Hydrologic constraints specific to the crossing;
 - Impacts to wetlands that would occur by improving the crossing;
 - Potential to affect property and infrastructure; and
 - □ Cost of replacement.



WPA Form 3 – Notice of Intent Appendix A: Ecological Restoration Limited Project Checklists

Provided by MassDEP:

MassDEP File Number

Document Transaction Number

Franklin City/Town

Massachusetts Wetlands Protection Act M.G.L. c. 131, §40

Required Actions (310 CMR 10.11)

Complete the Required Actions <u>before</u> submitting a Notice of Intent Application for an Ecological Restoration Project and submit a completed copy of this Checklist with the Notice of Intent.

Massachusetts Environmental Policy Act (MEPA) / Environmental Monitor https://www.mass.gov/service-details/the-environmental-monitor

For Ecological Restoration Limited Projects, there are no changes to MEPA requirements.

- Submit written notification at least 14 days prior to the filing of a Notice of Intent (NOI) to the Environmental Monitor for publication. A copy of the written notification is attached and provides at minimum:
 - 😰 A brief description of the proposed project.

b.

- I The anticipated NOI submission date to the conservation commission.
- IThe name and address of the conservation commission that will review the NOL.
- Specific details as to where copies of the NOI may be examined or acquired and where to obtain the date, time, and location of the public hearing.
- □ Massachusetts Endangered Species Act (MESA) /Wetlands Protection Act Review
 - Preliminary Massachusetts Endangered Species Act Review from the Natural Heritage and Endangered Species Program (NHESP) has been met and the written determination is attached.
 - Supplemental Information for Endangered Species Review has been submitted.
 - - a. Within Wetland Resource Percentage/acreage

Area

Percentage/acreage

Area

2. Assessor's Map or right-of-way plan of site

Outside Wetland Resource

3. Deproject plans for entire project site, including wetland resource areas and areas outside of wetlands jurisdiction, showing existing and proposed conditions, existing and proposed tree/vegetation clearing line, and clearly demarcated limits of work.

4. \Box Project description (including description of impacts outside of wetland resource area & buffer zone)



WPA Form 3 – Notice of Intent **Appendix A: Ecological Restoration Limited Project Checklists**

Massachusetts Wetlands Protection Act M.G.L. c. 131, §40

MESA filing fee (fee information available at 6.

Provided by MassDEP:

MassDEP File Number

Document Transaction Number

Franklin

City/Town

https://www.mass.gov/how-to/how-to-file-for-a-mesa-project-review)

Required Actions (310 CMR 10.11) (cont.)

Make check payable to "Commonwealth of Massachusetts - NHESP" and mail to

NHESP:

Natural Heritage & Endangered Species Program MA Division of Fisheries & Wildlife 1 Rabbit Hill Road Westborough, MA 01581

- 7. Projects altering 10 or more acres of land, also submit:
 - Vegetation cover type map of site a.
 - Project plans showing Priority & Estimated Habitat boundaries b.

OR Check One of the Following:

Project is exempt from MESA review. 1.

Attach applicant letter indicating which MESA exemption applies. (See 321 CMR 10.14, https://www.mass.gov/service-details/ma-endangered-species-act-mesa-overview; the NOI must still be sent to NHESP if the project is within estimated habitat pursuant to 310 CMR 10.37 and 10.59 - see C4 below)

2. Separate MESA review ongoing.

a. NHESP Tracking #

b. Date submitted to NHESP

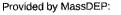
Separate MESA review completed. Include copy of NHESP "no Take" 3. 🗆 determination or valid Conservation & Management Permit with approved plan.

Estimated Habitat Map of State-Listed Rare Wetlands Wildlife

If a portion of the proposed project is located in Estimated Habitat of Rare Wildlife as indicated on the most recent Estimated Habitat Map of State-Listed Rare Wetland Wildlife published by the Natural Heritage and Endangered Species Program (NHESP), complete the portion below. To view habitat maps, see the Massachusetts Natural Heritage Atlas or view the maps electronically at:

https://www.mass.gov/guides/masswildlife-publications#-massachusetts-natural-heritage-atlas-

- A preliminary written determination from Natural Heritage and Endangered Species Program (NHESP) must be obtained indicating that:
 - Project will NOT have long- or short-term adverse effect on the actual Resource Area located within estimated habitat indicated on the most recent Estimated Habitat Map of State-Listed Rare Wetlands Wildlife published by NHESP.
 - Project will have long- or short-term adverse effect on the actual Resource Area located within estimated habitat indicated on the most recent Estimated Habitat Map of



MassDEP File Number



Bureau of Resource Protection - Wetlands WPA Form 3 – Notice of Intent

Massachusetts Department of Environmental Protection

Appendix A: Ecological Restoration Limited

Document Transaction Number

Franklin City/Town

Project Checklists Massachusetts Wetlands Protection Act M.G.L. c. 131, §40

State-Listed Rare Wetlands Wildlife published by NHESP. A copy of NHESP's written preliminary determination in accordance with 310 CMR 10.11(2) is attached. This specifies:

Date _____

of the map:

Required Actions (310 CMR 10.11) (cont.)

- □ If the Rare Species identified is/are likely to continue to be located on or near the project, and if so, whether the Resource Area to be altered is in fact part of the habitat of the Rare Species.
 - That if the project alters Resource Area(s) within the habitat of a Rare Species:
 - The Rare Species is identified;
- NHESP's recommended changes or conditions necessary to ensure that the project will have no short or long term adverse effect on the habitat of the local population of the Rare Species is provided; or
 - An approved NHESP habitat management plan is attached with this Notice of

Intent.

Send the request for a preliminary determination to: Natural Heritage & Endangered Species Program MA Division of Fisheries & Wildlife 1 Rabbit Hill Road Westborough, MA 01581

□ Division of Marine Fisheries

If the project will occur within a coastal waterbody with a restricted Time of Year, [see Appendix B of the Division of Marine Fisheries (DMF) Technical Report TR 47 "Marine Fisheries Time of Year Restrictions (TOYs) for Coastal Alteration Projects" dated April 2011 https://www.nae.usace.army.mil/Portals/74/docs/regulatory/StateGeneralPermits/MA/TR-47.pdf].

- Obtain a DMF written determination stating:
 - The proposed work does NOT require a TOY restriction.
 - □ The proposed work requires a TOY restriction. Specific recommended TOY restriction and recommended conditions on the proposed work is attached.

If the project may affect a diadromous fish run [re: Division of Marine Fisheries (DMF) Technical Reports TR 15 through 18, dated 2004: https://www.mass.gov/service-details/marine_fisheries-technical-reports]

- Obtain a DMF written determination stating:
- The design specifications and operational plan for the project are compatible with the passage requirements of the fish run.



MassDEP File Number

Document Transaction Number

Franklin City/Town

WPA Form 3 – Notice of Intent Appendix A: Ecological Restoration Limited Project Checklists Massachusetts Wetlands Protection Act M.G.L. c. 131, §40

□ The design specifications and operational plan for the project are not compatible with the passage requirements of the fish run.

Required Actions (310 CMR 10.11) (cont.)

Send the request for a written or electronic determination to:

South Shore – Cohasset to Rhode Island border,
and the Cape & Islands:North Shore – Hull to New Hampshire border:Division of Marine Fisheries –
South Coast Field StationDivision of Marine Fisheries –
North Shore Field StationAttn: Environmental Reviewer
836 South Rodney French Blvd.
New Bedford, MA 02744Division of Marine Fisheries –
North Shore Field StationBudder Station
Attn: Environmental Reviewer
Budder State
Division of Marine Fisheries –
South Shore Field StationDivision of Marine Fisheries –
North Shore Field StationAttn: Environmental Reviewer
Budder MA 02744So Emerson Avenue
Gloucester, MA 01930Email: DMF.EnvReview-South@state.ma.usDMF.EnvReview-North@state.ma.us

Division of Fisheries and Wildlife - https://www.mass.gov/orgs/division-of-fisheries-and-wildlife

- □ Projects that involve silt-generating, in-water work that will impact a non-tidal perennial river or stream and the in-water work will not occur between May 1 and August 30.
 - □ Obtain a written determination from the Division of Fisheries and Wildlife (DFW) as to whether the proposed work requires a TOY restriction.
 - The proposed work does NOT require a TOY restriction.
 - □ The proposed work requires a TOY restriction. The DFW determination with TOY restriction and other conditions is attached.

□ MassDEP Water Quality Certification

- Project involves dredging of 100 cubic yards or more in a Resource Area or dredging of any amount in an Outstanding Resource Water (ORW). A copy and proof of the MassDEP Water Quality Certification pursuant to 314 CMR 9.00 is attached to the NOI.
- □ This project is a Combined Permit Application for 401 Dredging and Restoration (BRP WW 26).

MassDEP Wetlands Restriction Order

Is any portion of the site subject to a Wetlands Restriction Order under the Inland Wetlands Restriction Act (M.G.L. c. 131, § 40A) or the Coastal Wetlands Restriction Act (M.G.L. c. 130, § 105)?

🗆 Yes 🗆 No

Department of Conservation and Recreation

Office of Dam Safety

□ For Dam Removal Projects, obtain a written determination from the Department of Conservation and Recreation Office of Dam Safety that the dam is not subject to the jurisdiction of the Office under 302 CMR 10.00, a written determination that the dam removal does not require a permit



WPA Form 3 – Notice of Intent Appendix A: Ecological Restoration Limited Project Checklists

Provided by MassDEP:

MassDEP File Number

Document Transaction Number

Franklin City/Town

Massachusetts Wetlands Protection Act M.G.L. c. 131, §40

under 302 CMR 10.00 or a permit authorizing the dam removal in accordance with 302 CMR 10.00 has been issued.

Required Actions (310 CMR 10.11) (cont.)

Areas of Critical Environmental Concern (ACECs)

Is any portion of the proposed project within an Area of Critical Environmental Concern (ACEC)?

 Yes
 If yes, provide name of ACEC (see instructions to WPA Form 3 or No
 MassDEP Website for ACEC locations).

Name of ACEC

Minimum Required Documents (310 CMR 10.12)

Complete the Required Documents Checklist below and provide supporting materials <u>before</u> submitting a Notice of Intent Application for an Ecological Restoration Project.

This Notice of Intent meets all applicable requirements outlined in for Ecological Restoration Projects in 310 CMR 10.12. Use the checklist below to ensure that all documentation is included with the NOI.

At a minimum, a Notice of Intent for an Ecological Restoration Project shall include the following:

- Description of the project's ecological restoration goals;
- I The location of the Ecological Restoration Project;
- Description of the construction sequence for completing the project;
- □ A map of the Areas Subject to Protection Under M.G.L. c. 131, § 40, that will be temporarily or permanently altered by the project or include habitat for Rare Species, Habitat of Potential Regional and Statewide Importance, eel grass beds, or Shellfish Suitability Areas.
- □ The method for BVW and other resource area boundary delineations (MassDEP BVW Field Data Form(s), Determination of Applicability, Order of Resource Area Delineation, etc.) is attached with documentation methodology.
 - I List the titles and dates for all plans and other materials submitted with this NOI.

Attachments : Project Description and Figures a. Plan Title			
<u>SOLitude Lake Management</u> b. Prepared by	c. Signed and Stamped by		
d. Final Revision Date	e. Scale		
f. Additional Plan or Document Title	g. Date		

Provided by MassDEP:

MassDEP File Number

Document Transaction Number

<u>Franklin</u> City/Town



WPA Form 3 – Notice of Intent Appendix A: Ecological Restoration Limited Project Checklists

Massachusetts Wetlands Protection Act M.G.L. c. 131, §40

- □ If there is more than one property owner, attach a list of these property owners not listed on this form.
- X Attach NOI Wetland Fee Transmittal Form.

Minimum Required Documents (310 CMR 10.12)

- An evaluation of any flood impacts that may affect the built environment, including without limitation, buildings, wells, septic systems, roads or other man-made structures or infrastructure as well as any proposed flood impact mitigation measures;
- $\overline{\mathbf{x}}$ A plan for invasive species prevention and control;
- □ The Natural Heritage and Endangered Species Program written determination in accordance with 310 CMR 10.11(2), if needed;
- Any Time of Year restrictions and/or other conditions recommended by the Division of Marine Fisheries or the Division of Fisheries and Wildlife in accordance with 310 CMR 10.11(3), (4), (5), if needed;
- Proof that notice was published in the Environmental Monitor as required by 310 CMR 10.11(1;
- A certification by the applicant under the penalties of perjury that the project meets the eligibility criteria set forth in 310 CMR 10.13;
- If the Ecological Restoration Project involves the construction, repair, replacement or expansion of infrastructure, an operation and maintenance plan to ensure that the infrastructure will continue to function as designed;
- If the project involves dredging of 100 cubic yards or more or dredging of any amount in an Outstanding Resource Water, a Water Quality Certification issued by the Department pursuant to 314 CMR 9.00;
- If the Ecological Restoration Project involves work on a stream crossing, information sufficient to make the showing required by 310 CMR 10.24(10) for work in a coastal resource area and 310 CMR 10.53(8) for work in an inland resource area; and
- □ If the Ecological Restoration Project involves work on a stream crossing, baseline photo-points that capture longitudinal views of the crossing inlet, the crossing outlet and the upstream and downstream channel beds during low flow conditions. The latitude and longitude coordinates of the photo-points shall be included in the baseline data.
- This project is subject to provisions of the MassDEP Stormwater Management Standards. A copy of the Stormwater Report as required by the Stormwater Management Standards per 310 CMR 10.05(6)(k)-(q) is attached.
- Provide information as the whether the project has the potential to impact private water supply wells including agricultural or aquacultural wells or surface water withdrawal points.



Appendix A: Ecological Restoration Limited

Provided by MassDEP:

MassDEP File Number

03/01/23

Date

Document Transaction Number

Franklin City/Town

Massachusetts Wetlands Protection Act M.G.L. c. 131, §40

WPA Form 3 – Notice of Intent

Certification that the Ecological Restoration Project Meets the Eligibility Criteria

I hereby certify under penalties of perjury that the Ecological Restoration Project Notice of Intent application does not meet the Eligibility criteria for an Ecological Restoration Order of Conditions set forth in 310 CMR 10.13, but does meet the Eligibility Criteria for a Ecological Restoration Limited Project set forth in 10.24(8) or 10.53(4) whichever is applicable. I certify that I am familiar with the information contained in the application, and that to the best of my knowledge and belief such information is true, complete, and accurate. I further certify that I possess the authority to undertake the proposed activities.

Paul Lanaley Paul Langley (Mar 1, 2023 11:46 EST)

Project Checklists

Signature of Applicant or Authorized Agent

Paul Langley

Printed Name of Applicant or Authorized Agent

The certification must be signed by the applicant; however, it may be signed by a duly authorized agent (named in Item 2) if this form is accompanied by a statement by the applicant designating the agent and agreeing to furnish upon request, supplemental information in support of the application.



Massachusetts Department of Environmental Protection Bureau of Resource Protection - Wetlands NOI Wetland Fee Transmittal Form

Massachusetts Wetlands Protection Act M.G.L. c. 131, §40

Important: When filling out forms on the computer, use only the tab key to move your cursor - do not use the return key.

1.

2.

3.



A. Applicant Information

Location of Project:			
Spruce Pond		Franklin	
a. Street Address		b. City/Town	
c. Check number		d. Fee amount	
Applicant Mailing Ad	dress:		
Paul	1. S. Martinia	Langley	
a. First Name		b. Last Name	
Spruce Pond Village As	ssociation		
c. Organization			
<u>101 Highbank Rd</u> d. Mailing Address			····
Franklin		МА	02038
e. City/Town		f. State	g. Zip Code
508-528-5234		pglcov@comcast.net	
h. Phone Number	i. Fax Number	j. Email Address	
Property Owner (if di	fferent):		
a. First Name		b. Last Name	
c. Organization			
d. Mailing Address			
e. City/Town		f, State	g. Zip Code
h. Phone Number	i. Fax Number	j. Email Address	

To calculate filing fees, refer to the category fee list and examples in the instructions for filling out WPA Form 3 (Notice of Intent).

B. Fees

Fee should be calculated using the following process & worksheet. *Please see Instructions before filling out worksheet.*

Step 1/Type of Activity: Describe each type of activity that will occur in wetland resource area and buffer zone.

Step 2/Number of Activities: Identify the number of each type of activity.

Step 3/Individual Activity Fee: Identify each activity fee from the six project categories listed in the instructions.

Step 4/Subtotal Activity Fee: Multiply the number of activities (identified in Step 2) times the fee per category (identified in Step 3) to reach a subtotal fee amount. Note: If any of these activities are in a Riverfront Area in addition to another Resource Area or the Buffer Zone, the fee per activity should be multiplied by 1.5 and then added to the subtotal amount.

Step 5/Total Project Fee: Determine the total project fee by adding the subtotal amounts from Step 4.

Step 6/Fee Payments: To calculate the state share of the fee, divide the total fee in half and subtract \$12.50. To calculate the city/town share of the fee, divide the total fee in half and add \$12.50.



Massachusetts Department of Environmental Protection Bureau of Resource Protection - Wetlands **NOI Wetland Fee Transmittal Form** Massachusetts Wetlands Protection Act M.G.L. c. 131, §40

B. Fees (continued)

Step 1/Type of Activity	Step 2/Number of Activities	Step 3/Individual Activity Fee	Step 4/Subtotal Activity Fee
Category 2e	1		\$500
	Step 5/To	otal Project Fee:	\$500
	Step 6/	Fee Payments:	
	Total	Project Fee:	\$500 a. Total Fee from Step 5
	State share	of filing Fee:	\$237.50 b. 1/2 Total Fee less \$ 12.50
	City/Town share	e of filling Fee:	\$262.50 c. 1/2 Total Fee plus \$12.50

C. Submittal Requirements

a.) Complete pages 1 and 2 and send with a check or money order for the state share of the fee, payable to the Commonwealth of Massachusetts.

Department of Environmental Protection Box 4062 Boston, MA 02211

b.) To the Conservation Commission: Send the Notice of Intent or Abbreviated Notice of Intent; a copy of this form; and the city/town fee payment.

To MassDEP Regional Office (see Instructions): Send a copy of the Notice of Intent or Abbreviated Notice of Intent; a **copy** of this form; and a **copy** of the state fee payment. (E-filers of Notices of Intent may submit these electronically.)

ATTACHMENT A

Franklin Conservation Commission Forms

- 1. Property Access Signature Form
- 2. Application Process Signature Form
- 3. Resource Area Impact Summary Form
- 4. Local Filing Fee Calculation Worksheet

Town of Franklin Conservation Commission

LOCAL FILING FEE CALCULATION WORKSHEET

1. NOTICE OF INTENT (NOI)

1.1.	New Individual Single Family Home (SFH) This includes all projects associated with a SFH	\$200.00	
1.2.	Work Associated with Existing Residential Pre- Above-ground pools, fences or other incidental pro- involving land disturbance that are not covered by	\$50.00 jects	
1.3.	Control of Nuisance Vegetation This category shall not apply to any non-natural deposition of material e.g. vegetative debris	\$50.00	<u>\$50.00</u>
1.4.	Subdivisions		
	Base Fee Infrastructure in Buffer Zone or Resource Area	\$600.00	Roads
	linear feet x \$2.00 = *Drainage Structures X \$10 Wetland Resource Area Disturbedsquar		
	(If single family homes are proposed as part of a su application, for each house in jurisdiction, individua		apply.)
1.5.	Multifamily Dwellings, including Condominium	Units:	

___MFDU x \$100.00_____

1.6. Commercial/Industrial

	Base Fee Infrastructure in Buffer Zone or Resource Area	\$600.00	
			Roads
	linear feet x \$2.00 = *Drainage Structures X \$10.0 Wetland Resource Area Disturbed square f Buildings X \$125 All Accessory Improvements	eet x \$0.50	= = =
2.	REQUEST FOR DETERMINATION (RDA)		\$100.00
3.	MINOR BUFFER ZONE ACTIVITY (MBZA)		\$50.00
4.	ABBREVIATED NOTICE OF RESOURCE AREA DETERMINATION (ANRAD) \$0.50/foot/resource area: =		
5.	OTHER PERMITS/SERVICES		
	Order of Conditions Extension Certificate of Compliance Request Certificate Re-Inspection Status Letter for Financial Institution Permit Amendment	\$50.00 \$50.00 \$50.00 \$100.00 \$100.00	
6.	FILING FEE CALCULATION		
	Town Share of State Fees (See NOI Wetland Fee Transmittal Forr	<u>\$ 26</u>	<u>2.50</u>
	Local Filing Fee Calculated Above TOTAL Due Town of Franklin (Check No.1)	\$\$	
	State Share of Filing Fee (See NOI Wetland Fee Transmittal Form) TOTAL Due DEP (Check No. 2)	<u>\$ 23</u>	<u>7.50</u>
7.	ADVERTISING FEE (Check No. 3)		TBD

The fee will be the exact amount the newspaper charges for that specific advertisement. Once the advertisement is placed with the paper, by the Conservation Commission, the applicant will be notified of the cost and will be expected to submit a check for that exact amount, payable to the Town of Franklin, to the Conservation Department prior to the first hearing.

*Drainage structures: catch basins, manholes, leaching basins, gutter inlet or any other man-made structure (other than a pipe) for purposes of controlling drainage.

Town of Franklin Conservation Commission

RESOURCE AREA IMPACT SUMMARY FORM

The Franklin Wetlands Protection Bylaw Franklin Town Code Section 181

Resource Area	Alteration Proposed	Mitigation Proposed
Bordering Vegetated Wetland		
(SF) Bank (LF)		
Land Under Water Bodies (SF)	1,306,800 Sq-ft	0 Sq-ft
Isolated Wetland (SF)		
Vernal Pool (SF)		
Buffer Zone (SF)		
Riverfront (SF)		
100-Year Floodplain (CF)		
(SF) = Square Feet (LF) = Linear Feet (CF) = Cubic Feet Flood Storage		

ATTACHMENT B

SPRUCE POND

1.0 Introduction

The "Applicant", the Spruce Pond Village Association, is seeking approval to continue an Aquatic Management Program at Spruce Pond. The ongoing objective of the management program is to 1) control the growth of nuisance and non-native aquatic plant species, in particular, variable watermilfoil (Myriophyllum heterophyllum) and purple loosestrife (Lythrum salicaria), and nuisance filamentous algae, 2) to improve and maintain open water habitat, maintain water quality, promote growth of less pervasive native plant species, and 3) to provide safe recreational access to the pond. Based on the type, distribution, and density of vegetation within Spruce Pond, it has been concluded the restoration goals of the Applicant can best be achieved through regular monitoring and the prudent use of USEPA/MA DAR registered herbicides and algaecides.

The proposed project has been filed as an Ecological Restoration Limited Project under 310 CMR 10.53(4) and will protect the interest of the Wetland Protection Act by controlling a nuisance species, improving fish habitat, improving water quality and slowing lake eutrophication.

2.0 Site Description:

Spruce Pond is a 5.25-acre waterbody with two basins separated by Quince Island Road. The larger portion of the pond is 4.75-acres, while the smaller section is 0.5-acres. The southern portion wraps around the southern end of the property. The pond's watershed is small with the main source of water being from surficial runoff from the immediate area, supplemented by a small brook that runs through undeveloped land to the south of the pond.

The entirety of the pond would be considered a littoral area, where sunlight penetrates through the water to the sediment and can support dense aquatic macrophyte growth. The pond's outlet structure is located adjacent to King Street. Outflow from the pond continues north until it enters the Beaver Pond wetlands. The shoreline of Spruce Pond Is used for fishing, irrigation, and passive wildlife viewing and the area around that supports moderate to extensive residential development.

The proposed management program is a continuation of the previously approved Order of Conditions (DEP #159-1193) and will continue the objectives of controlling invasive growth, while seeking to improve the biologic function of the waterbody. Details on the plant growth can be found in the next section.

The following observations were made during multiple surveys and site visits at the pond: During the growing season, sparse to moderate variable watermilfoil patches grow throughout both the larger and smaller basins. Benthic filamentous algae was observed growing primarily along the shoreline and on the milfoil patches. Established patches of white and yellow water lilies (Nymphaea odorafa & Nuphar variagafa) grow along the shoreline adjacent to King Street in the No-Management Area; smaller patches of waterlilies were also encountered within the Management Area. Purple loosestrife was observed scattered intermittently around the shoreline on the rip-rap of the bank. If unmanaged, dense growth of vegetation can degrade water quality, fish/wildlife habitat, and reduce recreational access to the pond.

Based on the goals of the Applicant, a management program focusing on regular monitoring and chemical treatment with USEPA/MA DAR approved herbicides and algaecides is proposed to

control the non-native and nuisance plant and algae species to maintain open water conditions and maintain desirable water quality.

3.0 Proposed Management Program

Multiple-year (5-year) approval is requested for the reimplementation of the successful Aquatic Management Program at Spruce Pond. The continued goal of the management program is to control growth of variable watermilfoil and other nuisance aquatic plant and algae species, to improve and maintain open water habitat, promote the growth of less pervasive native plant species, and provide safe recreational access to the pond through an integrated management program. This management program has been developed to be compatible with the goals of Applicant keeping in mind the regulatory responsibilities of the Franklin Conservation Commission and MA DEP.

As with any dynamic system, the ability to change and modify the management program is paramount to its success. The primary objective of the management program is to continue controlling variable watermilfoil growth. The other objectives - improving water quality and maintaining open water habitat- can be achieved through regular monitoring supplemented by the prudent use of USEP A/ MA DAR registered aquatic herbicides and algaecides. Specifically, we are requesting approval for use of diquat (trade name: Tribune) and glyphosate (Aqua Pro) herbicides, and copper-based algaecides. Additionally, we are seeking conditional approval for fluridone (Sonar), should conditions within the waterbody require different management techniques.

The proposed herbicides and algaecides specifically affect the target species to be controlled and have a negligible effect on the non-target species and wildlife when applied in accordance with the label directions. All chemicals are applied at or below suggested does according to the product label. All doses are based on plant types and densities, so that a minimum amount of the chemicals will be introduced into the waterbody.

Additionally, we anticipate managing the **vegetation** that has established itself at the outlet structure along King Street. This vegetation was able to establish itself on areas of the shoreline that were exposed due to lower water levels the past couple years. Currently, the growth, in conjunction with leaves and branches from around the pond, is impeding water from leaving the pond, causing higher water levels in the pond. We propose to manage this vegetation with foliar treatment of glyphosate herbicide followed by manual cutting of the vegetation to allow the outlet structure to function as intended.

No significant alteration to the wetland resource areas will occur as a result of the proposed pond management program; instead, the resource areas will be enhanced by controlling a non-native, invasive aquatic plant species, dense native vegetation, and improving water quality. 5.2 Proposed Products and Management Techniques

Details on Proposed Treatment Chemicals

Diquat (Tribune® - EPA # 100-1091 or equivalent)

Tribune (diquat) is an effective herbicide for partial-pond treatments due to its rapid mode of action and short herbicide concentration-exposure-time requirements. Even though diquat is

considered to be a contact herbicide, longer term control may be seen as plants' root crowns will not be allowed to develop. The USEPA/MA registered herbicide diquat dibromide will be applied to the area at or below the permissible label dose. Tribune is a widely used herbicide, applied to greater than 500 lakes and ponds each year throughout the northeast, to control nuisance submersed aquatic plants. Diquat would be applied to control milfoil, curly-leaf pondweed and other nuisance submersed plants at the application rate of 1 .0- 2.0 gal/acre, if necessary.

Temporary water use restrictions for diquat are as follows: 1) No drinking or cooking for 3 days. 2) No irrigation of turf for 3 days and of food crops for 5 days, and 3) No livestock watering for 1 day. There are no restrictions on swimming, boating, or fishing, but prudent herbicide/algaecide management dictates that we should close the pond on the day of treatment. The shoreline of the pond will be posted with signs warning of these temporary water use restrictions, prior to treatment.

Diquat is translocated to some extent within the plant. Its rapid action tends to disrupt the leaf cuticle of plants and acts by interfering with photosynthesis. Upon contact with the soil, it is adsorbed immediately and thereby biologically inactivated. Residual levels of diquat in treated water declines rapidly and their reduction is due to the uptake by the targeted vegetation and adsorption to suspended soil particles in the water or on the bottom mud. Photochemical degradation accounts for some loss under conditions of high sunlight and clear waters.

Impacts Specific to the Wetlands Protection Act using Diquat

- Protection of public and private water resources Benefit (water quality improvement)
- Protection of groundwater supply Neutral no interaction as diquat is absorbed to soil particles
- Flood control Neutral (no significant interaction)
- Storm damage prevention Neutral (no significant interaction)
- Prevention of pollution Generally neutral (no significant interaction), but could be a detriment if plant die-off causes low oxygen at the bottom of the lake
- Protection of land containing shellfish Generally neutral (no significant interaction), but reduced algae might reduce food resources for shellfish, and direct toxicity is possible under unusual circumstances
- Protection of fisheries Possible benefit (habitat enhancement) and possible detriment (food source alteration, loss of cover)
- Protection of wildlife habitat Possible benefit (habitat enhancement) and possible detriment (food source alteration, loss of cover)

Glyphosate (Aqua Pro® - EPA # 62719-324-67690, Rodeo - EPA # 62719-324 or equivalent)

Glyphosate is used to control waterlilies, watershield and emergent plants such as purple loosestrife and common reed. It is typically applied in August/September for control of emergent species. Glyphosate would be applied at the recommended Federal/State concentration of 3 quarts/acre. There are no water use restrictions associated with the use of glyphosate other than use in the vicinity of potable water intakes, but prudent practice calls for restriction of water usage on the day of treatment as an additional safeguard. These restrictions are consistent with good pesticide practice and Massachusetts guidelines for aquatic treatments.

Glyphosate is a systemic herbicide and is foliar active. This means the herbicide is active only on contact with the plant. It has no activity in surrounding soil or water. The chemical is applied to

the leaves of the target plant and is translocated down into the rhizomes or roots of the plant. Glyphosate is absorbed by plant foliage and moves throughout plant tissues. Once inside the plant, the active ingredient in glyphosate interrupts the plant's ability to produce a protein it needs to live. The protein that glyphosate targets is found only in plants. It does not exist in humans, wildlife or fish. Glyphosate binds tightly to most types of soil particles and is unavailable for root uptake. There is low potential for leaching or contamination of groundwater with glyphosate herbicide. Microorganisms in the soil and water break down into its natural components. Impacts Specific to the Wetlands Protection Act using Glyphosate4

- Protection of public and private water supply Protection of public and private water supply Detriment (prohibition within one quarter mile of surface drinking water supplies due to toxicity), but generally neutral where allowed
- Protection of groundwater supply Neutral (no interaction)
- Flood control Neutral (no significant interaction)
- Storm damage prevention Neutral (no significant interaction)
- Prevention of pollution Generally neutral (no significant interaction), but could be a detriment if plant die-off causes low oxygen at the bottom of the lake
- Protection of land containing shellfish Neutral (no significant interaction)
- Protection of fisheries Possible benefit (habitat enhancement) and possible detriment (food source alteration, loss of cover)
- Protection of wildlife habitat Possible benefit (habitat enhancement) and possible detriment (food source alteration, loss of cover)

Algaecides (Captain - EPA# 67690-9, SeClear - EPA# 67690-SS, GreenClean PRO - EPA #70299-15, or equivalent)

Approval for the use of a copper or peroxide based algaecide is requested in the event that nuisance algae conditions develop within the pond, warranting treatment.

Copper based algaecides (i.e. CuSO4, Captain, SeClear) are widely used and are applied to lakes and ponds throughout North America to control nuisance filamentous and microscopic algae. There are no water use restrictions associated with copper-based algaecides and SOLitude treats several direct, potable (drinking) water reservoirs and a number of recreation waterbodies in the Commonwealth with these algaecides, on a yearly basis. The concentrated liquid algaecides are first diluted with pond water and are then sprayed throughout the pond area. The application rate is generally 0.2 ppm or less for algae control. If applied, treatment will not exceed 50% of the pond volume.

Peroxide based algaecides (e.i. GreenClean PRO, GreenClean Liquid) are a recent addition to algae management. Similar to copper algaecides, there are no water use restrictions. The concentrated products are diluted with pond water and then sprayed evenly throughout the treatment area. The application rate is 0.5 - 1.5 gallons per acre-foot for algae control. If applied, treatment will not exceed 50% of the pond volume.

Impacts Specific to the Wetlands Protection Act using Copper5 and Peroxide algaecides

- Protection of public and private water supply Benefit (used to control algae)
- Protection of groundwater supply Neutral (no significant interaction)
- Flood control Neutral (no significant interaction)

- Storm damage prevention Neutral (no significant interaction)
- Prevention of pollution Generally neutral (no significant interaction), but could be a detriment if algae/plant die-off causes low oxygen at the bottom of the lake or causes release of taste and odor compounds or toxins
- Protection of land containing shellfish Generally neutral (no significant interaction), but reduced algae might reduce food resources for shellfish, and direct toxicity is possible under unusual circumstances.
- Protection of fisheries Possible benefit (habitat enhancement) and possible detriment (food source alteration, direct toxicity).
- Protection of wildlife habitat Possible benefit (habitat enhancement) and possible detriment (food source alteration, direct toxicity).

Fluridone (Sonar® - EPA# 67690-4 or equivalent)

Fluridone is a systemic herbicide that offers long-term control on invasive and nuisance aquatic vegetation. This herbicide hinders the ability of susceptible plants to produce carotene which protects chlorophyll from photodegradation, which results in mortality and subsequent long-term control of the targeted species (i.e., directly impacts the standing population and prevents future spread). This process is known as chlorosis and may be observed visually as the plant begins to lose its green color and take on a white or pink shade. Fluridone requires an extended contact time (45-60 days), so it has historically been used for low-dose, whole-pond treatments where dilution and contact time are more predictable, however, new granular formulations do allow for more effective spot-treatment.

Fluridone, when applied at recommended dosages, is generally viewed as having one of the most environmentally friendly toxicology profiles of all products currently on the market. In fact, the US EPA has approved a limit of 150 ppb to be allowed in water used for drinking. Ideally, fluridone treatments are initiated early in the growing season when target vegetation is low or starting emergence. Presently, liquid and granular formations of this herbicide are available and included under this management plan. For aqueous applications, this chemical will be placed into an onboard mixing tank, mixed with pond water and evenly distributed throughout the surface of the treatment area via boat. This herbicide will be injected under the water surface through trailing hoses, minimizing the chance of chemical drift and assuring accurate placement of over the target species. For granular applications, the herbicide will be placed into a Heard spreader mounted to the bow of the treatment vessel and evenly distributed over the surface of the treatment area.

Fluridone water use restrictions include no application within one-quarter mile of a potable water intake and no use of treated water for irrigation purposes within 30 days of application. Although there are no restrictions on swimming, boating or fishing, prudent use suggests that we close the pond on the day of treatment. The shoreline of the pond will be posted with signs warning of these temporary water uses restrictions, prior to treatment. impacts Specific to the Wetlands Protection Act using Fluridone6

- Protection of public and private water supply Generally neutral, but may have detriment at high doses (prohibition within 0.25-mi. of drinking water intakes at doses >20 ppb)
- Protection of groundwater supply Generally neutral (no significant interaction)
- Storm damage prevention Neutral (no significant interaction)
- Prevention of pollution Generally neutral (no significant interaction)

- Protection of land containing shellfish Generally neutral (no significant interaction)
- Protection of fisheries Possible benefit (habitat enhancement) and possible detriment (food source alteration, loss of cover)

Protection of wildlife habitat - Possible benefit (habitat enhancement) and possible detriment (food source alteration, loss of cover)

Proper herbicide application allows for targeted plant control without posing an unreasonable adverse risk to non-target species and wildlife. Written approval from the Commission will be sought should alternate products be considered in future years. All products proposed for use will be registered for aquatic use in Massachusetts.

Management Technique Descriptions

Detailed information on all the approaches proposed in this NOi can be found at the Massachusetts Department of Conservation and Recreation, Lakes and Ponds Program website. There are links under the Publications tab to the "Generic Environmental Impact Report for Eutrophication and Lake Management in Massachusetts" and the "Practical Guide to Lake Management in Massachusetts."

Monitoring

Regular inspections will be conducted in order to assess the growth phase of the target plant species and overall pond conditions. Post-management inspections will be conducted in order to assess the efficacy of the management efforts and any impacts on non-target species so future applications can be properly adjusted to minimize non-target impacts. Year-End Reports documenting our annual management efforts, observed conditions, management efficacy, and future recommendations can be provided to the Commission.

4.0 Alternatives Analysis

Alternatives to the proposed Aquatic Plant Management Plan were considered. SOLitude evaluated all available strategies for management of Spruce Pond. Findings and recommendations are based on direct experience and discussions found in the Eutrophication and Aquatic Plant Management in Massachusetts Final Generic Environmental Impact Review (FGEIR, EOEA 2004).

Bottom Weed Barriers: Not Recommended

Physical controls, such as the use of bottom weed barriers (i.e. Aquatic Weed Net or Palco) can be effective for small dense patches of nuisance vegetation, but are not cost effective or feasible for large areas. Weed barriers are expensive to install and maintain at -\$1.75/ft2 (material & installation). Semi-annual maintenance to retrieve, clean and re-deploy the barriers would be expensive and time consuming. Additionally, covering expansive areas of the pond bottom may also have detrimental impacts on invertebrates or other types of wildlife.

Harvesting: Not Recommended

Harvesting of variable watermilfoil is not recommended because its ability to reproduce through vegetative fragmentation, leading to increased spread into previously un-infested areas or further intensifying growth rates. Additionally, harvesting would be costly and at best would only provide a season of relief from the native vegetation growth with no guarantee of success. The

disruption and nontarget impacts would be more significant than with spot-treatments using aquatic herbicides.

5.0 Compliance

Massachusetts Wetlands Protection Act:

The objective of this project is to manage nuisance vegetation and algae growth. Managing densities of native species will typically not adversely affect wildlife habitat and will not negatively impact other interests of the Massachusetts Wetlands Protection Act. No significant alteration to wetland resources areas will occur as a result of the proposed management program; instead the resource areas will be enhanced by controlling the nuisance plant and algae growth within the pond.

The proposed management activities are consistent with the guidelines in the following documents:

- Final Generic Environmental Impact Report: Eutrophication and Aquatic Plant Management in Massachusetts (June 2004)
- Guidance for Aquatic Plant Management in Lakes and Ponds: As it Relates to the Wetlands Protection Act (April 2004 DEP Policy/SOP/Guideline #RP/DWM/WW/G04-1)
- The Practical Guide to Lake Management in Massachusetts (2004)

DEP License To Apply Chemicals:

All chemical applications will be performed by Certified Applicators. The USEPA/MA registered aquatic herbicides will be applied at recommended label rates, in accordance with the "Order of Conditions" and DEP "License to Apply Chemicals" permits (BRP WM04). Prior to treatment, the shoreline will be posted with signs warning of all temporary water use restrictions. A site specific "License to Apply Chemicals" for the proposed treatment will be filed with Massachusetts DEP, Office of Watershed Management.

Massachusetts Environmental Policy Act:

The strategies proposed in this NOI are options approved under the Massachusetts Environmental Protection Act (MEPA) process that was approved in 2004 with the issuance of the FGEIR and the Practical Guide to Lake and Pond Management in Massachusetts. These approaches do not require individual MEPA review.

Massachusetts Endangered Species Act:

According to the most recent Natural Heritage maps provided by MA GIS (Attachment X - Figure ZZ), Spruce Pond is not located within an area designated as Priority Habitats of Rare Species as determined by the Massachusetts Natural Heritage & Endangered Species Program (NHESP). A formal review by NHESP is not required.

6.0 Impacts of the Proposed Management Plan Specific to the Wetlands Protection Act:

Protection of public and private water supply – Spruce Pond is not used directly as a drinking water supply. Aquatic herbicide treatment at the pond will not have any adverse impacts on the public or private water supply, when used in accordance with the project label and conditions of the MA DEP License to Apply Chemicals.

Protection of groundwater supply – According to available studies, there is no reason to believe that the groundwater supply will be adversely impacted by the proposed management strategies, specifically the application of the chemicals at the proposed rates to Spruce Pond, when used in accordance with the product labels. Contamination of groundwater by aquatic herbicides is limited by their low rate of application, rapid rate of degradation for the chemicals, and uptake by target plants. SŌLitude's State licensed applicators take all necessary precautions when mixing and disposing of all chemical containers.

Flood control and storm damage prevention – No construction, dredging or alterations of the existing floodplain and storm damage prevention characteristics of the pond are proposed. However, in some instances, abundant and excessive aquatic plant growth can contribute to high water and flooding. Most commonly this occurs in the vicinity of waterbody outlets or water conveyance channels and structures. The unmanaged, annual growth and decomposition of abundant plant growth is also known to increase sediment deposition at an accelerated rate. Therefore, the proposed management approaches may increase the capacity of the resource area over the long-term to provide flood protection.

Prevention of pollution – No degradation of water quality or increased pollution is expected by the proposed management approaches. The proposed herbicides are relatively slow-acting in controlling the nuisance vegetation. This results in a slow release of nutrients from the decaying plants, reducing the potential for increases in nutrients that can cause algae blooms. Removal of the excessive growth of aquatic vegetation will contribute to improved water circulation and a reduction in the potential for anoxic conditions. The post-treatment decrease in plant biomass will help to decrease the rate of eutrophication currently caused by the decomposing of excessive plant material.

Protection of fisheries and shellfisheries – Contiguous, dense beds of aquatic vegetation provide poor habitat for most species of fish. Dense plant cover frequently results in significant diurnal fluctuations in dissolved oxygen as well as oxygen depletion during certain times of the year. While temporary effects on some desirable submersed and floating-leafed species may occur following the application of an aquatic herbicide, non-target plants typically rebound quickly. Shoreline emergent plants will not be impacted following the use of aquatic herbicides.

Protection of wildlife and wildlife habitat – In general, excessive and abundant plant growth, especially non-native plants, provides poor wildlife habitat for fish and other wildlife. The proposed management plan is expected to help prevent further degradation of the waterbody through excessive weed growth and improve the wildlife habitat value of the pond in the long-term. Maintaining a balance of open water and vegetated areas is intended.

ATTACHMENT C

<u>To</u>: The Environmental Monitor <u>From</u>: SŌLitude Lake Management <u>Date</u>: March 14th, 2023 <u>Re</u>: Notification of filing an NOI for Spruce Pond <u>Anticipated date of submission</u>: March 16th, 2023

The proposed project is seeking approval to initiate an Aquatic Management Program at Spruce Pond in Franklin, MA. USEPA/State registered herbicides will be applied/used to manage invasive/and or non native aquatic vegetation to protect the interests of the Wetlands Protection Act by impeding eutrophication and improving habitat value.

<u>Reviewing Conservation Commission(s)</u>:

Franklin Conservation Commission 355 East Central Street,

Franklin, MA 02038

Copies of the NOI may be examined or acquired from the Conservation Commission, or by contacting the applicant's representative, SŌLitude Lake Management, at info@solitudelake.com, or 508-865-1000, Monday - Friday between 9AM and 4PM.

See Conservation Commission website for the meeting schedule for exact dates and agendas.

Town of Franklin Conservation Commission

AFFIDAVIT OF SERVICE

Under the Massachusetts Wetlands Protection Act

(To be submitted to the Massachusetts Department of Environmental Protection and the Franklin Conservation Commission when filing a Notice of Intent)

I, Mary Nickerson hereby certify under the pains and penalties of perjury that on March 14th, 2023, I gave Notification to Abutters in compliance with second paragraph of Massachusetts General Laws Chapter 131, Section 40 in connection with the following matter:

A Notice of Intent filed under the Massachusetts Wetlands Protection Act by SOLitude Lake Management with the Franklin Conservation Commission on March 15th, 2023 for property located on Spruce Pond in Franklin, MA.

The Notification to Abutters form and list of the abutters to whom it was given and their addresses are attached to the Affidavit of Service.

uy Auchinan

3/15/2023

Town of Franklin Conservation Commission

NOTIFICATION TO ABUTTERS

Under the Massachusetts Wetlands Protection Act And The Franklin Wetlands Protection Bylaw

In accordance with the second paragraph of Massachusetts General Laws Chapter 131, Section 40, you are hereby notified of the following proposed project:

SOLitude Lake Managementhas filed a Notice of Intent with the FranklinConservation Commission for theSpruce Pond Village AssociationonMarch 14th, 2023, under the Wetlands Protection Act (M.G.L c.131§40).

Copies of the Notice of Intent may be examined during regular office hours at SOLitude Lake Management at 590 Lake Street, Shrewsbury, MA 01545

Copies may also be examined by contacting the Franklin Conservation Department located at 355 East Central Street, Franklin, MA, (508) 520-4929.

Notice of the public hearing including the date, time, and place will be published at least five (5) days in advance in the Milford Daily News.

Notice of the public hearing including the date, time, and place will be posted in the Franklin Town Hall at least forty eight (48) hours in advance of the public hearing.

The public hearing will be held on Thursday, March 23rd

20<u>23</u>, at <u>7:00p</u> pm at the Town Council Chambers, located on the Second Floor of the Municipal Building on 355 East Central Street. The meeting is also available via Zoom, and can be accessed through the Conservation Commission agenda for that night, which will be posted on the Town's website 48 hours prior to the meeting. Please call the Conservation Department at (508) 520-4929 if you have any questions.

You may also contact the Massachusetts Department of Environmental Protection, Central Regional Office, Worcester, MA at (508) 792-7650.



Subject Properties:

Subject Propertie	5.		
Parcel Number: CAMA Number: Property Address:	303-045-000 303-045-000-000 1-4 SPRUCE POND RD	Mailing Address:	SPRUCE POND VILLAGE C/O LANGLEY PAUL G 13 SPRUCE POND RD FRANKLIN, MA 02038
Parcel Number: CAMA Number: Property Address:	303-045-000 303-045-000-001 1 SPRUCE POND RD	Mailing Address:	RUSCETTI ROBERT E 1 SPRUCE POND RD FRANKLIN, MA 02038
Parcel Number: CAMA Number: Property Address:	303-045-000 303-045-000-002 2 SPRUCE POND RD	Mailing Address:	KASPER KAZMIER J PO BOX 81 BELLINGHAM, MA 02019
Parcel Number: CAMA Number: Property Address:	303-045-000 303-045-000-003 3 SPRUCE POND RD	Mailing Address:	FEGAN MICHAEL J 3 SPRUCE POND RD FRANKLIN, MA 02038
Parcel Number: CAMA Number: Property Address:	303-045-000 303-045-000-004 4 SPRUCE POND RD	Mailing Address:	KELSO WILLIAM F WILLIAM&JUNE KELSO REVOC TRUST 4 SPRUCE POND RD FRANKLIN, MA 02038
Parcel Number: CAMA Number: Property Address:	303-045-000 303-045-000-005 5 SPRUCE POND RD	Mailing Address:	LONGO KELLY 5 SPRUCE POND RD FRANKLIN, MA 02038
Parcel Number: CAMA Number: Property Address:	303-045-000 303-045-000-006 6 SPRUCE POND RD	Mailing Address:	CURTIS HOLLIS WAYNE CURTIS PAMELA J 6 SPRUCE POND RD FRANKLIN, MA 02038
Parcel Number: CAMA Number: Property Address:	303-045-000 303-045-000-007 7 SPRUCE POND RD	Mailing Address:	LANK ANNE C TR LANK REVOCABLE TRUST 7 SPRUCE POND RD FRANKLIN, MA 02038
Parcel Number: CAMA Number: Property Address:	303-045-000 303-045-000-008 8 SPRUCE POND RD	Mailing Address:	RUTKOWSKI RONALD A RUTKOWSKI PHYLLIS A 8 SPRUCE POND RD FRANKLIN, MA 02038
Parcel Number: CAMA Number: Property Address:	303-045-000 303-045-000-009 29 QUINCE ISLAND RD	Mailing Address:	CLORAN MARTHA TR THE MARTHA CLORAN LIVING TRUST 29 QUINCE ISLAND RD FRANKLIN, MA 02038

CAT Bechnologues

www.cai-tech.com This information is believed to be correct but is subject to change and is not warrantied.

Page 1 of 23

.



Parcel Number: CAMA Number: Property Address:	303-045-000 303-045-000-010 30 QUINCE ISLAND RD	Mailing Address:	HANSEN SHANNON M TR SHANNON M HANSEN LIVING TR 30 QUINCE ISLAND RD FRANKLIN, MA 02038
Parcel Number:	303-045-000	Mailing Address:	EBEL JENNIFER S
CAMA Number:	303-045-000-011		31 QUINCE ISLAND RD
Property Address:	31 QUINCE ISLAND RD		FRANKLIN, MA 02038
Parcel Number: CAMA Number: Property Address:	303-045-000 303-045-000-012 32 QUINCE ISLAND RD	Mailing Address:	ZAHORSKY JOHN,TR JOHN R ZAHORSKY REVOCABLE TR 32 QUINCE ISLAND RD FRANKLIN, MA 02038
Parcel Number:	303-045-000	Mailing Address:	DALTON KAREN E DALTON MICHAEL J
CAMA Number:	303-045-000-013		33 QUINCE LANDING
Property Address:	33 QUINCE LNDG		FRANKLIN, MA 02038
Parcel Number:	303-045-000	Mailing Address:	BARADARAN KATHLEEN
CAMA Number:	303-045-000-014		34 QUINCE LANDING
Property Address:	34 QUINCE LNDG		FRANKLIN, MA 02038
Parcel Number:	303-045-000	Mailing Address:	NUGENT PATRICK J NUGENT DONNA K
CAMA Number:	303-045-000-015		35 QUINCE LANDING
Property Address:	35 QUINCE LNDG		FRANKLIN, MA 02038
Parcel Number:	303-045-000	Mailing Address:	DUBOWSKI KAREN M
CAMA Number:	303-045-000-016		36 QUINCE LANDING
Property Address:	36 QUINCE LNDG		FRANKLIN, MA 02038
	303-045-000 303-045-000-017 37 QUINCE LNDG	Mailing Address:	BATES MARGARET E & GARY TRS GARY AND MARGARET BATES L TR 37 QUINCE LANDING FRANKLIN, MA 02038
CAMA Number:	303-045-000 303-045-000-018 38 QUINCE LNDG		KRAVATAS MAUREEN T TR MAUREEN T KRAVATAS REVOC TRUST 38 QUINCE LANDING FRANKLIN, MA 02038
Parcel Number: CAMA Number: Property Address:	303-045-000 303-045-000-019 39 QUINCE LNDG	Mailing Address:	DOUGHERTY BRIAN J DOUGHERTY LYNN M 39 QUINCE LANDING FRANKLIN, MA 02038

GATechnologies



March 13, 2023

300 foot Abutters List Report Franklin, MA

Parcel Number: 303-045-000 Mailing Address: SPINNEY SHIRLEY A TR SPINNEY CAMA Number: 303-045-000-020 REALTY TRUST Property Address: 40 QUINCE LNDG **40 QUINCE LANDING** FRANKLIN, MA 02038 Parcel Number: 303-045-000 Mailing Address: PALMER SANDRA K CAMA Number: 303-045-000-021 **41 QUINCE LANDING** Property Address: 41 QUINCE LNDG FRANKLIN, MA 02038 Parcel Number: 303-045-000 Mailing Address: SCHNITZER JAMIE I SCHNITZER CAMA Number: 303-045-000-022 REALTY TRUST Property Address: 42 QUINCE LNDG **42 QUINCE LANDING** FRANKLIN, MA 02038 Parcel Number: 303-045-000 Mailing Address: WEBSTER LORI ANN CAMA Number: 303-045-000-023 **43 QUINCE LANDING** Property Address: 43 QUINCE LNDG FRANKLIN, MA 02038 Parcel Number: 303-045-000 Mailing Address: KILROY NANCY J CAMA Number: 303-045-000-024 44 QUINCE LANDING Property Address: 44 QUINCE LNDG FRANKLIN, MA 02038 Parcel Number: 303-045-000 Mailing Address: JOHANSEN WAYNE ELLIOT JOHANSEN CAMA Number: 303-045-000-025 NANCY CHRISTIE Property Address: 45 QUINCE LNDG **45 QUINCE LANDING** FRANKLIN, MA 02038 Parcel Number: 303-045-000 Mailing Address: MCMANUS JR THOMAS E MCMANUS CAMA Number: 303-045-000-026 NATALIYA Property Address: 46 QUINCE LNDG **46 QUINCE LANDING** FRANKLIN, MA 02038 Parcel Number: 303-045-000 Mailing Address: POTTER JOHN H & GAIL P POTTER CAMA Number: 303-045-000-027 **REVOCABLE TRUST** Property Address: 47 QUINCE LNDG **47 QUINCE LANDING** FRANKLIN, MA 02038 Parcel Number: 303-045-000 Mailing Address: LEON KENNETH D LEON CATHERINE C CAMA Number: 303-045-000-028 48 QUINCE LANDING Property Address: 48 QUINCE LNDG FRANKLIN, MA 02038 Parcel Number: 303-045-000 Mailing Address: BERG PAULA A & ERIC A TRS PAULA A CAMA Number: 303-045-000-029 BERG LIFE TRUST Property Address: 49 QUINCE LNDG 159 TEMI ROAD BELLINGHAM, MA 02019



www.cai-tech.com This information is believed to be correct but is subject to change and is not warrantied.

Page 3 of 23



Parcel Number:	303-045-000	Mailing Address:	OLSEN CHRISTINE A
CAMA Number:	303-045-000-030		50 QUINCE LANDING
Property Address:	50 QUINCE LNDG		FRANKLIN, MA 02038
Parcel Number:	303-045-000	Mailing Address:	KLEIN STEVEN KLEIN EDITH
CAMA Number:	303-045-000-031		51 QUINCE LANDING
Property Address:	51 QUINCE LNDG		FRANKLIN, MA 02038
Parcel Number:	303-045-000	Mailing Address:	NUNES JOHN NUNES MARY LEE
CAMA Number:	303-045-000-032		52 QUINCE LANDING
Property Address:	52 QUINCE LNDG		FRANKLIN, MA 02038
Parcel Number:	303-045-000	Mailing Address:	CASEY MICHAEL J CASEY KATHLEEN A
CAMA Number:	303-045-000-033		53 QUINCE LANDING
Property Address:	53 QUINCE LNDG		FRANKLIN, MA 02038
Parcel Number: CAMA Number: Property Address:	303-045-000 303-045-000-034 54 QUINCE LNDG	Mailing Address:	PENDLETON JOHN E & NANCY SHAW TRS 54 QUINCE LNDG REAL ESTATE TR 54 QUINCE LANDING FRANKLIN, MA 02038
Parcel Number:	303-045-000	Mailing Address:	BURR CHARLES H BURR NORMA L L/E
CAMA Number:	303-045-000-035		55 QUINCE LANDING
Property Address:	55 QUINCE LNDG		FRANKLIN, MA 02038
Parcel Number: CAMA Number: Property Address:	303-045-000 303-045-000-036 56 QUINCE LNDG	Mailing Address:	WICKER LYLE T & CAROL J TRS WICKER FAMILY 2015 REV TRUST 56 QUINCE LANDING FRANKLIN, MA 02038
Parcel Number:	303-045-000	Mailing Address:	REEBENACKER HELEN
CAMA Number:	303-045-000-037		69 HIGHBANK DR
Property Address:	69 HIGHBANK RD		FRANKLIN, MA 02038
Parcel Number: CAMA Number: Property Address:	303-045-000 303-045-000-038 70 HIGHBANK RD	Mailing Address:	DUGGAN KATHLEEN P DUGGAN DORIS A 70 HIGHBANK RD FRANKLIN, MA 02038
Parcel Number:	303-045-000	Mailing Address:	COX PAMELA J TR COX LIVING TRUST
CAMA Number:	303-045-000-039		71 HIGHBANK RD
Property Address:	71 HIGHBANK RD		FRANKLIN, MA 02038





Parcel Number:	303-045-000	Mailing Address:	HOFFMAN SAMUEL HOFFMAN JACLYN
CAMA Number:	303-045-000-040		72 HIGHBANK RD
Property Address:	72 HIGHBANK RD		FRANKLIN, MA 02038
Parcel Number: CAMA Number: Property Address:	303-045-000 303-045-000-041 73 HIGHBANK RD	Mailing Address:	HAMMER KARILYN E TR KARILYN HAMMER REVOCABLE TRUST 73 HIGHBANK RD FRANKLIN, MA 02038
Parcel Number: CAMA Number: Property Address:	303-045-000 303-045-000-042 74 HIGHBANK RD	Mailing Address:	JONES IRENE S, TR WEST STREET REALTY 74 HIGHBANK RD FRANKLIN, MA 02038
Parcel Number:	303-045-000	Mailing Address:	MAURO EUGENIO M MAURO PAOLA S
CAMA Number:	303-045-000-043		75 HIGHBANK RD
Property Address:	75 HIGHBANK RD		FRANKLIN, MA 02038
Parcel Number:	303-045-000	Mailing Address:	AUCOIN MICHELLE C
CAMA Number:	303-045-000-044		76 HIGHBANK RD
Property Address:	76 HIGHBANK RD		FRANKLIN, MA 02038
Parcel Number: CAMA Number: Property Address:	303-045-000 303-045-000-045 77 HIGHBANK RD	Mailing Address:	VROMAN TODD E TR VROMAN FAMILY IRREVOC TRUST 80 MIDDLE ROAD SOUTHBOROUGH, MA 01772-1512
Parcel Number: CAMA Number: Property Address:	303-045-000 303-045-000-046 78 HIGHBANK RD	Mailing Address:	MCELMAN RONALD G& ELIZABETH L TRS MCELMAN LIVING TRUST 78 HIGHBANK RD FRANKLIN, MA 02038
Parcel Number:	303-045-000	Mailing Address:	MACPHEE RONALD F
CAMA Number:	303-045-000-047		79 HIGHBANK RD
Property Address:	79 HIGHBANK RD		FRANKLIN, MA 02038
Parcel Number:	303-045-000	Mailing Address:	ARMINIO EDWARD M ARMINIO LINDA M
CAMA Number:	303-045-000-048		80 HIGHBANK RD
Property Address:	80 HIGHBANK RD		FRANKLIN, MA 02038
Parcel Number: CAMA Number: Property Address:	303-045-000 303-045-000-049 81 HIGHBANK RD	Mailing Address:	DOHERTY GENEVA C TR GENEVA C DOHERTY REVO TR 81 HIGHBANK RD FRANKLIN, MA 02038

CAL Technologius

www.cai-tech.com This information is believed to be correct but is subject to change and is not warrantied.

Page 5 of 23



Parcel Number:	303-045-000	Mailing Address:	COMERCI CAROL A
CAMA Number:	303-045-000-050		82 HIGHBANK RD
Property Address:	82 HIGHBANK RD		FRANKLIN, MA 02038
Parcel Number: CAMA Number: Property Address:	303-045-000 303-045-000-051 83 HIGHBANK RD	Mailing Address:	BOYD JOAN C TR JOAN C BOYD REV TRUST 83 HIGHBANK RD FRANKLIN, MA 02038
Parcel Number:	303-045-000	Mailing Address:	MULLEN JOY S
CAMA Number:	303-045-000-052		84 HIGHBANK RD
Property Address:	84 HIGHBANK RD		FRANKLIN, MA 02038
Parcel Number:	303-045-000	Mailing Address:	OPEN 18 LLC
CAMA Number:	303-045-000-053		18 OPEN SPACE DRIVE
Property Address:	85 HIGHBANK RD		SANDWICH, MA 02563
Parcel Number: CAMA Number: Property Address:	303-045-000 303-045-000-054 86 HIGHBANK RD	Mailing Address:	ENGSTROM SHELLY EAGER TR ENGSTROM REALTY TRUST 86 HIGHBANK RD FRANKLIN, MA 02038
Parcel Number: CAMA Number: Property Address:	303-045-000 303-045-000-055 87 HIGHBANK RD	Mailing Address:	ALLISON IRENE H & SCOTT W TRS ALLISON FAMILY REALTY TRUST 87 HIGHBANK RD FRANKLIN, MA 02038
Parcel Number:	303-045-000	Mailing Address:	MACKENZIE JAMES D
CAMA Number:	303-045-000-056		88 HIGHBANK RD
Property Address:	88 HIGHBANK RD		FRANKLIN, MA 02038
	303-045-000 303-045-000-057 89 HIGHBANK RD	Mailing Address:	PEDERSEN JOYCE ANN TR PEDERSEN REALTY TRUST 89 HIGHBANK RD FRANKLIN, MA 02038
Parcel Number: CAMA Number: Property Address:	303-045-000 303-045-000-058 90 HIGHBANK RD	Mailing Address:	LANNON JEFFREY W LANNON LAUREN A 90 HIGHBANK RD FRANKLIN, MA 02038
Parcel Number:	303-045-000	Mailing Address:	SUN HUA YUNG SUN PING ZHI
CAMA Number:	303-045-000-059		91 HIGHBANK RD
Property Address:	91 HIGHBANK RD		FRANKLIN, MA 02038

GAI Technologies



Parcel Number: CAMA Number: Property Address:	303-045-000 303-045-000-060 92 HIGHBANK RD	Mailing Address:	WOOD JUDITH 6 BLANCHARD ST FOXBORO, MA 02035
Parcel Number: CAMA Number: Property Address:	303-045-000 303-045-000-061 93 HIGHBANK RD	Mailing Address:	CLEMENT MARK I DELEKTA CHERYL A 93 HIGHBANK RD FRANKLIN, MA 02038
Parcel Number: CAMA Number: Property Address:	303-045-000 303-045-000-062 94 HIGHBANK RD	Mailing Address:	QUINN JR JOHN R QUINN, MARGARET HELEN WHEELER, EILEEN 94 HIGHBANK RD FRANKLIN, MA 02038
Parcel Number: CAMA Number: Property Address:	303-045-000 303-045-000-063 95 HIGHBANK RD	Mailing Address:	SPINIELLO CHRISTINA M TR SPINIELLO REALTY TRUST 95 HIGHBANK RD FRANKLIN, MA 02038
Parcel Number: CAMA Number: Property Address:	303-045-000 303-045-000-064 96 HIGHBANK RD	Mailing Address:	FARETRA ROBERT & CHRISTINE TRS FARETRA FAMILY NOMINEE TRUST 96 HIGHBANK RD FRANKLIN, MA 02038
Parcel Number: CAMA Number: Property Address:	303-045-000 303-045-000-065 97 HIGHBANK RD	Mailing Address:	REDWINE JOHN REDWINE JULIE 97 HIGHBANK RD FRANKLIN, MA 02038
Parcel Number: CAMA Number: Property Address:	303-045-000 303-045-000-066 98 HIGHBANK RD	Mailing Address:	MALEY CYNTHIA 98 HIGHBANK RD FRANKLIN, MA 02038
Parcel Number: CAMA Number: Property Address:	303-045-000 303-045-000-067 99 HIGHBANK RD	Mailing Address:	DIGIOIA THOMAS TR THOMAS DIGIOIA TRUST 99 HIGHBANK RD FRANKLIN, MA 02038
Parcel Number: CAMA Number: Property Address:	303-045-000 303-045-000-068 100 HIGHBANK RD	Mailing Address:	CHAFFEE MARY V TR MARY V CHAFFEE REVOCABLE TRUST 100 HIGHBANK ROAD FRANKLIN, MA 02038
Parcel Number: CAMA Number: Property Address:	303-045-000 303-045-000-069 57 BAYBERRY CMN	Mailing Address:	VARSANI SPARSH JIGNESHBHAI VARSANI VARSHA 57 BAYBERRY COMMON FRANKLIN, MA 02038

CAUTechnologies



Parcel Number: CAMA Number: Property Address:	303-045-000 303-045-000-070 58 BAYBERRY CMN	Mailing Address:	SULLIVAN BERNARD & REGINA TRS SULLIVAN LEGACY TR BERNIE & REGINA 58 BAYBERRY COMMON FRANKLIN, MA 02038
Parcel Number: CAMA Number: Property Address:	303-045-000 303-045-000-071 59 BAYBERRY CMN	Mailing Address:	REILLY JOANNE G 59 BAYBERRY COMMON FRANKLIN, MA 02038
Parcel Number: CAMA Number: Property Address:	303-045-000 303-045-000-072 60 BAYBERRY CMN	Mailing Address:	KOKE RYAN KOKE STEPHANIE 60 BAYBERRY CMN FRANKLIN, MA 02038
Parcel Number: CAMA Number: Property Address:	303-045-000 303-045-000-073 61 BAYBERRY CMN	Mailing Address:	MCCARTHY ELAINE TR THE ELAINE MCCARTHY REVOC TRST KEPPLE, JOHN S TR 61 BAYBERRY COMMON FRANKLIN, MA 02038
Parcel Number: CAMA Number: Property Address:	303-045-000 303-045-000-074 62 BAYBERRY CMN	Mailing Address:	BOBLAK FRANK J BOBLAK JOANNE 62 BAYBERRY COMMON FRANKLIN, MA 02038
Parcel Number: CAMA Number: Property Address:	303-045-000 303-045-000-075 63 BAYBERRY CMN	Mailing Address:	MORGANELLI MATTHEW 63 BAYBERRY COMMON FRANKLIN, MA 02038
Parcel Number: CAMA Number: Property Address:	303-045-000 303-045-000-076 64 BAYBERRY CMN	Mailing Address:	CLAUSER RICHARD J & EILEEN TRS CLAUSER FAMILY TRUST 64 BAYBERRY COMMON FRANKLIN, MA 02038
Parcel Number: CAMA Number: Property Address:	303-045-000 303-045-000-077 65 BAYBERRY CMN	Mailing Address:	65 BAYBERRY COMMON FRANKLIN, MA 02038
Parcel Number: CAMA Number: Property Address:	303-045-000 303-045-000-078 66 BAYBERRY CMN		MCELMAN RONALD WILLIAM MCELMAN KRISTINE R 66 BAYBERRY COMMON FRANKLIN, MA 02038
Parcel Number: CAMA Number:		Mailing Address:	BOLUCH STEPHEN FLETCHER CAROL 67 BAYBERRY COMMON FRANKLIN, MA 02038

CAUTochnologies



Parcel Number: CAMA Number: Property Address:	303-045-000 303-045-000-080 68 BAYBERRY CMN	Mailing Address:	HICKOX LYNNE G TR LYNNE G. HICKOX REVO TR 68 BAYBERRY COMMON FRANKLIN, MA 02038
Parcel Number: CAMA Number: Property Address:	303-045-000 303-045-000-081 9 SPRUCE POND RD	Mailing Address:	GILBERT MICHAEL K JOHNSTON SARAH J 9 SPRUCE POND RD FRANKLIN, MA 02038
Parcel Number: CAMA Number: Property Address:	303-045-000 303-045-000-082 10 SPRUCE POND RD	Mailing Address:	BERGER EDWARD H BERGER NANCY D 10 SPRUCE POND RD FRANKLIN, MA 02038
Parcel Number: CAMA Number: Property Address:	303-045-000 303-045-000-083 11 SPRUCE POND RD	Mailing Address:	SHAW KAREN A TR KAREN A SHAW LIVING TRUST 11 SPRUCE POND RD FRANKLIN, MA 02038
Parcel Number: CAMA Number: Property Address:	303-045-000 303-045-000-084 12 SPRUCE POND RD	Mailing Address:	CORMIER FRANCIS J TR FRANCIS CORMIER FAMILY TRUST 12 SPRUCE POND RD FRANKLIN, MA 02038
Parcel Number: CAMA Number: Property Address:	303-045-000 303-045-000-085 13 SPRUCE POND RD	Mailing Address:	LANGLEY PAUL G 13 SPRUCE POND RD FRANKLIN, MA 02038
Parcel Number: CAMA Number: Property Address:	303-045-000 303-045-000-086 14 SPRUCE POND RD	Mailing Address:	WHITON MARY JANE G 14 SPRUCE POND RD FRANKLIN, MA 02038
Parcel Number: CAMA Number: Property Address:	303-045-000 303-045-000-087 15 SPRUCE POND RD	Mailing Address:	RIVERA DENISE A 15 SPRUCE POND FRANKLIN, MA 02038
CAMA Number: Property Address:	303-045-000 303-045-000-088 16 SPRUCE POND RD	-	BISCAIA CATARINA R TRS CATARINA R BISCIA REV TR 16 SPRUCE POND RD FRANKLIN, MA 02038
Parcel Number: CAMA Number:	303-045-000		DENGOS ANDREW F JR DENGOS KATHY L 17 SPRUCE POND RD FRANKLIN, MA 02038

CAN Dechnologius



Parcel Number:	303-045-000	Mailing Address:	LIPOVSKY ALEX LIPOVSKY JENNIFER
CAMA Number:	303-045-000-090		18 SPRUCE POND RD
Property Address:	18 SPRUCE POND RD		FRANKLIN, MA 02038
Parcel Number:	303-045-000	Mailing Address:	COLEMAN PAUL CAFFERKY BRIAN
CAMA Number:	303-045-000-091		19 SPRUCE POND RD
Property Address:	19 SPRUCE POND RD		FRANKLIN, MA 02038
Parcel Number:	303-045-000	Mailing Address:	KELLEY SUSAN R
CAMA Number:	303-045-000-092		20 SPRUCE POND RD
Property Address:	20 SPRUCE POND RD		FRANKLIN, MA 02038
Parcel Number: CAMA Number: Property Address:	303-045-000 303-045-000-093 21 SPRUCE POND RD	Mailing Address:	MANNING BARBARA L TR FRANCIS & BARBARA FAMILY IRREV 21 SPRUCE POND RD FRANKLIN, MA 02038
Parcel Number:	303-045-000	Mailing Address:	DELEON NIURKA E
CAMA Number:	303-045-000-094		22 SPRUCE POND RD
Property Address:	22 SPRUCE POND RD		FRANKLIN, MA 02038
Parcel Number:	303-045-000	Mailing Address:	PADULA DIANE M
CAMA Number:	303-045-000-095		23 SPRUCE POND RD
Property Address:	23 SPRUCE POND RD		FRANKLIN, MA 02038
Parcel Number:	303-045-000	Mailing Address:	BLAINE VALERIE I L/E BLAINE LOUIS P
CAMA Number:	303-045-000-096		24 SPRUCE POND RD
Property Address:	24 SPRUCE POND RD		FRANKLIN, MA 02038
Parcel Number:	303-045-000	Mailing Address:	NARDONE MARILYN
CAMA Number:	303-045-000-097		25 SPRUCE POND RD
Property Address:	25 SPRUCE POND RD		FRANKLIN, MA 02038
Parcel Number: CAMA Number: Property Address:	303-045-000 303-045-000-098 26 SPRUCE POND RD	Mailing Address:	MCNAMARA EDWARD P & DEBRA L 26 SPRUCE POND RD REALTY TRUST 26 SPRUCE POND RD FRANKLIN, MA 02038
Parcel Number:	303-045-000	Mailing Address:	MCVANE MARILYN F
CAMA Number:	303-045-000-099		27 SPRUCE POND RD
Property Address:	27 SPRUCE POND RD		FRANKLIN, MA 02038

GANTischniskogies



Parcel Number:	303-045-000
CAMA Number:	303-045-000-100
Property Address:	28 SPRUCE POND RD

Mailing Address: MACKLIN KENNETH P 28 SPRUCE POND RD FRANKLIN, MA 02038

Abutters:

Parcel Number: CAMA Number: Property Address:	297-050-000 297-050-000-000 235 WACHUSETT ST	Mailing Address:	FRANKLIN TOWN OF GERALD M PARMENTER ELEMENTARY 355 EAST CENTRAL STREET FRANKLIN, MA 02038
Parcel Number: CAMA Number: Property Address:	303-023-000 303-023-000-000 326 KING ST	Mailing Address:	LACOURSE DONALD R LACOURSE PATRICIA 326 KING ST FRANKLIN, MA 02038
Parcel Number: CAMA Number: Property Address:	303-024-000 303-024-000-000 2 LOCKEWOOD DR	Mailing Address:	WILLIAMS PAULINE R 2 LOCKEWOOD DR FRANKLIN, MA 02038
Parcel Number: CAMA Number: Property Address:	303-025-000 303-025-000-000 4 LOCKEWOOD DR	Mailing Address:	BARTEK MARA TRAVERS MATTHEW R 4 LOCKEWOOD DR FRANKLIN, MA 02038
Parcel Number: CAMA Number: Property Address:	303-026-000 303-026-000-000 6 LOCKEWOOD DR	Mailing Address:	BEAUREGARD KELLY ANN GULLA CHRISTOPHER STEPHEN 6 LOCKEWOOD DR FRANKLIN, MA 02038
Parcel Number: CAMA Number: Property Address:	303-027-000 303-027-000-000 8 LOCKEWOOD DR	Mailing Address:	KHUC TAM H KHUC XUAN HA 8 LOCKEWOOD DRIVE FRANKLIN, MA 02038
Parcel Number: CAMA Number: Property Address:	303-028-000 303-028-000-000 10 LOCKEWOOD DR	Mailing Address:	COLON YASMANI ESPECIAL LUCIANA ALVES 10 LOCKEWOOD DR FRANKLIN, MA 02038
Parcel Number: CAMA Number: Property Address:	303-029-000 303-029-000-000 12 LOCKEWOOD DR	Mailing Address:	HOULIHAN PETER J HOULIHAN MICHELLE M 12 LOCKEWOOD DR FRANKLIN, MA 02038
Parcel Number: CAMA Number: Property Address:	303-034-000 303-034-000-000 14 LOCKEWOOD DR	Mailing Address:	GATEWOOD STEPHEN T JR GATEWOOD KELLY A 14 LOCKEWOOD DR FRANKLIN, MA 02038
Parcel Number: CAMA Number: Property Address:	303-035-000 303-035-000-000 16 LOCKEWOOD DR	Mailing Address:	SENTURK JAMES SENTURK BRIDGET 16 LOCKEWOOD DR FRANKLIN, MA 02038

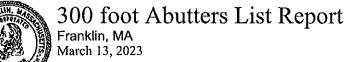


www.cai-tech.com This information is believed to be correct but is subject to change and is not warrantied.

Page 11 of 23



ALLA KONTONIO			
Parcel Number: CAMA Number: Property Address:	303-036-000 303-036-000-000 13 LOCKEWOOD DR	Mailing Address:	FRASCA ROBERT J III FRASCA JILLIAN M 13 LOCKEWOOD DR FRANKLIN, MA 02038
Parcel Number: CAMA Number: Property Address:	303-037-000 303-037-000-000 11 LOCKEWOOD DR	Mailing Address:	SHOVAK DANIEL PULIE MATTHEW 11 LOCKEWOOD DR FRANKLIN, MA 02038
Parcel Number: CAMA Number: Property Address:	303-038-000 303-038-000-000 9 LOCKEWOOD DR	Mailing Address:	MOLL GREGORY A MOLL SUSAN D 9 LOCKEWOOD DR FRANKLIN, MA 02038
Parcel Number: CAMA Number: Property Address:	303-039-000 303-039-000-000 7 LOCKEWOOD DR	Mailing Address:	FRANKLIN TOWN OF 355 EAST CENTRAL STREET FRANKLIN, MA 02038
Parcel Number: CAMA Number: Property Address:	303-039-001 303-039-001-000 LOCKEWOOD DR	Mailing Address:	ZUB GEOFFREY S 356 KING ST FRANKLIN, MA 02038
Parcel Number: CAMA Number: Property Address:	303-039-002 303-039-002-000 LOCKEWOOD DR	Mailing Address:	FRANKLIN TOWN OF 355 EAST CENTRAL STREET FRANKLIN, MA 02038
Parcel Number: CAMA Number: Property Address:	303-040-000 303-040-000-000 356 KING ST	Mailing Address:	ZUB GEOFFREY S 356 KING ST FRANKLIN, MA 02038
Parcel Number: CAMA Number: Property Address:	303-041-000 303-041-000-000 370 KING ST	Mailing Address:	MARGUERITE MARGARET, TR PO BOX 1990 N FALMOUTH, MA 02556
Parcel Number: CAMA Number: Property Address:	303-042-000 303-042-000-000 380 KING ST	Mailing Address:	MARGUERITE MARGARET, TR MARGUERITE FAMILY TRUST PO BOX 1990 N FALMOUTH, MA 02556
Parcel Number: CAMA Number: Property Address:	303-043-000 303-043-000-000 390 KING ST	Mailing Address:	MARGUERITE MARGARET, TR C/O BEAU GRASSIA- KING ST CAFE 390 KING ST FRANKLIN, MA 02038
Parcel Number: CAMA Number: Property Address:	303-044-000 303-044-000-000 400 KING ST	Mailing Address:	DECOY INC PO BOX 1990 N FALMOUTH, MA 02556
Parcel Number: CAMA Number: Property Address:	303-045-000 303-045-000-000 1-4 SPRUCE POND RD	Mailing Address:	SPRUCE POND VILLAGE C/O LANGLEY PAUL G 13 SPRUCE POND RD FRANKLIN, MA 02038
· · · · · ·			



Parcel Number: CAMA Number: Property Address:	303-045-000 303-045-000-001 1 SPRUCE POND RD	Mailing Address:	RUSCETTI ROBERT E 1 SPRUCE POND RD FRANKLIN, MA 02038
Parcel Number: CAMA Number: Property Address:	303-045-000 303-045-000-002 2 SPRUCE POND RD	Mailing Address:	KASPER KAZMIER J PO BOX 81 BELLINGHAM, MA 02019
Parcel Number: CAMA Number: Property Address:	303-045-000 303-045-000-003 3 SPRUCE POND RD	Mailing Address:	FEGAN MICHAEL J 3 SPRUCE POND RD FRANKLIN, MA 02038
Parcel Number: CAMA Number: Property Address:	303-045-000 303-045-000-004 4 SPRUCE POND RD	Mailing Address:	KELSO WILLIAM F WILLIAM&JUNE KELSO REVOC TRUST 4 SPRUCE POND RD FRANKLIN, MA 02038
Parcel Number: CAMA Number: Property Address:	303-045-000 303-045-000-005 5 SPRUCE POND RD	Mailing Address:	LONGO KELLY 5 SPRUCE POND RD FRANKLIN, MA 02038
Parcel Number: CAMA Number: Property Address:	303-045-000 303-045-000-006 6 SPRUCE POND RD	Mailing Address:	CURTIS HOLLIS WAYNE CURTIS PAMELA J 6 SPRUCE POND RD FRANKLIN, MA 02038
Parcel Number: CAMA Number: Property Address:	303-045-000 303-045-000-007 7 SPRUCE POND RD	Mailing Address:	LANK ANNE C TR LANK REVOCABLE TRUST 7 SPRUCE POND RD FRANKLIN, MA 02038
Parcel Number: CAMA Number: Property Address:	303-045-000 303-045-000-008 8 SPRUCE POND RD	Mailing Address:	RUTKOWSKI RONALD A RUTKOWSKI PHYLLIS A 8 SPRUCE POND RD FRANKLIN, MA 02038
Parcel Number: CAMA Number: Property Address:	303-045-000 303-045-000-009 29 QUINCE ISLAND RD	Mailing Address:	CLORAN MARTHA TR THE MARTHA CLORAN LIVING TRUST 29 QUINCE ISLAND RD FRANKLIN, MA 02038
Parcel Number: CAMA Number: Property Address:	303-045-000 303-045-000-010 30 QUINCE ISLAND RD	Mailing Address:	HANSEN SHANNON M TR SHANNON M HANSEN LIVING TR 30 QUINCE ISLAND RD FRANKLIN, MA 02038
Parcel Number: CAMA Number: Property Address:	303-045-000 303-045-000-011 31 QUINCE ISLAND RD	Mailing Address:	EBEL JENNIFER S 31 QUINCE ISLAND RD FRANKLIN, MA 02038
Parcel Number: CAMA Number: Property Address:	303-045-000 303-045-000-012 32 QUINCE ISLAND RD	Mailing Address:	ZAHORSKY JOHN,TR JOHN R ZAHORSKY REVOCABLE TR 32 QUINCE ISLAND RD FRANKLIN, MA 02038





A STOLEN OF STOLEN			
Parcel Number:	303-045-000	Mailing Address:	DALTON KAREN E DALTON MICHAEL J
CAMA Number:	303-045-000-013		33 QUINCE LANDING
Property Address:	33 QUINCE LNDG		FRANKLIN, MA 02038
Parcel Number:	303-045-000	Mailing Address:	BARADARAN KATHLEEN
CAMA Number:	303-045-000-014		34 QUINCE LANDING
Property Address:	34 QUINCE LNDG		FRANKLIN, MA 02038
Parcel Number:	303-045-000	Mailing Address:	NUGENT PATRICK J NUGENT DONNA K
CAMA Number:	303-045-000-015		35 QUINCE LANDING
Property Address:	35 QUINCE LNDG		FRANKLIN, MA 02038
Parcel Number:	303-045-000	Mailing Address:	DUBOWSKI KAREN M
CAMA Number:	303-045-000-016		36 QUINCE LANDING
Property Address:	36 QUINCE LNDG		FRANKLIN, MA 02038
Parcel Number: CAMA Number: Property Address:	303-045-000 303-045-000-017 37 QUINCE LNDG	Mailing Address:	BATES MARGARET E & GARY TRS GARY AND MARGARET BATES L TR 37 QUINCE LANDING FRANKLIN, MA 02038
Parcel Number: CAMA Number: Property Address:	303-045-000 303-045-000-018 38 QUINCE LNDG	Mailing Address:	KRAVATAS MAUREEN T TR MAUREEN T KRAVATAS REVOC TRUST 38 QUINCE LANDING FRANKLIN, MA 02038
Parcel Number: CAMA Number: Property Address:	303-045-000 303-045-000-019 39 QUINCE LNDG	Mailing Address:	DOUGHERTY BRIAN J DOUGHERTY LYNN M 39 QUINCE LANDING FRANKLIN, MA 02038
Parcel Number: CAMA Number: Property Address:	303-045-000 303-045-000-020 40 QUINCE LNDG	Mailing Address:	SPINNEY SHIRLEY A TR SPINNEY REALTY TRUST 40 QUINCE LANDING FRANKLIN, MA 02038
Parcel Number:	303-045-000	Mailing Address:	PALMER SANDRA K
CAMA Number:	303-045-000-021		41 QUINCE LANDING
Property Address:	41 QUINCE LNDG		FRANKLIN, MA 02038
Parcel Number: CAMA Number: Property Address:	303-045-000 303-045-000-022 42 QUINCE LNDG	Mailing Address:	SCHNITZER JAMIE I SCHNITZER REALTY TRUST 42 QUINCE LANDING FRANKLIN, MA 02038
Parcel Number:	303-045-000	Mailing Address:	WEBSTER LORI ANN
CAMA Number:	303-045-000-023		43 QUINCE LANDING
Property Address:	43 QUINCE LNDG		FRANKLIN, MA 02038
Parcel Number:	303-045-000	Mailing Address:	KILROY NANCY J
CAMA Number:	303-045-000-024		44 QUINCE LANDING
Property Address:	44 QUINCE LNDG		FRANKLIN, MA 02038



and the second second			
Parcel Number: CAMA Number: Property Address:	303-045-000 303-045-000-025 45 QUINCE LNDG	Mailing Address:	JOHANSEN WAYNE ELLIOT JOHANSEN NANCY CHRISTIE 45 QUINCE LANDING FRANKLIN, MA 02038
Parcel Number: CAMA Number: Property Address:	303-045-000 303-045-000-026 46 QUINCE LNDG	Mailing Address:	MCMANUS JR THOMAS E MCMANUS NATALIYA 46 QUINCE LANDING FRANKLIN, MA 02038
Parcel Number: CAMA Number: Property Address:	303-045-000 303-045-000-027 47 QUINCE LNDG	Mailing Address:	POTTER JOHN H & GAIL P POTTER REVOCABLE TRUST 47 QUINCE LANDING FRANKLIN, MA 02038
Parcel Number: CAMA Number: Property Address:	303-045-000 303-045-000-028 48 QUINCE LNDG	Mailing Address:	LEON KENNETH D LEON CATHERINE C 48 QUINCE LANDING FRANKLIN, MA 02038
Parcel Number: CAMA Number: Property Address:	303-045-000 303-045-000-029 49 QUINCE LNDG	Mailing Address:	BERG PAULA A & ERIC A TRS PAULA A BERG LIFE TRUST 159 TEMI ROAD BELLINGHAM, MA 02019
Parcel Number: CAMA Number: Property Address:	303-045-000 303-045-000-030 50 QUINCE LNDG	Mailing Address:	OLSEN CHRISTINE A 50 QUINCE LANDING FRANKLIN, MA 02038
Parcel Number: CAMA Number: Property Address:	303-045-000 303-045-000-031 51 QUINCE LNDG	Mailing Address:	KLEIN STEVEN KLEIN EDITH 51 QUINCE LANDING FRANKLIN, MA 02038
Parcel Number: CAMA Number: Property Address:	303-045-000 303-045-000-032 52 QUINCE LNDG	Mailing Address:	NUNES JOHN NUNES MARY LEE 52 QUINCE LANDING FRANKLIN, MA 02038
Parcel Number: CAMA Number: Property Address:	303-045-000 303-045-000-033 53 QUINCE LNDG	Mailing Address:	CASEY MICHAEL J CASEY KATHLEEN A 53 QUINCE LANDING FRANKLIN, MA 02038
Parcel Number: CAMA Number: Property Address:	303-045-000 303-045-000-034 54 QUINCE LNDG	Mailing Address:	PENDLETON JOHN E & NANCY SHAW TRS 54 QUINCE LNDG REAL ESTATE TR 54 QUINCE LANDING FRANKLIN, MA 02038
Parcel Number: CAMA Number: Property Address:	303-045-000 303-045-000-035 55 QUINCE LNDG	Mailing Address:	BURR CHARLES H BURR NORMA L L/E 55 QUINCE LANDING FRANKLIN, MA 02038
Parcel Number: CAMA Number: Property Address:	303-045-000 303-045-000-036 56 QUINCE LNDG	Mailing Address:	WICKER LYLE T & CAROL J TRS WICKER FAMILY 2015 REV TRUST 56 QUINCE LANDING FRANKLIN, MA 02038

GAI Technologies



a stranger and the second			
Parcel Number:	303-045-000	Mailing Address:	REEBENACKER HELEN
CAMA Number:	303-045-000-037		69 HIGHBANK DR
Property Address:	69 HIGHBANK RD		FRANKLIN, MA 02038
Parcel Number: CAMA Number: Property Address:	303-045-000 303-045-000-038 70 HIGHBANK RD	Mailing Address:	DUGGAN KATHLEEN P DUGGAN DORIS A 70 HIGHBANK RD FRANKLIN, MA 02038
Parcel Number:	303-045-000	Mailing Address:	COX PAMELA J TR COX LIVING TRUST
CAMA Number:	303-045-000-039		71 HIGHBANK RD
Property Address:	71 HIGHBANK RD		FRANKLIN, MA 02038
Parcel Number:	303-045-000	Mailing Address:	HOFFMAN SAMUEL HOFFMAN JACLYN
CAMA Number:	303-045-000-040		72 HIGHBANK RD
Property Address:	72 HIGHBANK RD		FRANKLIN, MA 02038
Parcel Number: CAMA Number: Property Address:	303-045-000 303-045-000-041 73 HIGHBANK RD	Mailing Address:	HAMMER KARILYN E TR KARILYN HAMMER REVOCABLE TRUST 73 HIGHBANK RD FRANKLIN, MA 02038
Parcel Number: CAMA Number: Property Address:	303-045-000 303-045-000-042 74 HIGHBANK RD	Mailing Address:	JONES IRENE S, TR WEST STREET REALTY 74 HIGHBANK RD FRANKLIN, MA 02038
Parcel Number:	303-045-000	Mailing Address:	MAURO EUGENIO M MAURO PAOLA S
CAMA Number:	303-045-000-043		75 HIGHBANK RD
Property Address:	75 HIGHBANK RD		FRANKLIN, MA 02038
Parcel Number:	303-045-000	Mailing Address:	AUCOIN MICHELLE C
CAMA Number:	303-045-000-044		76 HIGHBANK RD
Property Address:	76 HIGHBANK RD		FRANKLIN, MA 02038
Parcel Number: CAMA Number: Property Address:	303-045-000 303-045-000-045 77 HIGHBANK RD	Mailing Address:	VROMAN TODD E TR VROMAN FAMILY IRREVOC TRUST 80 MIDDLE ROAD SOUTHBOROUGH, MA 01772-1512
Parcel Number: CAMA Number: Property Address:	303-045-000 303-045-000-046 78 HIGHBANK RD	Mailing Address:	MCELMAN RONALD G& ELIZABETH L TRS MCELMAN LIVING TRUST 78 HIGHBANK RD FRANKLIN, MA 02038
Parcel Number:	303-045-000	Mailing Address:	MACPHEE RONALD F
CAMA Number:	303-045-000-047		79 HIGHBANK RD
Property Address:	79 HIGHBANK RD		FRANKLIN, MA 02038
Parcel Number:	303-045-000	Mailing Address:	ARMINIO EDWARD M ARMINIO LINDA M
CAMA Number:	303-045-000-048		80 HIGHBANK RD
Property Address:	80 HIGHBANK RD		FRANKLIN, MA 02038



Contraction of the second			
Parcel Number: CAMA Number: Property Address	303-045-000 303-045-000-049 : 81 HIGHBANK RD	Mailing Address:	DOHERTY GENEVA C TR GENEVA C DOHERTY REVO TR 81 HIGHBANK RD FRANKLIN, MA 02038
Parcel Number: CAMA Number: Property Address	303-045-000 303-045-000-050 : 82 HIGHBANK RD	Mailing Address:	COMERCI CAROL A 82 HIGHBANK RD FRANKLIN, MA 02038
Parcel Number: CAMA Number: Property Address	303-045-000 303-045-000-051 : 83 HIGHBANK RD	Mailing Address:	BOYD JOAN C TR JOAN C BOYD REV TRUST 83 HIGHBANK RD FRANKLIN, MA 02038
Parcel Number: CAMA Number: Property Address	303-045-000 303-045-000-052 : 84 HIGHBANK RD	Mailing Address:	MULLEN JOY S 84 HIGHBANK RD FRANKLIN, MA 02038
Parcel Number: CAMA Number: Property Address	303-045-000 303-045-000-053 : 85 HIGHBANK RD	Mailing Address:	OPEN 18 LLC 18 OPEN SPACE DRIVE SANDWICH, MA 02563
Parcel Number: CAMA Number: Property Address	303-045-000 303-045-000-054 : 86 HIGHBANK RD	Mailing Address:	ENGSTROM SHELLY EAGER TR ENGSTROM REALTY TRUST 86 HIGHBANK RD FRANKLIN, MA 02038
Parcel Number: CAMA Number: Property Address	303-045-000 303-045-000-055 : 87 HIGHBANK RD	Mailing Address:	ALLISON IRENE H & SCOTT W TRS ALLISON FAMILY REALTY TRUST 87 HIGHBANK RD FRANKLIN, MA 02038
Parcel Number: CAMA Number: Property Address	303-045-000 303-045-000-056 : 88 HIGHBANK RD	Mailing Address:	MACKENZIE JAMES D 88 HIGHBANK RD FRANKLIN, MA 02038
Parcel Number: CAMA Number: Property Address	303-045-000 303-045-000-057 : 89 HIGHBANK RD	Mailing Address:	PEDERSEN JOYCE ANN TR PEDERSEN REALTY TRUST 89 HIGHBANK RD FRANKLIN, MA 02038
Parcel Number: CAMA Number: Property Address	303-045-000 303-045-000-058 : 90 HIGHBANK RD	Mailing Address:	LANNON JEFFREY W LANNON LAUREN A 90 HIGHBANK RD FRANKLIN, MA 02038
Parcel Number: CAMA Number: Property Address	303-045-000 303-045-000-059 : 91 HIGHBANK RD	Mailing Address:	SUN HUA YUNG SUN PING ZHI 91 HIGHBANK RD FRANKLIN, MA 02038
Parcel Number: CAMA Number: Property Address	303-045-000 303-045-000-060 : 92 HIGHBANK RD	Mailing Address:	WOOD JUDITH 6 BLANCHARD ST FOXBORO, MA 02035





.

300 foot Abutters List Report Franklin, MA March 13, 2023

Parcel Number:303-045-000 303-045-000-061Mailing Address:CLEMENT MARK I DELEKTA CHE 93 HIGHBANK RDProperty Address:93 HIGHBANK RDFRANKLIN, MA 02038Parcel Number:303-045-000 303-045-000-062Mailing Address:QUINN JR JOHN R QUINN, MARC HELEN WHEELER, EILEEN 94 HIGHBANK RDProperty Address:94 HIGHBANK RDMailing Address:QUINN JR JOHN R QUINN, MARC HELEN WHEELER, EILEEN 94 HIGHBANK RDParcel Number:303-045-000 303-045-000-063Mailing Address:SPINIELLO CHRISTINA M TR SPI REALTY TRUST 95 HIGHBANK RDParcel Number:303-045-000-063 96 HIGHBANK RDMailing Address:FRANKLIN, MA 02038Parcel Number:303-045-000-064 96 HIGHBANK RDMailing Address:FARETRA ROBERT & CHRISTINE FARETRA FAMILY NOMINEE TRU 96 HIGHBANK RDParcel Number:303-045-000-065 97 HIGHBANK RDMailing Address:REDWINE JOHN REDWINE JULIE 97 HIGHBANK RDParcel Number:303-045-000-065 97 HIGHBANK RDMailing Address:REDWINE JOHN REDWINE JULIE 97 HIGHBANK RDParcel Number:303-045-000-066 97 HIGHBANK RDMailing Address:MALEY CYNTHIA 98 HIGHBANK RDParcel Number:303-045-000-066 98 HIGHBANK RDMailing Address:DIGIOIA THOMAS TR THOMAS E TRUST 99 HIGHBANK RDParcel Number:303-045-000-067 99 HIGHBANK RDMailing Address:DIGIOIA THOMAS TR THOMAS E TRUST 99 HIGHBANK RDParcel Number:303-045-000-067 99 HIGHBANK RDMailing Address:CIGIOIA THOMAS TR THOMAS E TRUST 99 HIGHBANK RDParcel Number:303-04	
CAMA Number: Property Address:303-045-000-062 94 HIGHBANK RDHELEN WHEELER, EILEEN 94 HIGHBANK RDProperty Address: CAMA Number: Property Address:303-045-000 95 HIGHBANK RDMailing Address: SPINIELLO CHRISTINA M TR SPI REALTY TRUST 95 HIGHBANK RDParcel Number: CAMA Number: 303-045-000-064303-045-000 95 HIGHBANK RDMailing Address: FRANKLIN, MA 02038Parcel Number: CAMA Number: 96 HIGHBANK RD303-045-000-064 96 HIGHBANK RDMailing Address: FRANKLIN, MA 02038Parcel Number: CAMA Number: 90 HIGHBANK RD303-045-000-064 96 HIGHBANK RDMailing Address: 96 HIGHBANK RDParcel Number: CAMA Number: 90 HIGHBANK RD303-045-000-065 97 HIGHBANK RDMailing Address: 97 HIGHBANK RDParcel Number: CAMA Number: 930-045-000-066303-045-000-066 97 HIGHBANK RDMailing Address: 98 HIGHBANK RDParcel Number: CAMA Number: 930-045-000-066303-045-000-066 98 HIGHBANK RDMailing Address: 98 HIGHBANK RDParcel Number: CAMA Number: 99 HIGHBANK RD303-045-000-066 98 HIGHBANK RDMailing Address: 99 HIGHBANK RDParcel Number: CAMA Number: 99 HIGHBANK RD303-045-000-067 99 HIGHBANK RDMailing Address: 99 HIGHBANK RDParcel Number: CAMA Number: 99 HIGHBANK RD303-045-000-067 99 HIGHBANK RDMailing Address: 99 HIGHBANK RDParcel Number: CAMA Number: 99 HIGHBANK RD303-045-000-068Mailing Address: CHAFFEE MARY V TR MARY V CHAFFEE REVOCABLE TRUST	BARET
CAMA Number: Property Address:303-045-000-063 95 HIGHBANK RDREALTY TRUST 95 HIGHBANK RD FRANKLIN, MA 02038Parcel Number: CAMA Number: Property Address:303-045-000 96 HIGHBANK RDMailing Address: FARETRA FAMILY NOMINEE TRU 96 HIGHBANK RD FRANKLIN, MA 02038Parcel Number: Property Address:303-045-000 96 HIGHBANK RDMailing Address: FRANKLIN, MA 02038Parcel Number: CAMA Number: Property Address:303-045-000 97 HIGHBANK RDMailing Address: Property Address:Parcel Number: CAMA Number: Property Address:303-045-000-065 97 HIGHBANK RDMailing Address: Property Address:REDWINE JULIE 97 HIGHBANK RDParcel Number: CAMA Number: Property Address:303-045-000-066 98 HIGHBANK RDMailing Address: Property Address:MALEY CYNTHIA 98 HIGHBANK RDParcel Number: CAMA Number: 99 HIGHBANK RD303-045-000-066 Property Address:Mailing Address: 98 HIGHBANK RDDIGIOIA THOMAS TR THOMAS D TRUST 99 HIGHBANK RD Property Address:Parcel Number: CAMA Number: 99 HIGHBANK RD303-045-000-067 99 HIGHBANK RD PRANKLIN, MA 02038Mailing Address: PARESCDIGIOIA THOMAS TR THOMAS D TRUST PO HIGHBANK RD PRANKLIN, MA 02038Parcel Number: CAMA Number: 303-045-000-067303-045-000 99 HIGHBANK RD FRANKLIN, MA 02038Mailing Address: PARESCDIGIOIA THOMAS TR THOMAS D TRUST PO HIGHBANK RD PARANKLIN, MA 02038Parcel Number: CAMA Number: 303-045-000-068Mailing Address: CHAFFEE MARY V TR MARY V CHAFFEE REVOCABLE TRUST	
CAMA Number: Property Address:303-045-000-064 96 HIGHBANK RDFARETRA FAMILY NOMINEE TRU 96 HIGHBANK RDProperty Address:96 HIGHBANK RD96 HIGHBANK RD FRANKLIN, MA 02038Parcel Number: CAMA Number: Property Address:303-045-000 97 HIGHBANK RDMailing Address: Property Address:REDWINE JOHN REDWINE JULIE 97 HIGHBANK RD FRANKLIN, MA 02038Parcel Number: CAMA Number: Property Address:303-045-000 98 HIGHBANK RDMailing Address: Property Address:MALEY CYNTHIA 98 HIGHBANK RD FRANKLIN, MA 02038Parcel Number: CAMA Number: Property Address:303-045-000 98 HIGHBANK RDMailing Address: Property Address:DIGIOIA THOMAS TR THOMAS D TRUST 99 HIGHBANK RDParcel Number: Property Address:303-045-000 98 HIGHBANK RDMailing Address: Property Address:DIGIOIA THOMAS TR THOMAS D TRUST 99 HIGHBANK RDParcel Number: Property Address:303-045-000-067 99 HIGHBANK RDParcel Number: 99 HIGHBANK RDParcel Number: CAMA Number: 303-045-000-068303-045-000 303-045-000-068Mailing Address: CHAFFEE MARY V TR MARY V CHAFFEE REVOCABLE TRUST	NIELLO
CAMA Number:303-045-000-06597 HIGHBANK RDProperty Address:97 HIGHBANK RDFRANKLIN, MA 02038Parcel Number:303-045-000Mailing Address:MALEY CYNTHIACAMA Number:303-045-000-06698 HIGHBANK RD98 HIGHBANK RDProperty Address:98 HIGHBANK RDFRANKLIN, MA 02038Parcel Number:303-045-000Mailing Address:DIGIOIA THOMAS TR THOMAS DCAMA Number:303-045-000-067Mailing Address:DIGIOIA THOMAS TR THOMAS DProperty Address:99 HIGHBANK RDParcel Number:99 HIGHBANK RDParcel Number:303-045-000-067Mailing Address:DIGIOIA THOMAS TR THOMAS DParcel Number:303-045-000-067Mailing Address:DIGIOIA THOMAS TR THOMAS DParcel Number:303-045-000-067YR MARY VYR MARY VCAMA Number:303-045-000-068Mailing Address:CHAFFEE MARY V TR MARY VCAMA Number:303-045-000-068Mailing Address:CHAFFEE REVOCABLE TRUST	
CAMA Number: Property Address:303-045-000-066 98 HIGHBANK RD98 HIGHBANK RD FRANKLIN, MA 02038Parcel Number: CAMA Number: Property Address:303-045-000 303-045-000-067 99 HIGHBANK RDMailing Address: Property Address:DIGIOIA THOMAS TR THOMAS D TRUST 99 HIGHBANK RD FRANKLIN, MA 02038Parcel Number: Property Address:303-045-000 303-045-000 303-045-000Mailing Address: CAMA Number:DIGIOIA THOMAS TR THOMAS D TRUST 99 HIGHBANK RD CAMA Number:Parcel Number: CAMA Number:303-045-000 303-045-000-068Mailing Address: CHAFFEE REVOCABLE TRUST	ан, корал ж
CAMA Number:303-045-000-067TRUSTProperty Address:99 HIGHBANK RD99 HIGHBANK RDParcel Number:303-045-000Mailing Address:CAMA Number:303-045-000-068CHAFFEE MARY V TR MARY V	
CAMA Number: 303-045-000-068 CHAFFEE REVOCABLE TRUST	IGIOIA
Property Address: 100 HIGHBANK RD 100 HIGHBANK ROAD FRANKLIN, MA 02038	
Parcel Number:303-045-000Mailing Address:VARSANI SPARSH JIGNESHBHACAMA Number:303-045-000-069VARSANI VARSHAProperty Address:57 BAYBERRY CMN57 BAYBERRY COMMON FRANKLIN, MA 02038	
Parcel Number:303-045-000Mailing Address:SULLIVAN BERNARD & REGINACAMA Number:303-045-000-070SULLIVAN LEGACY TR BERNIE &Property Address:58 BAYBERRY CMNREGINA58 BAYBERRY CMN58 BAYBERRY COMMONFRANKLIN, MA 02038	
Parcel Number:303-045-000Mailing Address:REILLY JOANNE GCAMA Number:303-045-000-07159 BAYBERRY COMMONProperty Address:59 BAYBERRY CMNFRANKLIN, MA 02038	" ~ ~ ~ ~ ~ ~ ~ ~
Parcel Number:303-045-000Mailing Address:KOKE RYAN KOKE STEPHANIECAMA Number:303-045-000-07260 BAYBERRY CMNProperty Address:60 BAYBERRY CMNFRANKLIN, MA 02038	



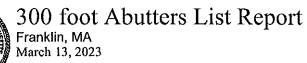
CAMA Number:303-045-000-080REVO TRProperty Address:68 BAYBERRY CMN68 BAYBERRY COMMON FRANKLIN, MA 02038Parcel Number:303-045-000Mailing Address:GILBERT MICHAEL K JOHNSTON SARAH JSARAH JProperty Address:9 SPRUCE POND RD9 SPRUCE POND RDFRANKLIN, MA 02038	and an and a second second			
CAMA Number:303.045-000-07462 BAYBERRY COMMON FRANKLIN, MA 02038Parcel Number:303.045-000Mailing Address:MORGANELLI MATTHEW GAMA Number:CAMA Number:303.045-000Mailing Address:CLAUSER RICHARD J & EILEEN TRS CLAUSER RICHARD J & EILEEN TRS CLAUSER RAMLY TRUSTCAMA Number:303.045-000Mailing Address:CLAUSER RICHARD J & EILEEN TRS CLAUSER RAMLY TRUSTCAMA Number:303.045-000Mailing Address:CLAUSER ROMMON FRANKLIN, MA 02038Parcel Number:303.045-000Mailing Address:BAYBERRY COMMON FRANKLIN, MA 02038Parcel Number:303.045-000Mailing Address:BURNS PAUL 65 BAYBERRY COMMON FRANKLIN, MA 02038Parcel Number:303.045-000Mailing Address:MCELMAN RONALD WILLIAM MCELMAN KRISTINE R 66 BAYBERRY COMMON FRANKLIN, MA 02038Parcel Number:303.045-000-078Mailing Address:BOLUCH STEPHEN FLETCHER CAROL 67 BAYBERRY COMMON FRANKLIN, MA 02038Parcel Number:303.045-000Mailing Address:BOLUCH STEPHEN FLETCHER CAROL 67 BAYBERRY COMMON FRANKLIN, MA 02038Parcel Number:303.045-000Mailing Address:BURCE PHEN FLETCHER CAROL 67 BAYBERRY COMMON FRANKLIN, MA 02038Parcel Number:303.045-000Mailing Address:BURCE PHIN FLETCHER CAROL 68 BAYBERRY COMProperty Address:68 BAYBERRY CMNFRANKLIN, MA 02038Parcel Number:303.045-000Mailing Address:GLBERT MICHAEL K JOHNSTON SARAH JProperty Address:9 SPRUCE POND RDSARAH JProperty Address:9 SPR	CAMA Number:	303-045-000-073	Mailing Address:	MCCARTHY REVOC TRST KEPPLE, JOHN S TR 61 BAYBERRY COMMON
CAMA Number:303-045-000-075G3 BAYBERRY COMMONProperty Address:63 BAYBERRY CMNFRANKLIN, MA 02038Parcel Number:303-045-000Mailing Address:CLAUSER RICHARD J & EILEEN TRSCAMA Number:303-045-000Mailing Address:CLAUSER RAILLY TRUSTParcel Number:303-045-000Mailing Address:BURNS PAULCAMA Number:303-045-000Mailing Address:BURNS PAULCAMA Number:303-045-000Mailing Address:BURNS PAULCAMA Number:303-045-000Mailing Address:BURNS PAULCAMA Number:303-045-000Mailing Address:MCELMAN RONALD WILLIAM MCELMAN RRAIKLIN, MA 02038Parcel Number:303-045-000Mailing Address:MCELMAN RONALD WILLIAM MCELMAN RRAINKLIN, MA 02038Parcel Number:303-045-000Mailing Address:BOLUCH STEPHEN FLETCHER CAROL 67 BAYBERRY COMMON FRAINKLIN, MA 02038Parcel Number:303-045-000Mailing Address:BOLUCH STEPHEN FLETCHER CAROL 67 BAYBERRY COMMON FRAINKLIN, MA 02038Parcel Number:303-045-000Mailing Address:BCLUCH STEPHEN FLETCHER CAROL 	CAMA Number:	303-045-000-074	Mailing Address:	62 BAYBERRY COMMON
CAMA Number: Property Address:303-045-000-076 64 BAYBERRY CMNCLAUSER FAMILY TRUST 64 BAYBERRY COMMON FRANKLIN, MA 02038Parcel Number: Property Address:303-045-000 65 BAYBERRY CMNMailing Address: 66 BAYBERRY COMMON FRANKLIN, MA 02038Parcel Number: Property Address:303-045-000 66 BAYBERRY CMNMailing Address: 66 BAYBERRY COMMON FRANKLIN, MA 02038Parcel Number: Property Address:303-045-000 66 BAYBERRY CMNMailing Address: 66 BAYBERRY COMMON FRANKLIN, MA 02038Parcel Number: Property Address:303-045-000 67 BAYBERRY COMNMailing Address: 66 BAYBERRY COMMON FRANKLIN, MA 02038Parcel Number: Property Address:303-045-000 67 BAYBERRY COMNMailing Address: 67 BAYBERRY COMMON FRANKLIN, MA 02038Parcel Number: Property Address:303-045-000 68 BAYBERRY COMNMailing Address: FRANKLIN, MA 02038Parcel Number: Property Address:303-045-000 68 BAYBERRY COMNMailing Address: FRANKLIN, MA 02038Parcel Number: Property Address:303-045-000 68 BAYBERRY COMNMailing Address: FRANKLIN, MA 02038Parcel Number: Property Address:303-045-000 68 BAYBERRY COMNMailing Address: SARAH J 9 SPRUCE POND RDParcel Number: Property Address:303-045-000 68 BAYBERRY CMNMailing Address: SARAH J 9 SPRUCE POND RDParcel Number: Property Address:303-045-000 10 SPRUCE POND RDMailing Address: 9 SPRUCE POND RDParcel Number: CAMA Number: 303-045-000 CAMA Number:303-045-000 303-045-000 303-045-000 303-045-000 303-045-000 303	CAMA Number:	303-045-000-075	Mailing Address:	63 BAYBERRY COMMON
CAMA Number:303-045-000-07765 BAYBERRY COMMON FRANKLIN, MA 02038Parcel Number:303-045-000 303-045-000-078Mailing Address:MCELMAN RONALD WILLIAM MCELMAN KRISTINE RParcel Number:303-045-000-078KRISTINE R66 BAYBERRY COMMON FRANKLIN, MA 02038Parcel Number:303-045-000 303-045-000-079Mailing Address:MCELMAN RONALD WILLIAM MCELMAN KRISTINE RParcel Number:303-045-000 303-045-000-079Mailing Address:BOLUCH STEPHEN FLETCHER CAROL 67 BAYBERRY COMMON FRANKLIN, MA 02038Parcel Number:303-045-000 303-045-000-080Mailing Address:HICKOX LYNNE G TR LYNNE G. HICKOX REVO TR REVO TR REVO TRProperty Address:68 BAYBERRY CMNMailing Address:HICKOX LYNNE G TR LYNNE G. HICKOX REVO TR BAYBERRY COMMON FRANKLIN, MA 02038Parcel Number:303-045-000 303-045-000-081Mailing Address:GILBERT MICHAEL K JOHNSTON SARAH JProperty Address:9 SPRUCE POND RDParcel Number:303-045-000-082 SARAH JParcel Number:303-045-000 303-045-000-082Mailing Address:BERGER EDWARD H BERGER NANCY D I SPRUCE POND RD FRANKLIN, MA 02038Parcel Number:303-045-000 303-045-000-083Mailing Address:SHAW KAREN A TR KAREN A SHAW LIVING TRUST TI SPRUCE POND RDParcel Number:303-045-000 303-045-000-083Mailing Address:CORMIER FRANCIS J TR FRANCIS CORMIER FRANKLIN, MA 02038Parcel Number:303-045-000 303-045-000-083Mailing Address:CORMIER FRANCIS J TR FRANCIS CORMIER FRANKLIN, MA 02038Parcel Number: </td <td>CAMA Number:</td> <td>303-045-000-076</td> <td>Mailing Address:</td> <td>CLAUSER FAMILY TRUST 64 BAYBERRY COMMON</td>	CAMA Number:	303-045-000-076	Mailing Address:	CLAUSER FAMILY TRUST 64 BAYBERRY COMMON
CAMA Number: Property Address:303-045-000-078 66 BAYBERRY CMNKRISTINE R 66 BAYBERRY COMMON 	CAMA Number:	303-045-000-077	Mailing Address:	65 BAYBERRY COMMON
CAMA Number: Property Address:303-045-000-079 67 BAYBERRY CMN67 BAYBERRY COMMON FRANKLIN, MA 02038Parcel Number: CAMA Number: Property Address:303-045-000 68 BAYBERRY CMNMailing Address: 68 BAYBERRY COMMON FRANKLIN, MA 02038HICKOX LYNNE G TR LYNNE G. HICKOX REVO TR 68 BAYBERRY COMMON FRANKLIN, MA 02038Parcel Number: CAMA Number: Property Address:303-045-000 9 SPRUCE POND RDMailing Address: 68 BAYBERRY COMMON FRANKLIN, MA 02038Parcel Number: CAMA Number: Property Address:303-045-000 9 SPRUCE POND RDMailing Address: 9 SPRUCE POND RDBERGER EDWARD H FRANKLIN, MA 02038Parcel Number: CAMA Number: Property Address:303-045-000 10 SPRUCE POND RDMailing Address: 9 SPRUCE POND RDBERGER EDWARD H FRANKLIN, MA 02038Parcel Number: CAMA Number: Property Address:303-045-000 10 SPRUCE POND RDMailing Address: 11 SPRUCE POND RDSHAW KAREN A TR FRANKLIN, MA 02038Parcel Number: CAMA Number: Property Address:303-045-000 11 SPRUCE POND RDMailing Address: SHAW KAREN A TR FRANKLIN, MA 02038Parcel Number: CAMA Number: Property Address:303-045-000 11 SPRUCE POND RDMailing Address: CORMIER FRANCIS J TR FRANCIS CORMIER FRANCIS J TR FRANCIS CORMIER FAMILY TRUST 12 SPRUCE POND RD	CAMA Number:	303-045-000-078	Mailing Address:	KRISTINE R 66 BAYBERRY COMMON
CAMA Number: Property Address:303-045-000-080 68 BAYBERRY CMNREVO TR 68 BAYBERRY COMMON 	CAMA Number:	303-045-000-079	Mailing Address:	67 BAYBERRY COMMON
CAMA Number:303-045-000-081 9 SPRUCE POND RDSARAH J 9 SPRUCE POND RDProperty Address:9 SPRUCE POND RD9 SPRUCE POND RD FRANKLIN, MA 02038Parcel Number:303-045-000 303-045-000-082 Property Address:303-045-000-082 10 SPRUCE POND RDMailing Address:Berger Number:303-045-000 303-045-000-083 Property Address:303-045-000 10 SPRUCE POND RDMailing Address:Parcel Number:303-045-000 303-045-000-083 Property Address:Mailing Address:SHAW KAREN A TR KAREN A SHAW LIVING TRUST 11 SPRUCE POND RDParcel Number:303-045-000 303-045-000-083 Property Address:Mailing Address:CORMIER FRANCIS J TR FRANCIS CORMIER FRANCIS J TR FRANCIS CORMIER FAMILY TRUST 12 SPRUCE POND RD	CAMA Number:	303-045-000-080	Mailing Address:	68 BAYBERRY COMMON
CAMA Number: Property Address:303-045-000-082 10 SPRUCE POND RD10 SPRUCE POND RD10 SPRUCE POND RDParcel Number: CAMA Number: Property Address:303-045-000 303-045-000-083 11 SPRUCE POND RDMailing Address: Hailing Address:SHAW KAREN A TR KAREN A SHAW LIVING TRUST 11 SPRUCE POND RDParcel Number: Parcel Number: CAMA Number: Property Address:303-045-000 303-045-000 303-045-000-084 12 SPRUCE POND RDMailing Address: Mailing Address:CORMIER FRANCIS J TR FRANCIS CORMIER FAMILY TRUST 12 SPRUCE POND RD	CAMA Number:	303-045-000-081	Mailing Address:	SARAH J 9 SPRUCE POND RD
CAMA Number:303-045-000-083LIVING TRUSTProperty Address:11 SPRUCE POND RD11 SPRUCE POND RDParcel Number:303-045-000Mailing Address:CAMA Number:303-045-000-084CORMIER FRANCIS J TR FRANCISProperty Address:12 SPRUCE POND RD12 SPRUCE POND RD	CAMA Number:	303-045-000-082	Mailing Address:	
CAMA Number: 303-045-000-084 CORMIER FAMILY TRUST Property Address: 12 SPRUCE POND RD 12 SPRUCE POND RD	CAMA Number:	303-045-000-083	Mailing Address:	LIVING TRUST 11 SPRUCE POND RD
	CAMA Number:	303-045-000-084	Mailing Address:	CORMIER FAMILY TRUST 12 SPRUCE POND RD

Con Technologues www.cai-tech.com This information is believed to be correct but is subject to change and is not warrantied.

Page 19 of 23



and the second second			
Parcel Number:	303-045-000	Mailing Address:	LANGLEY PAUL G
CAMA Number:	303-045-000-085		13 SPRUCE POND RD
Property Address:	13 SPRUCE POND RD		FRANKLIN, MA 02038
Parcel Number:	303-045-000	Mailing Address:	WHITON MARY JANE G
CAMA Number:	303-045-000-086		14 SPRUCE POND RD
Property Address:	14 SPRUCE POND RD		FRANKLIN, MA 02038
Parcel Number:	303-045-000	Mailing Address:	RIVERA DENISE A
CAMA Number:	303-045-000-087		15 SPRUCE POND
Property Address:	15 SPRUCE POND RD		FRANKLIN, MA 02038
Parcel Number: CAMA Number: Property Address:	303-045-000 303-045-000-088 16 SPRUCE POND RD	Mailing Address:	BISCAIA CATARINA R TRS CATARINA R BISCIA REV TR 16 SPRUCE POND RD FRANKLIN, MA 02038
Parcel Number: CAMA Number: Property Address:	303-045-000 303-045-000-089 17 SPRUCE POND RD	Mailing Address:	DENGOS ANDREW F JR DENGOS KATHY L 17 SPRUCE POND RD FRANKLIN, MA 02038
Parcel Number:	303-045-000	Mailing Address:	LIPOVSKY ALEX LIPOVSKY JENNIFER
CAMA Number:	303-045-000-090		18 SPRUCE POND RD
Property Address:	18 SPRUCE POND RD		FRANKLIN, MA 02038
Parcel Number:	303-045-000	Mailing Address:	COLEMAN PAUL CAFFERKY BRIAN
CAMA Number:	303-045-000-091		19 SPRUCE POND RD
Property Address:	19 SPRUCE POND RD		FRANKLIN, MA 02038
Parcel Number:	303-045-000	Mailing Address:	KELLEY SUSAN R
CAMA Number:	303-045-000-092		20 SPRUCE POND RD
Property Address:	20 SPRUCE POND RD		FRANKLIN, MA 02038
Parcel Number: CAMA Number: Property Address:	303-045-000 303-045-000-093 21 SPRUCE POND RD	Mailing Address:	MANNING BARBARA L TR FRANCIS & BARBARA FAMILY IRREV 21 SPRUCE POND RD FRANKLIN, MA 02038
Parcel Number:	303-045-000	Mailing Address:	DELEON NIURKA E
CAMA Number:	303-045-000-094		22 SPRUCE POND RD
Property Address:	22 SPRUCE POND RD		FRANKLIN, MA 02038
Parcel Number:	303-045-000	Mailing Address:	PADULA DIANE M
CAMA Number:	303-045-000-095		23 SPRUCE POND RD
Property Address:	23 SPRUCE POND RD		FRANKLIN, MA 02038
Parcel Number:	303-045-000	Mailing Address:	BLAINE VALERIE I L/E BLAINE LOUIS P
CAMA Number:	303-045-000-096		24 SPRUCE POND RD
Property Address:	24 SPRUCE POND RD		FRANKLIN, MA 02038





Parcel Number:	303-045-000	Mailing Address:	NARDONE MARILYN
CAMA Number:	303-045-000-097		25 SPRUCE POND RD
Property Address:	25 SPRUCE POND RD		FRANKLIN, MA 02038
Parcel Number: CAMA Number: Property Address:	303-045-000 303-045-000-098 26 SPRUCE POND RD	Mailing Address:	MCNAMARA EDWARD P & DEBRA L 26 SPRUCE POND RD REALTY TRUST 26 SPRUCE POND RD FRANKLIN, MA 02038
Parcel Number:	303-045-000	Mailing Address:	MCVANE MARILYN F
CAMA Number:	303-045-000-099		27 SPRUCE POND RD
Property Address:	27 SPRUCE POND RD		FRANKLIN, MA 02038
Parcel Number:	303-045-000	Mailing Address:	MACKLIN KENNETH P
CAMA Number:	303-045-000-100		28 SPRUCE POND RD
Property Address:	28 SPRUCE POND RD		FRANKLIN, MA 02038
Parcel Number: CAMA Number: Property Address:	303-046-000 303-046-000-000 700 UNION ST	Mailing Address:	750 UNION ST LLC C/O ROGER KALDAWY 9 TRAILSIDE WAY NORFOLK, MA 02056
Parcel Number: CAMA Number: Property Address:	303-047-000 303-047-000-000 UNION ST	Mailing Address:	750 UNION ST LLC C/O ROGER KALDAWY 9 TRAILSIDE WAY NORFOLK, MA 02056
Parcel Number: CAMA Number: Property Address:	303-048-000 303-048-000-000 466 KING ST	Mailing Address:	HOTEL BUILDING CORPORATION ATTN: TAGE PO BOX 386 WESTON, MA 02493
Parcel Number:	303-099-000	Mailing Address:	HEALY MAGGI S HEALY RICHARD J
CAMA Number:	303-099-000-000		7 ODYSSEY LN
Property Address:	7 ODYSSEY LN		FRANKLIN, MA 02038
Parcel Number:	303-100-000	Mailing Address:	SHUMWAY STUART D
CAMA Number:	303-100-000-000		5 ODYSSEY LN
Property Address:	5 ODYSSEY LN		FRANKLIN, MA 02038
Parcel Number: CAMA Number: Property Address:	303-106-000 303-106-000-000 407 KING ST	Mailing Address:	BARTLETT PAUL J & VICTORIA J TRS BARTLETT FAMILY REVOC TRUST 407 KING ST FRANKLIN, MA 02038
Parcel Number:	303-107-000	Mailing Address:	LAVALLEE RAYMOND R
CAMA Number:	303-107-000-000		405 KING ST
Property Address:	405 KING ST		FRANKLIN, MA 02038
Parcel Number: CAMA Number: Property Address:	303-108-000 303-108-000-000 403 KING ST	Mailing Address:	GARDNER WILLIAM J TR WILLIAM J GARDNER FAM TRUST 403 KING ST FRANKLIN, MA 02038

CAT Dethicologies www.cai-tech.com This information is believed to be correct but is subject to change and is not warrantied.

Page 21 of 23



Parcel Number:	303-109-000	Mailing Address:	MORRISON PATRICIA
CAMA Number:	303-109-000-000		401 KING ST
Property Address:	401 KING ST		FRANKLIN, MA 02038
Parcel Number:	314-001-000	Mailing Address:	FAIRWEATHER DINA M
CAMA Number:	314-001-000-000		18 LOCKEWOOD DR
Property Address:	18 LOCKEWOOD DR		FRANKLIN, MA 02038
Parcel Number: CAMA Number: Property Address:	314-002-000 314-002-000-000 19 LOCKEWOOD DR	Mailing Address:	CHELOTTI JASON CHELOTTI KATHERINE L 19 LOCKEWOOD DR FRANKLIN, MA 02038
Parcel Number: CAMA Number: Property Address:	314-003-000 314-003-000-000 17 LOCKEWOOD DR	Mailing Address:	DADDARIO JOHN L JR DADDARIO CAROL M 17 LOCKEWOOD DR FRANKLIN, MA 02038
Parcel Number:	314-004-000	Mailing Address:	FUSI KEVIN M FUSI CHRISTIE N
CAMA Number:	314-004-000-000		15 LOCKEWOOD DR
Property Address:	15 LOCKEWOOD DR		FRANKLIN, MA 02038
Parcel Number: CAMA Number: Property Address:	314-005-000 314-005-000-000 750 UNION ST	Mailing Address:	750 REALTY MEDICAL LLC C/O ROGER KALDAWY 9 TRAILSIDE WAY NORFOLK, MA 02056
Parcel Number: CAMA Number: Property Address:	314-006-000 314-006-000-000 758 UNION ST	Mailing Address:	UNION HOMES CONDO ASSOC C/O CADORETTE AMBER M 758 UNION ST UT 1A FRANKLIN, MA 02038
Parcel Number:	314-006-000	Mailing Address:	SANCHEZ ARYANY C
CAMA Number:	314-006-000-001		758 UNION ST_UT 1A
Property Address:	758 UNION ST		FRANKLIN, MA 02038
Parcel Number:	314-006-000	Mailing Address:	NAMILE RAJESH
CAMA Number:	314-006-000-002		760 UNION ST
Property Address:	760 UNION ST		FRANKLIN, MA 02038
Parcel Number: CAMA Number: Property Address:	314-007-000 314-007-000-000 762 UNION ST	Mailing Address:	UNION HOMES CONDO ASSOC C/O VANLOAN DAVID& KIMBERLY 762 UNION ST FRANKLIN, MA 02038
Parcel Number: CAMA Number: Property Address:	314-007-000 314-007-000-001 762 UNION ST	Mailing Address:	er an eine an eine frein eine an eine an eine eine eine eine
Parcel Number:	314-007-000	Mailing Address:	MOURA RONILDA DORNELES
CAMA Number:	314-007-000-002		764 UNION ST #2B
Property Address:	764 UNION ST		FRANKLIN, MA 02038

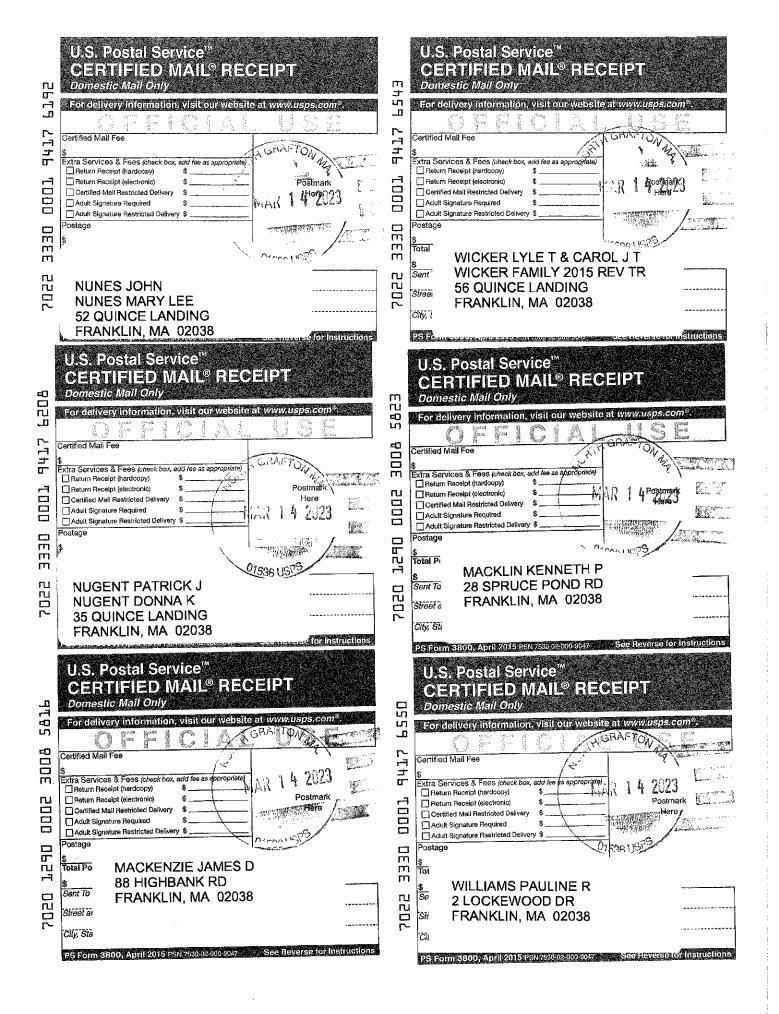


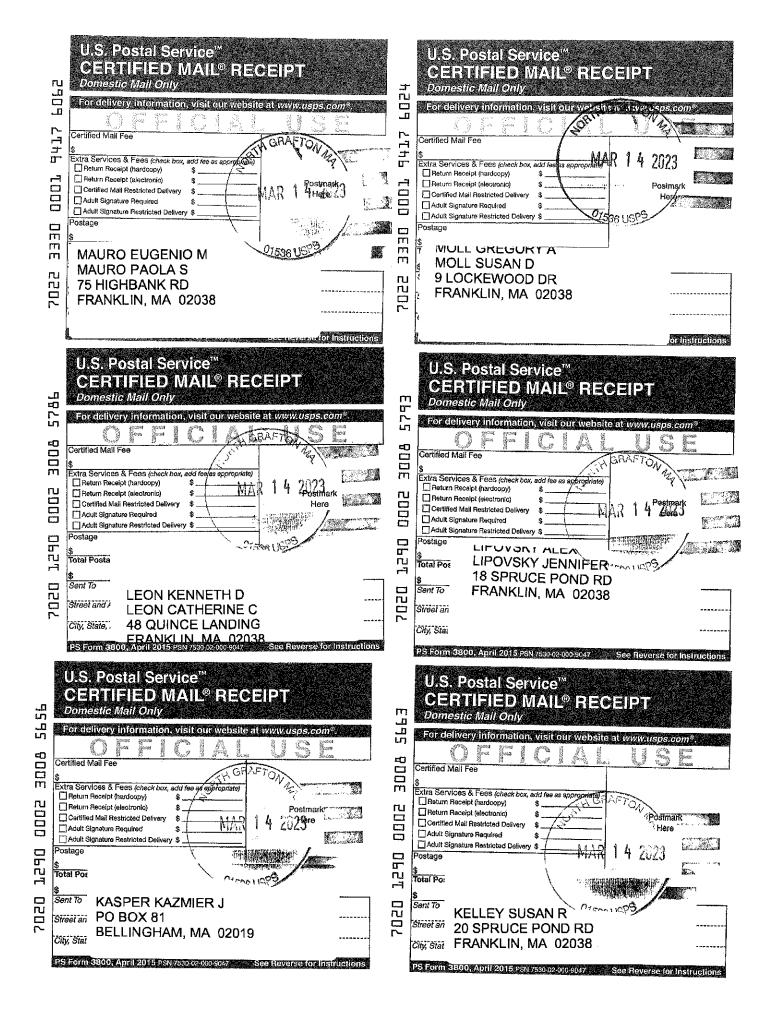
	annina lun			
CA	rcel Number: MA Number: operty Address:	314-008-000 314-008-000-000 766 UNION ST	Mailing Address:	MAGGIO MARK GALVIN MARYKATE 766 UNION ST FRANKLIN, MA 02038
CA	rcel Number: MA Number: operty Address:	314-009-000 314-009-000-000 UNION ST	Mailing Address:	HILL DANIEL P 1004 WESTERN AVE DIXMONT, ME 04932-3416
CA	rcel Number: MA Number: operty Address:	314-010-000 314-010-000-000 UNION ST	Mailing Address:	FRANKLIN TOWN OF 355 EAST CENTRAL STREET FRANKLIN, MA 02038
CA	rcel Number: MA Number: operty Address:	314-013-000 314-013-000-000 759 UNION ST	Mailing Address:	PVG ONE LLC 164 WASHINGTON ST PLAINVILLE, MA 025762
CA	rcel Number: MA Number: operty Address:	314-014-000 314-014-000-000 755 UNION ST	Mailing Address:	MILFORD WHITINSVILLE REG HOSP DIRECTOR OF FISCAL SERVICES 14 PROSPECT ST MILFORD, MA 01757
CA	rcel Number: MA Number: operty Address:	314-015-000 314-015-000-000 735 UNION ST	Mailing Address:	735 UNION FRANKLIN LLC JHM LLC 735 UNION ST FRANKLIN, MA 02038
CA	rcel Number: MA Number: operty Address:	314-016-000 314-016-000-000 725 UNION ST	Mailing Address:	4SQ FRANKLIN REALTY LLC 83 HARTWELL AVE LEXINGTON, MA 02421
CA	rcel Number: MA Number: operty Address:	315-045-000 315-045-000-000 121 FALL LN	Mailing Address:	PATEL BHAVNABEN D PATEL DINESHKUMAR A 121 FALL LANE FRANKLIN, MA 02038
CA	rcel Number: MA Number: operty Address:	315-046-000 315-046-000-000 117 FALL LN	Mailing Address:	GAVRILLES PETER EVAN GAVRILLES CHRISTINE VIRGINIA 117 FALL LANE FRANKLIN, MA 02038
CA	rcel Number: MA Number: operty Address:	315-047-000 315-047-000-000 113 FALL LN	Mailing Address:	MAPLE KEVIN M MAPLE KIM M 113 FALL LANE FRANKLIN, MA 02038
	化化物学 化电子计 医疗工作的		18/ .	11-10-12-101

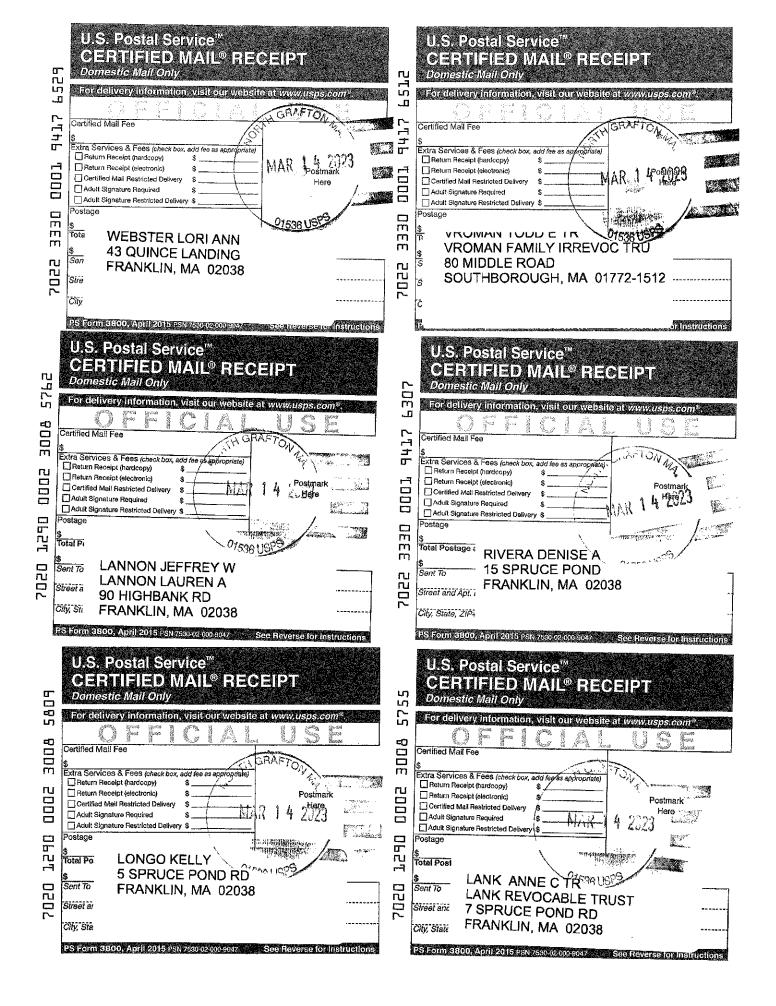
Derrith Nogle, 3-13-2023

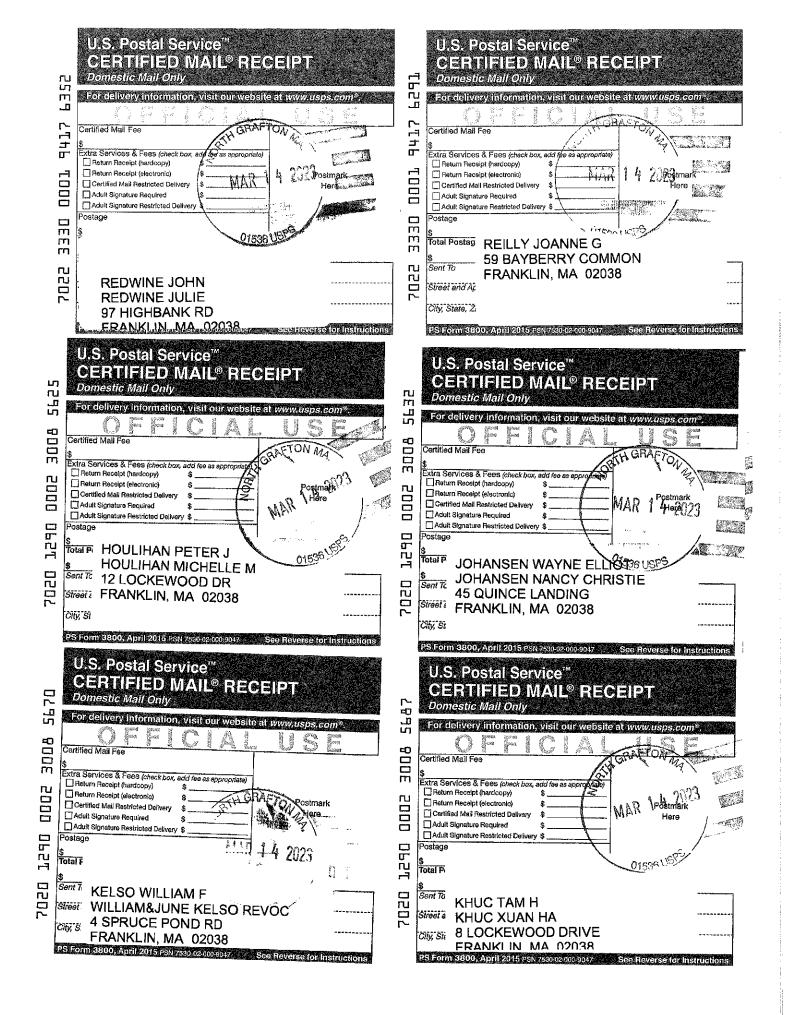
GAT <u>Technologies</u> www.cai-tech.com This information is believed to be correct but is subject to change and is not warrantied.

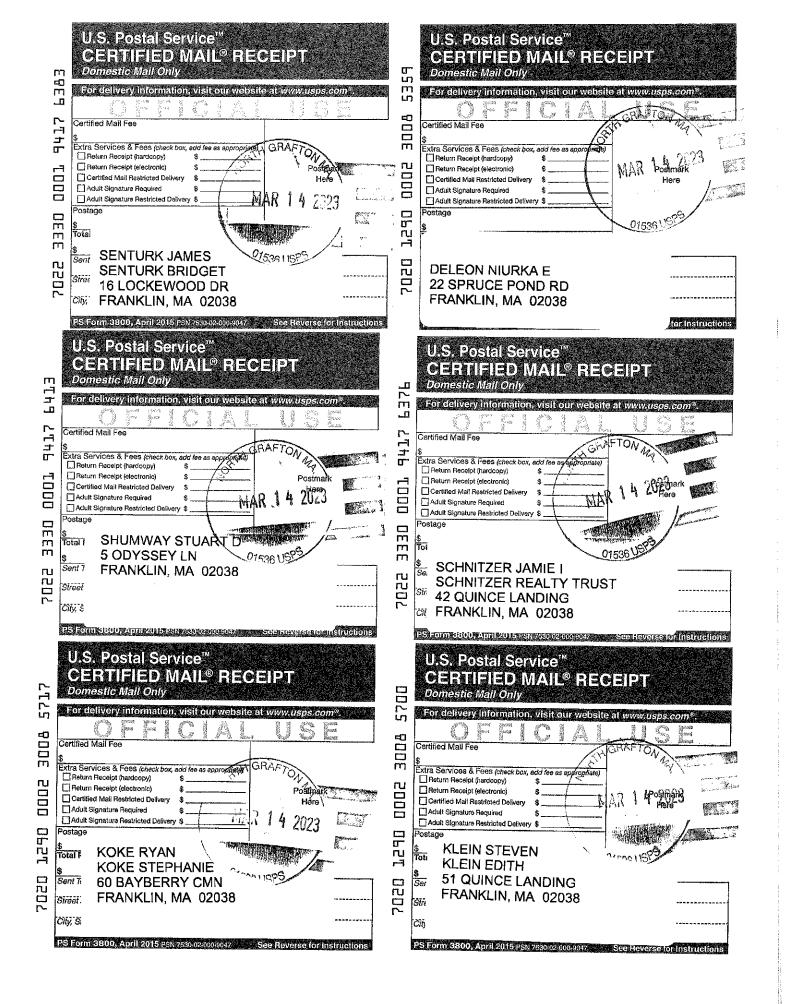
Page 23 of 23

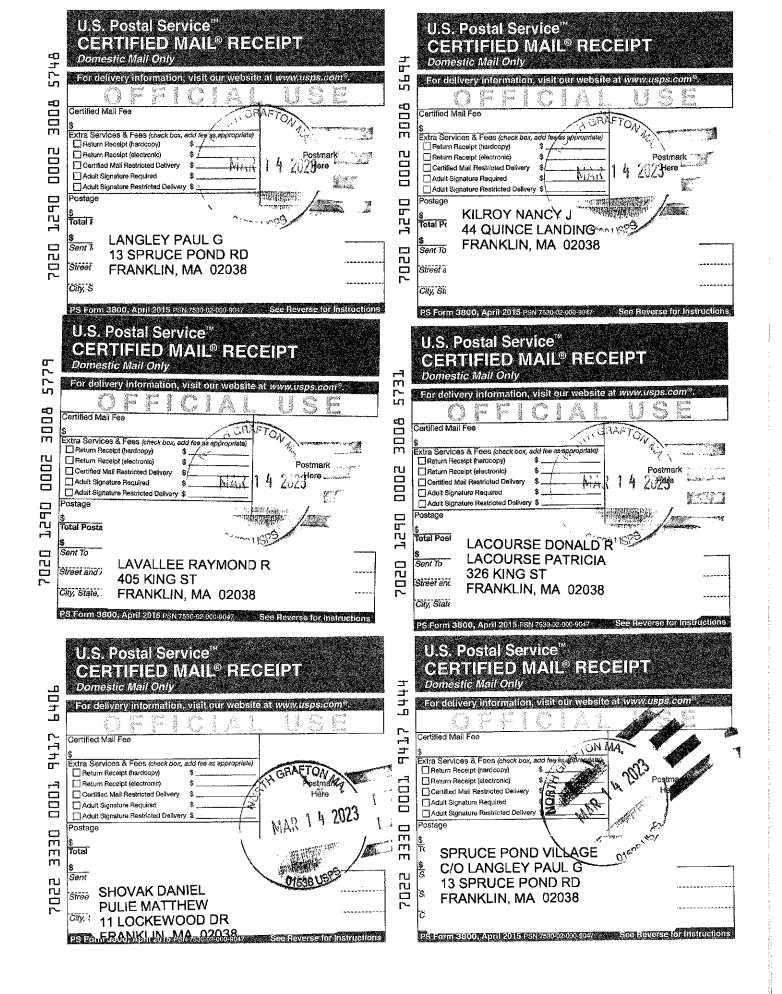


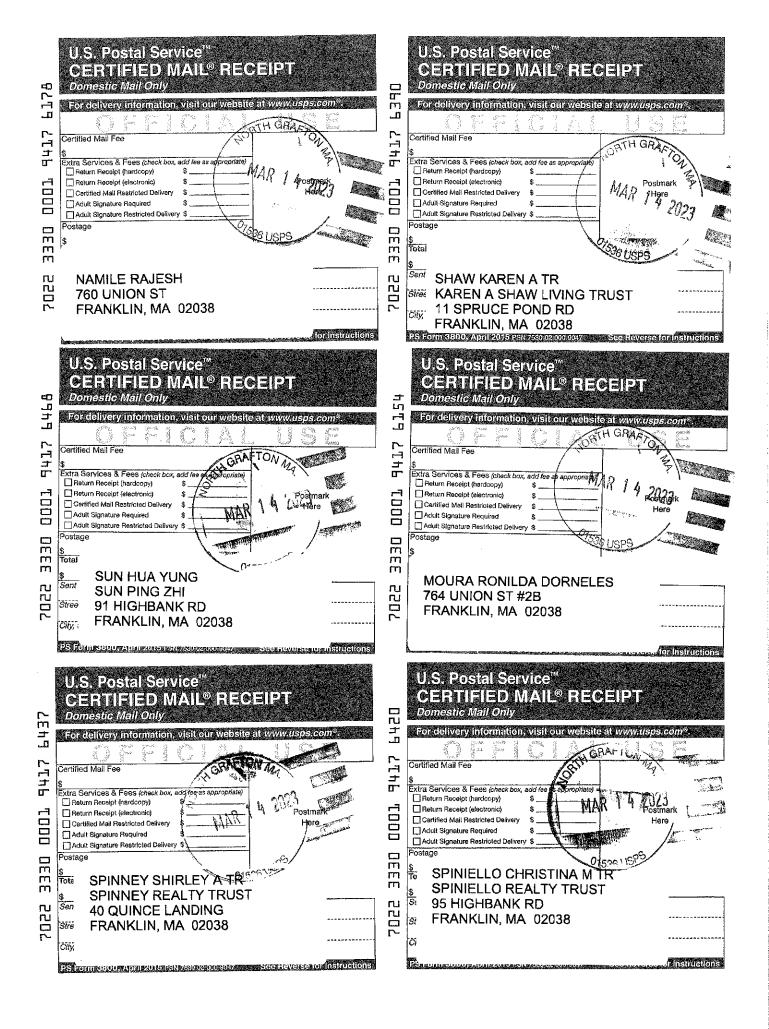


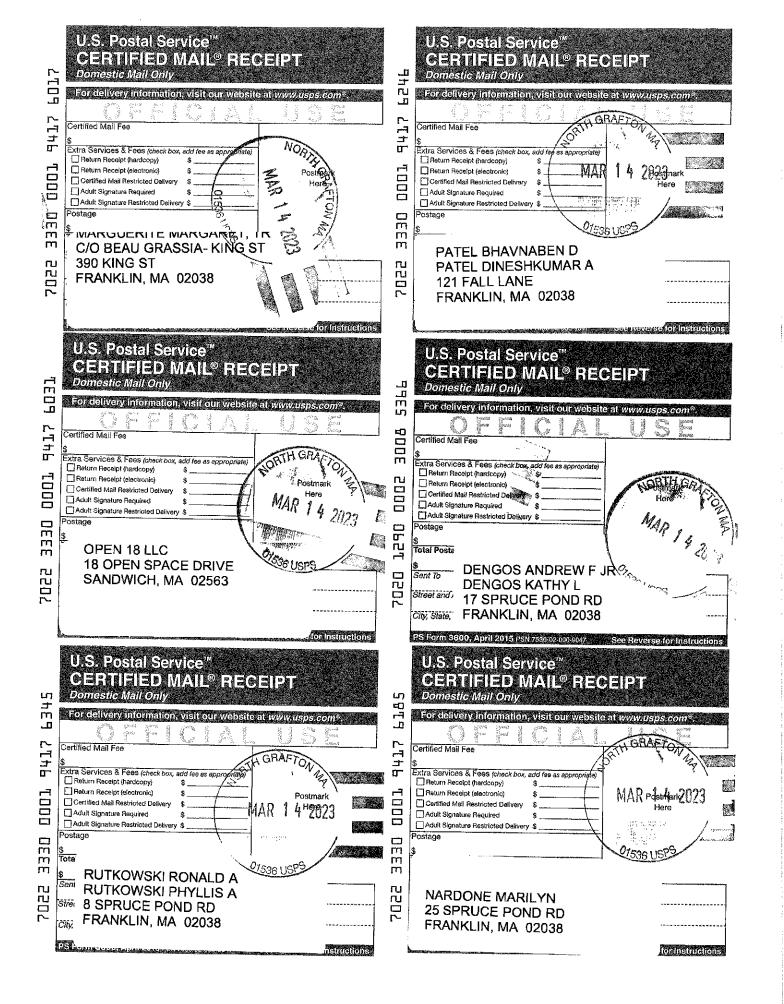


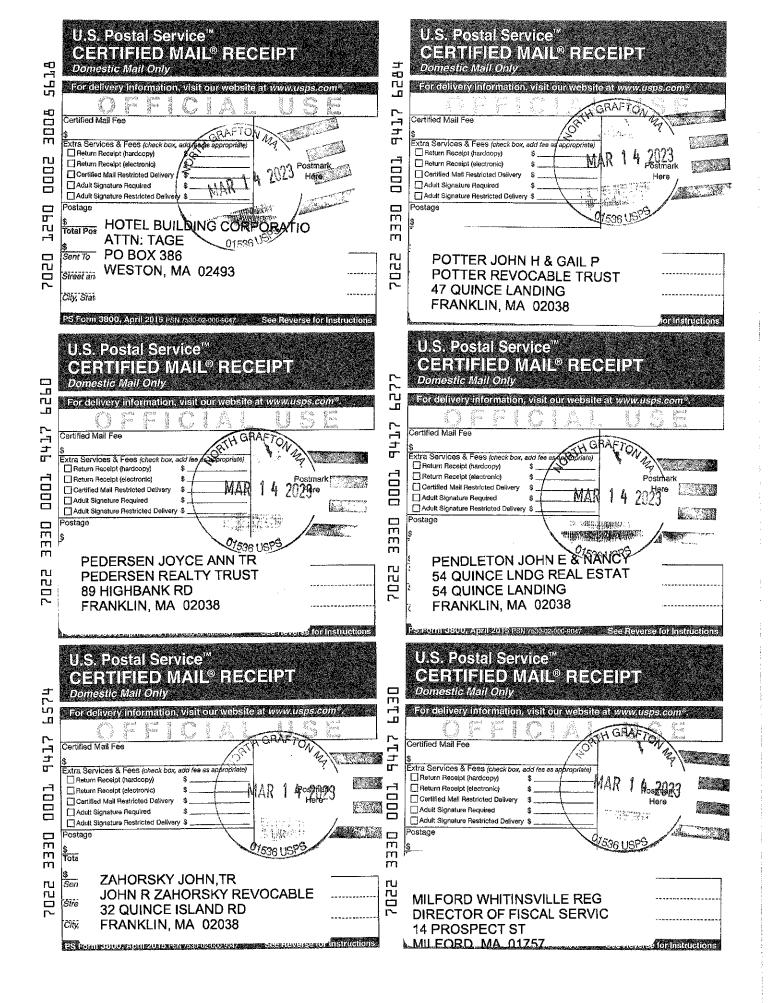


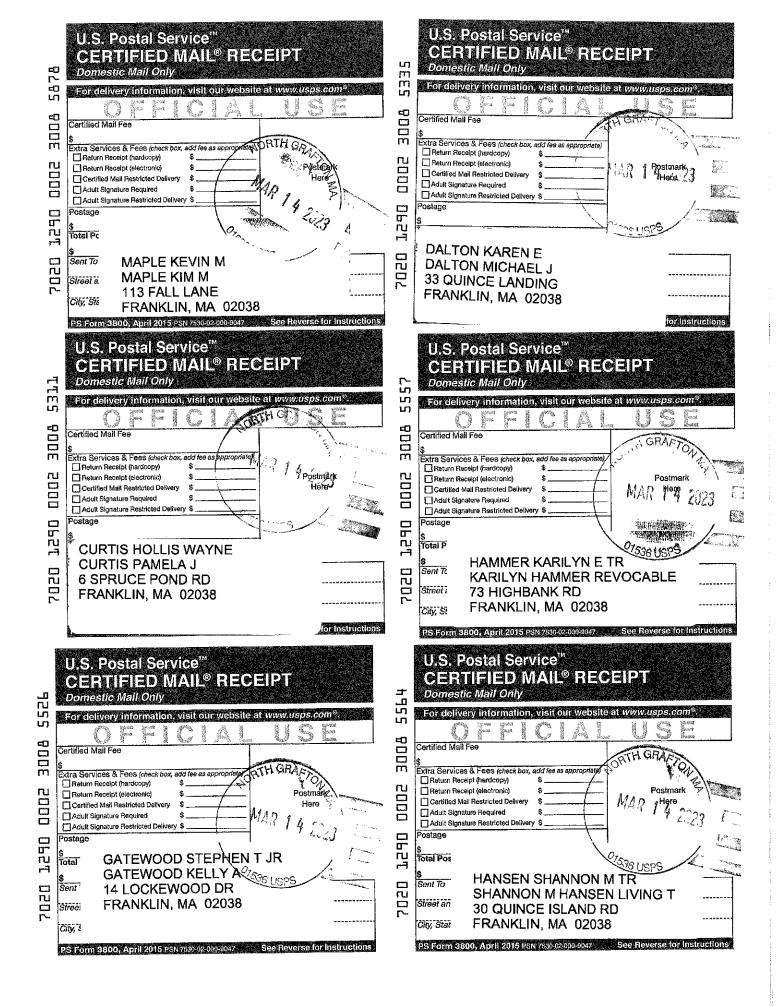


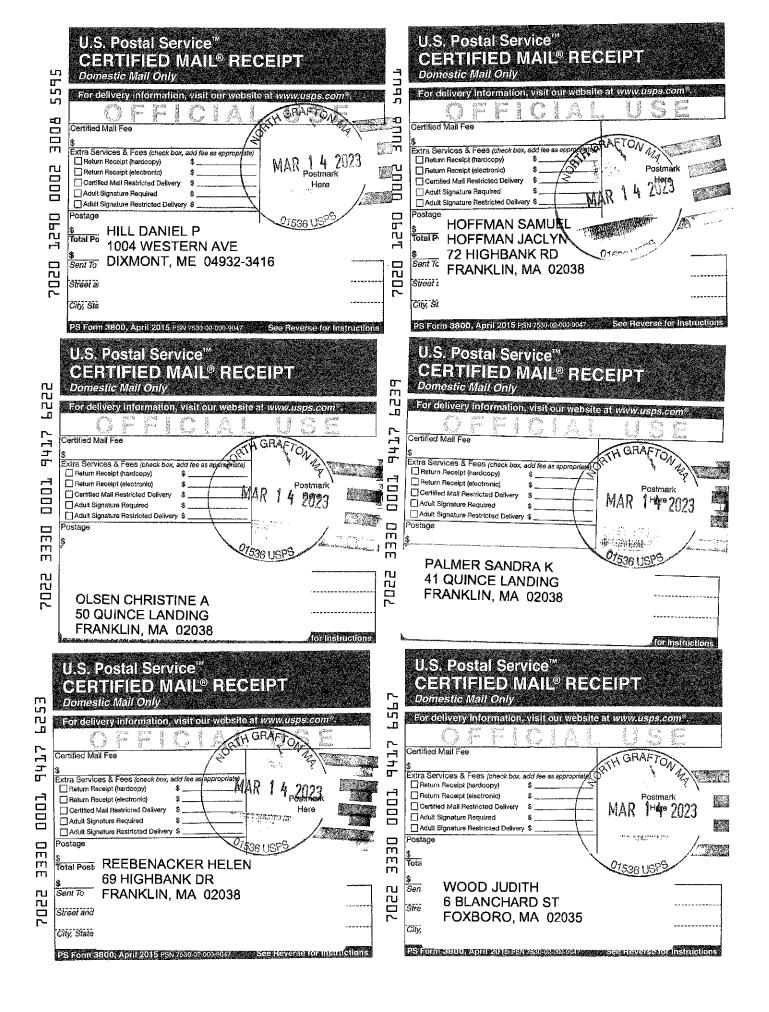


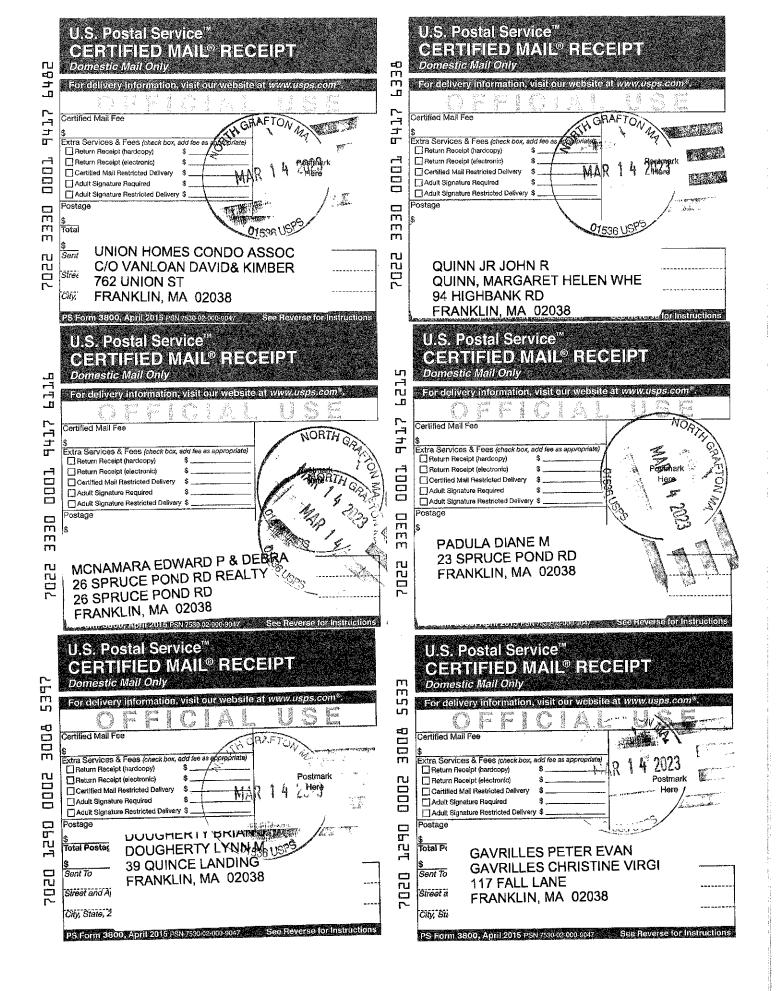


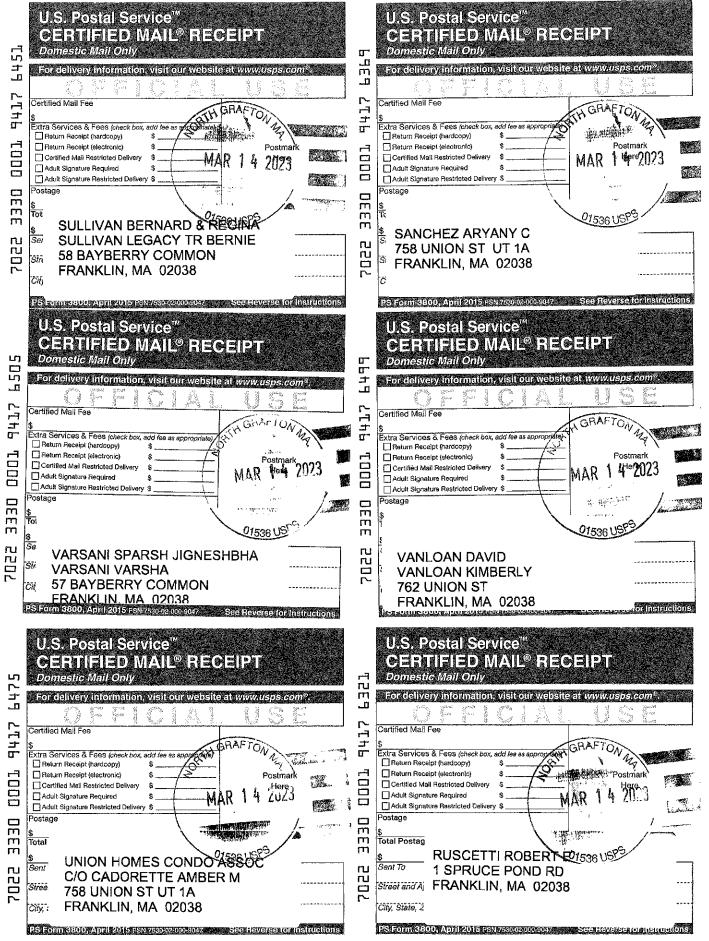


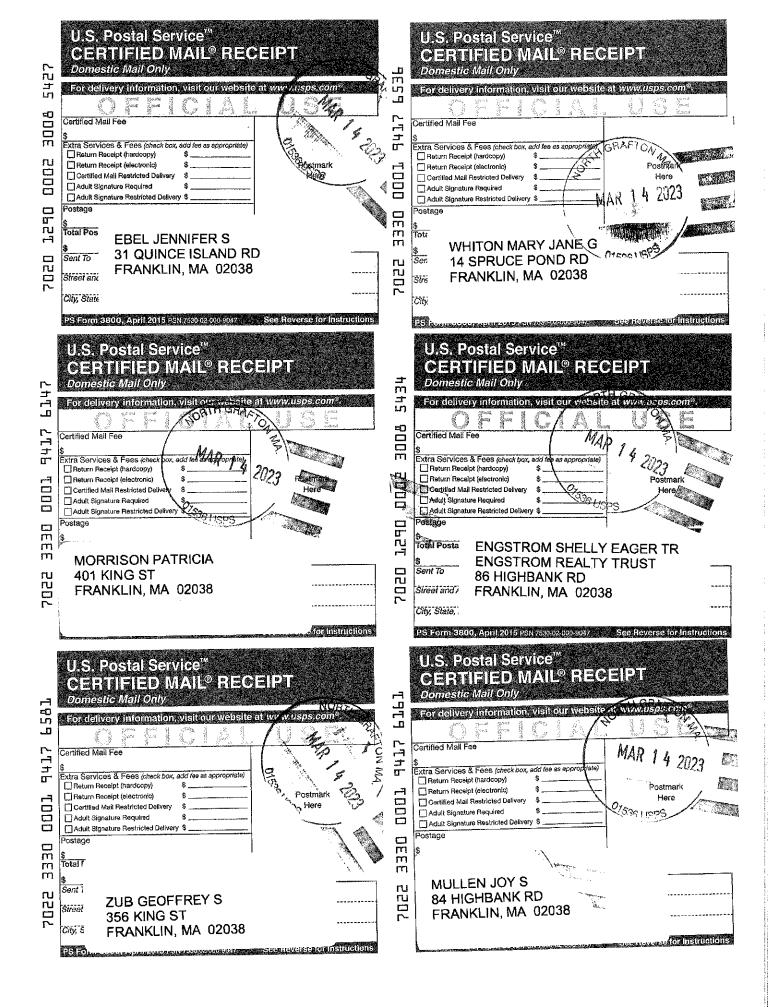


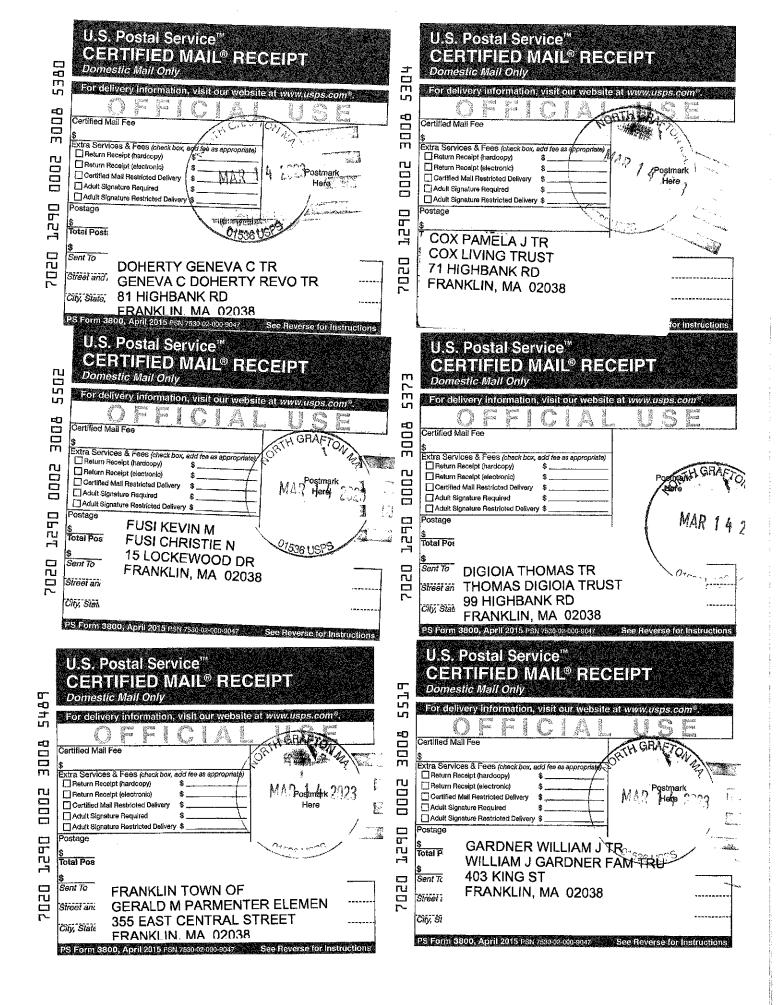


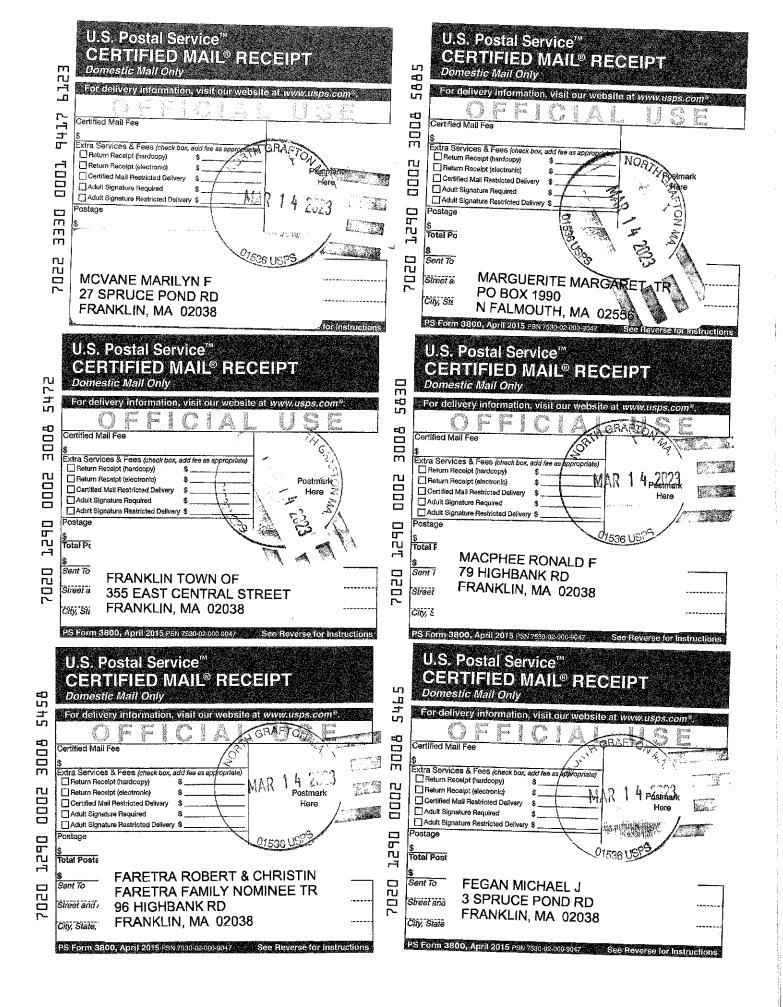


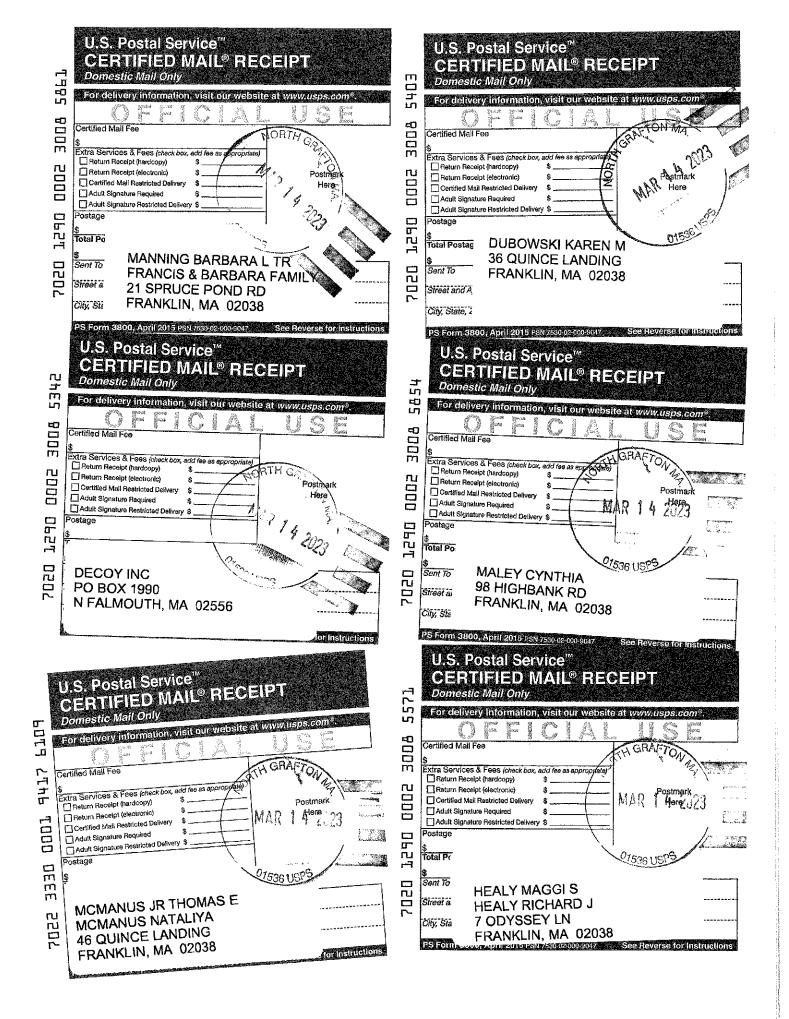


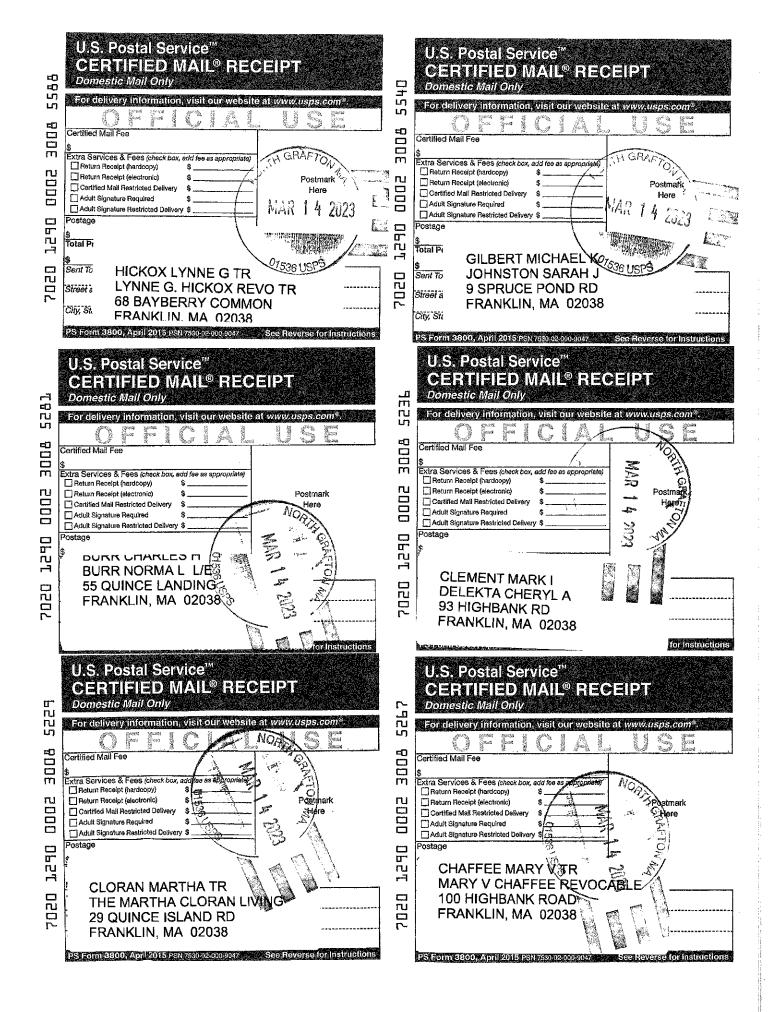


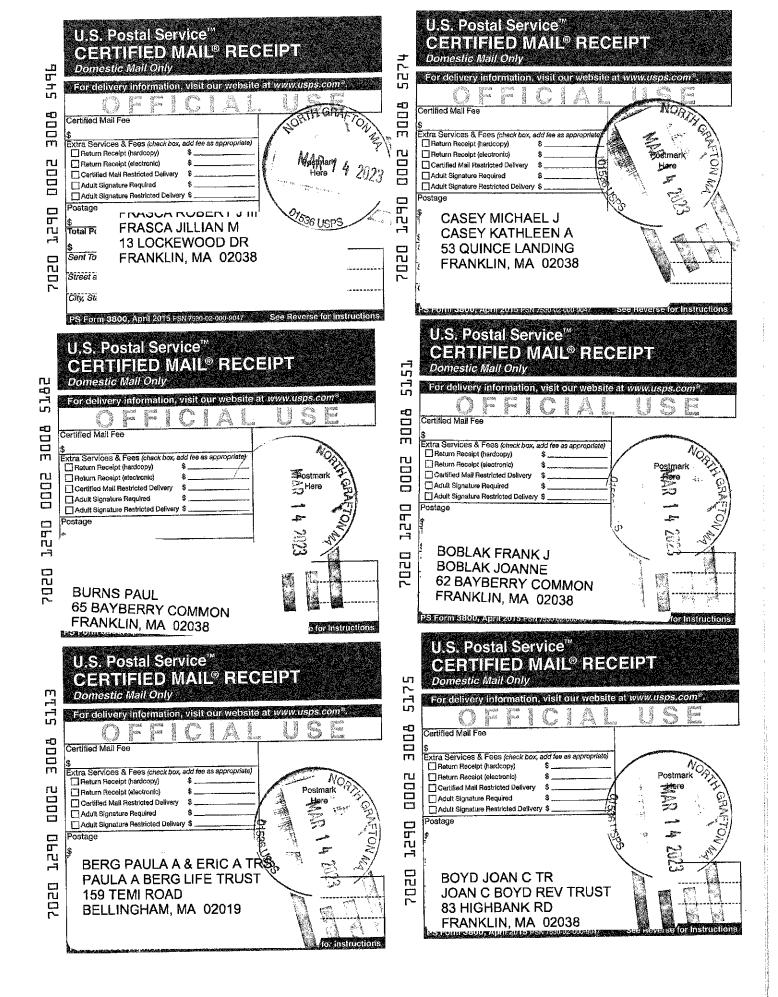


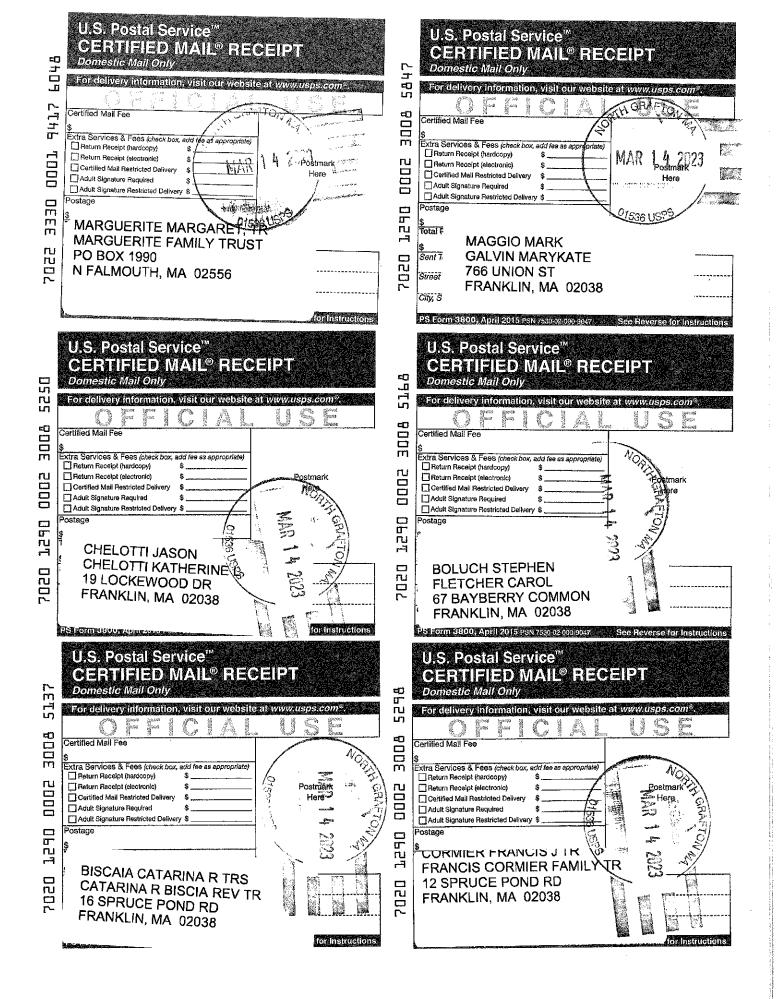


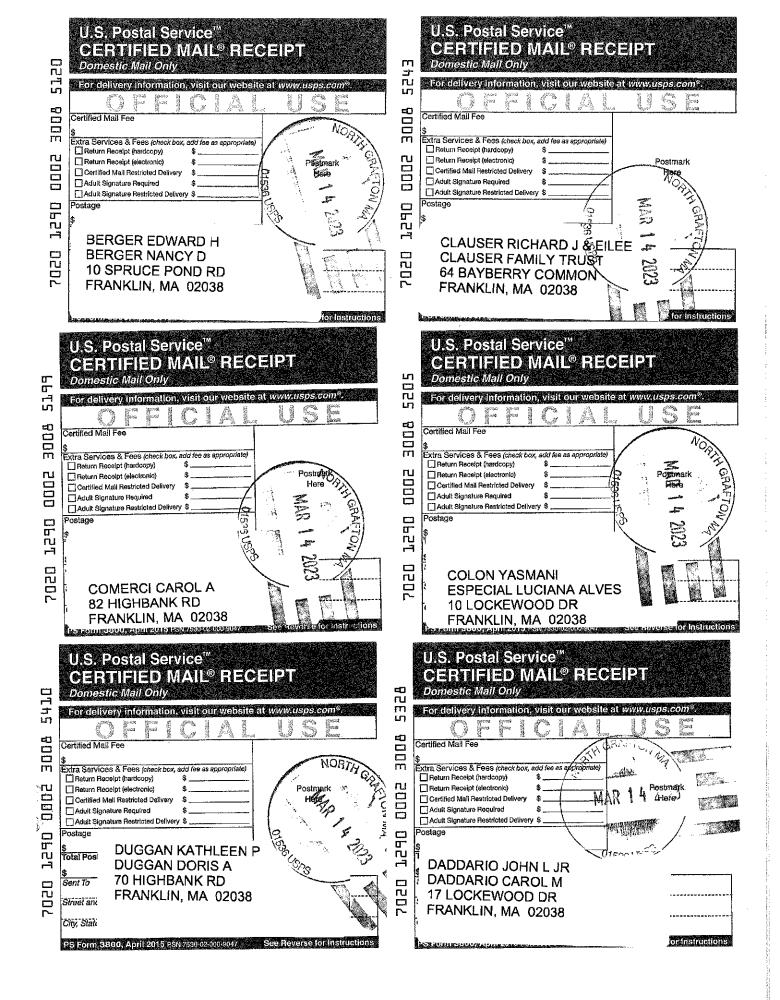


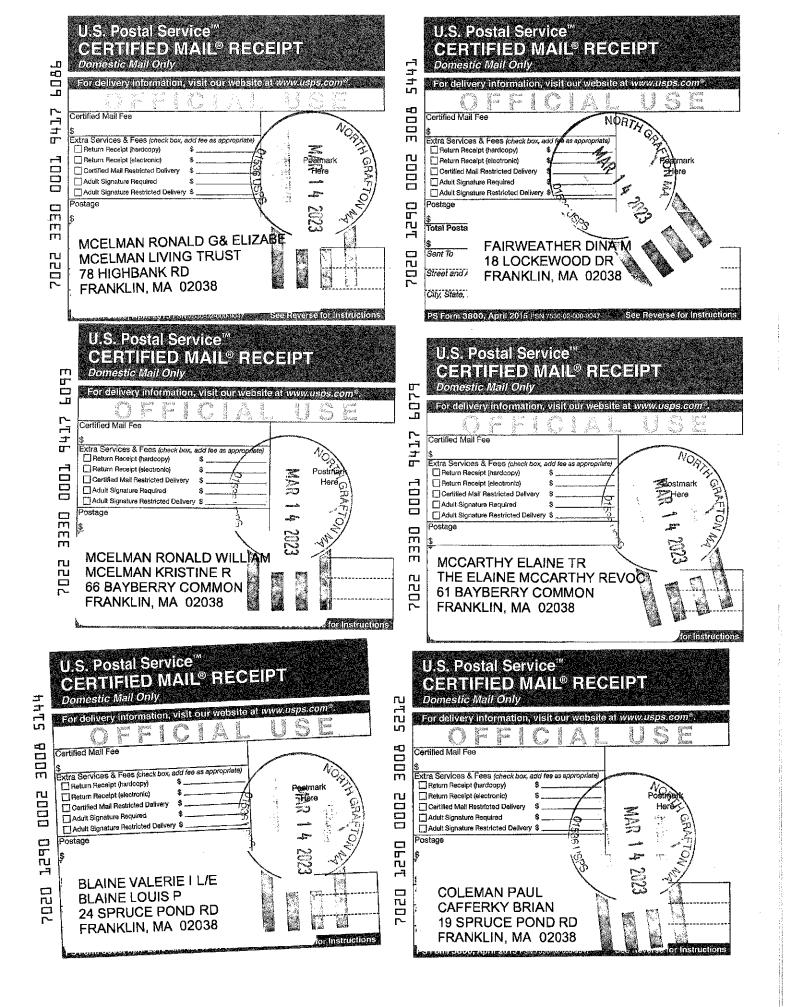


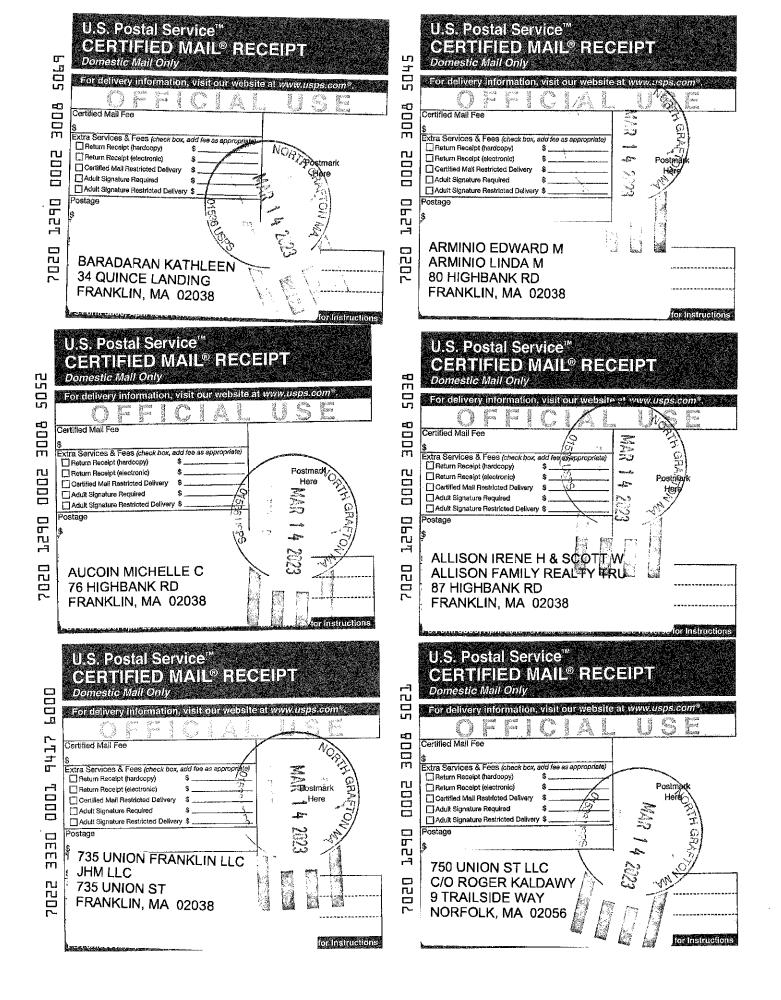


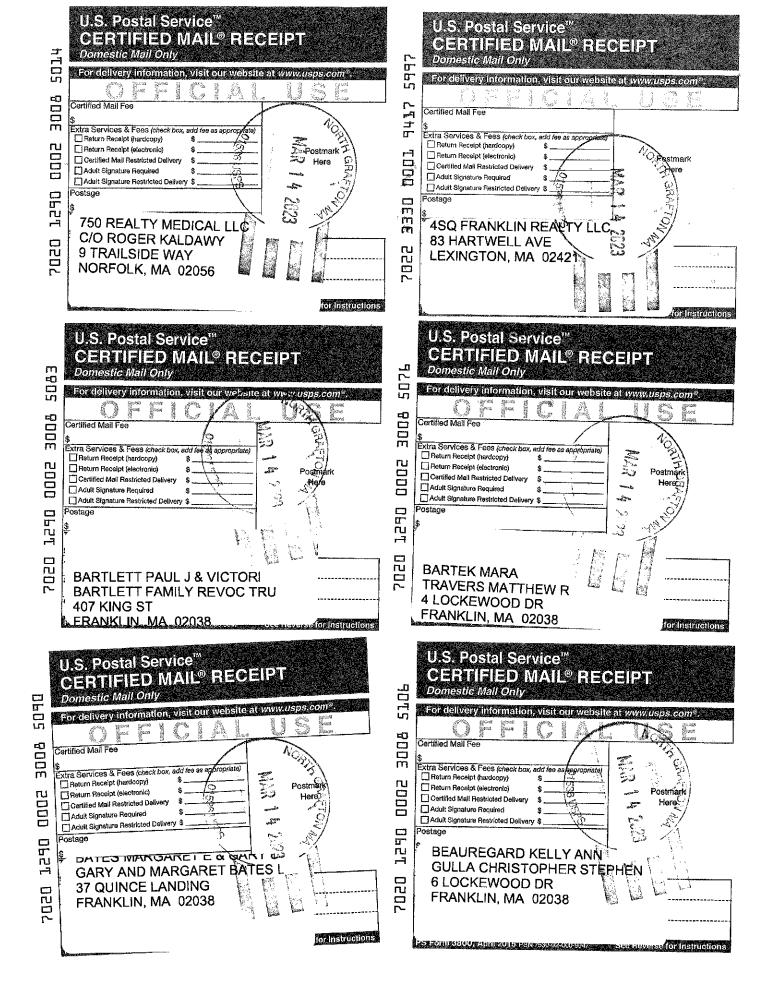


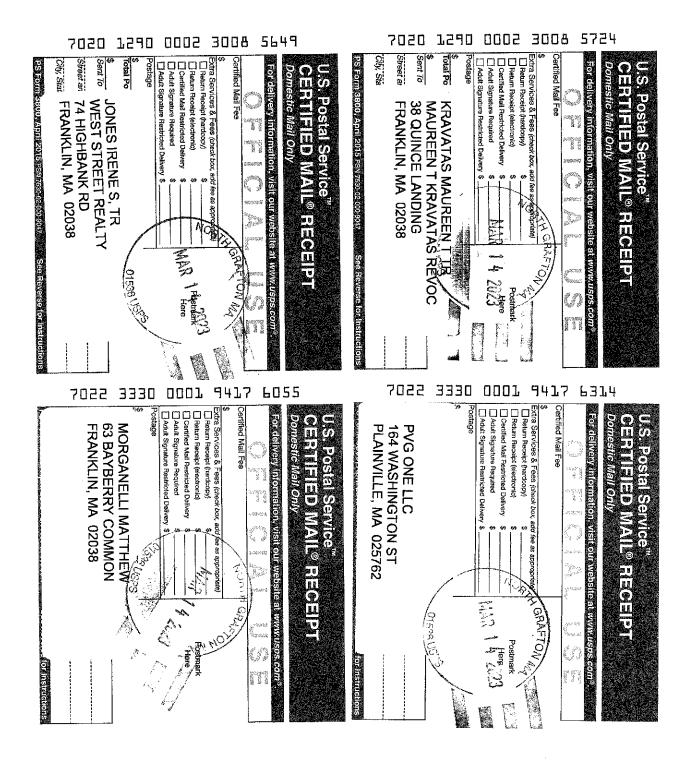










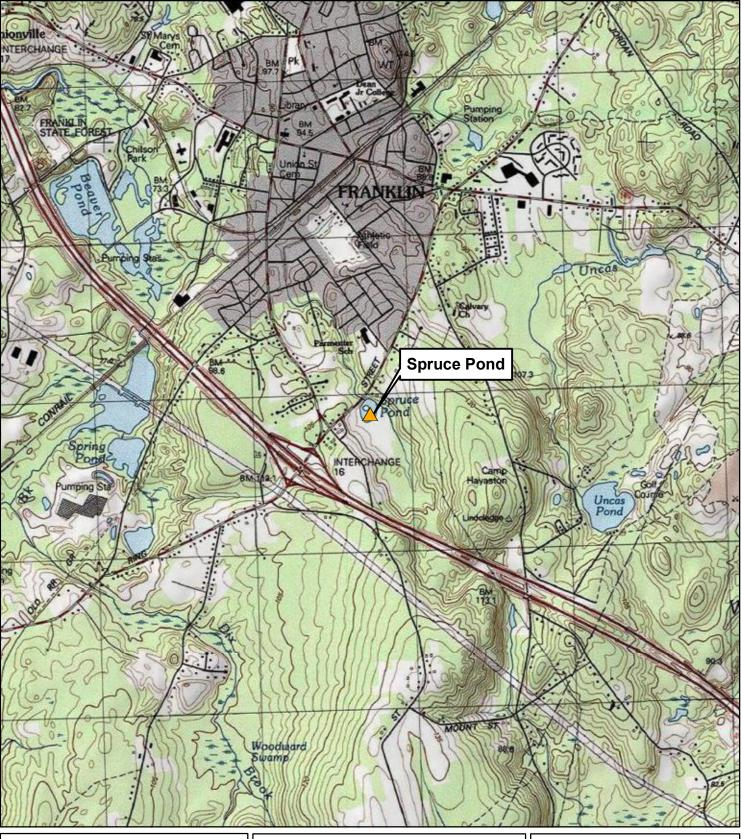


t/2

ATTACHMENT D

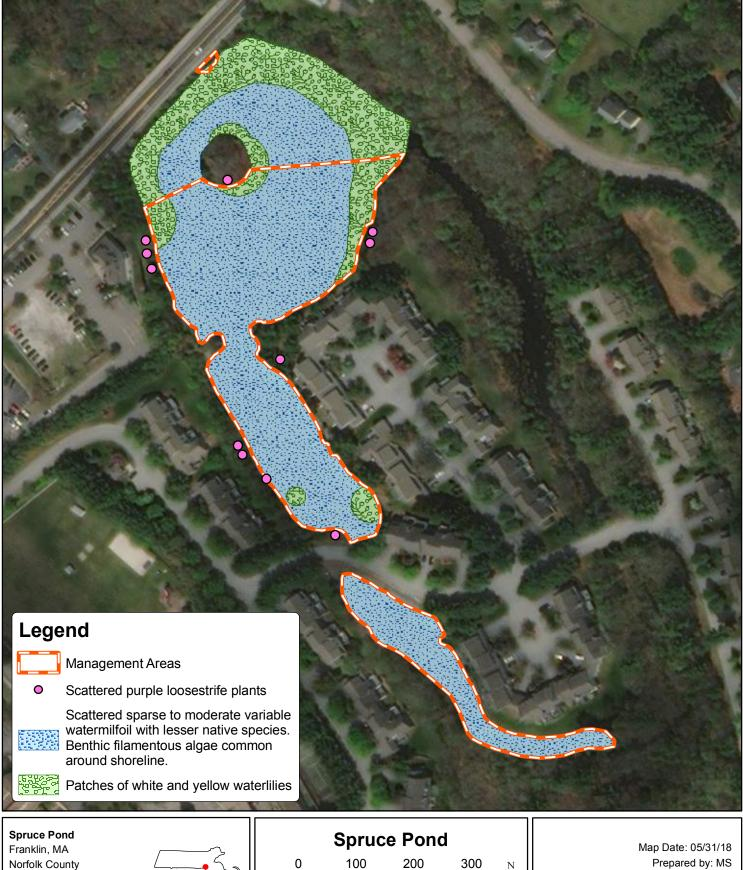
FIGURE 1: Site Locus





Spruce Pond Franklin, MA		Spruce Pond				Map Date: 05/31/18
Norfolk County	<u>o</u>	0	1,500	3,000	N	Prepared by: MS
42.06784°, -71.39565°	L'			Feet		Office: SHREWSBURY, MA
			1:24,000			





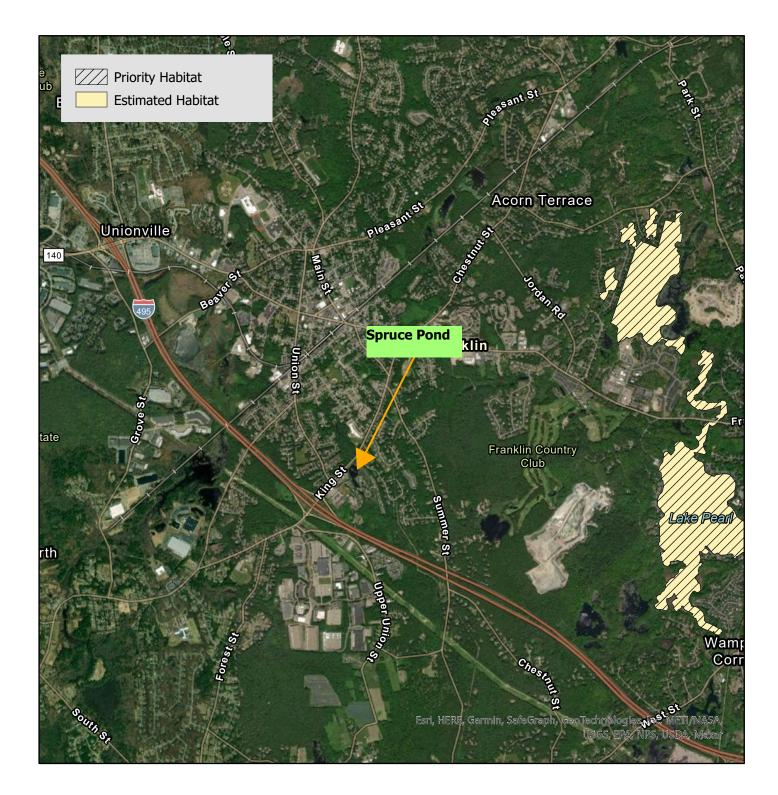
1:2,000

42.06784°, -71.39565°

Feet

Prepared by: MS Office: SHREWSBURY, MA





Spruce Pond Franklin, MA 42.06825/-71.395806

Spruce Pond



Map Date: 2/23/2023 Created By: MN Office: Shrewsbury, MA

0 0.25 0.5 1 Miles



Herbicide/Algaecide Information

Detailed information herbicides proposed in this NOI can be found at the **Massachusetts Department of Conservation and Recreation, Lakes and Ponds Program website**. There are links under the Publications tab to the "Generic Environmental Impact Report for Eutrophication and Lake Management in Massachusetts" and the "Practical Guide to Lake Management in Massachusetts."

<http://www.mass.gov/eea/agencies/dcr/water-res-protection/lakes-and-ponds/>

Additional information on these herbicides can be found at the **Massachusetts Department of Agricultural Resources website**

http://www.mass.gov/eea/agencies/agr/pesticides/aquatic-vegetation-management.html