Notice of Intent Application Spruce Pond Aquatic Management Program

Franklin, MA

March 2023

Prepared for:
Spruce Pond Village Association
% Paul Langley
101 Highbank Road
Franklin, MA 02038

Prepared by:

SŌLitude Lake Management 590 Lake Street Shrewsbury, MA 01545



TABLE OF CONTENTS

*	 NOI Application Form Wetlands Protection Act Form 3 Appendix A: Ecological Restoration Limited Project Checklists 	
•	NOI Wetland Fee Transmittal Form	
•	ATTACHMENT A -Franklin Conservation Commission Forms	
*	ATTACHMENT B — Environmental Monitor Affidavit of Service Abutters Notice Abutters Lists Proof of Mailings - Certified Receipts	
•	5.0 Compliance6.0 Impacts of the Proposed Management Plan Specific to the Wetlands	1 2-6 6-7 7 8 7-8
•	ATTACHMENT D — Figures Figure 1: Site Locus Figure 2: Vegetation Assemblage Figure 3: NHESP Map	

♦ ATTACHMENT E – Herbicide/Algaecide Information



Bureau of Resource Protection - Wetlands

WPA Form 3 - Notice of Intent

Massachusetts Wetlands Protection Act M.G.L. c. 131, §40

Provided by MassDEP:

MassDEP File Number

Document Transaction Number

__Franklin City/Town

Important: When filling out forms on the computer, use only the tab key to move your cursor - do not



use the return



Note: Before completing this form consult your local Conservation Commission regarding any municipal bylaw or ordinance.

A. General Information

Spruce Pond		Franklin	02038
a. Street Address		b. City/Town	c. Zip Code
Latitude and Long	iitudo:	42.06784	71.39565
Latitude and Long	illude.	d. Latitude	e. Longitude
f. Assessors Map/Plat	Number	g. Parcel /Lot Number	
Applicant:			
Paul		Langley	
a. First Name		b. Last Name	
Spruce Pond Villag c. Organization	ge Association		
101 Highbank Roa	nd		
d. Street Address			
Franklin		MA	02038
e. City/Town		f. State	g. Zip Code
508-528-5324		pglcov@comcast.net	
	i. Fax Number	j. Email Address	
	equired if different from a		ore than one owner
Property owner (real a. First Name	equired if different from a	applicant): Check if m	ore than one owner
Property owner (re	equired if different from a		ore than one owner
Property owner (real a. First Name	equired if different from a		ore than one owner
a. First Name c. Organization	equired if different from a		g. Zip Code
a. First Name c. Organization d. Street Address	equired if different from a	b. Last Name	
a. First Name c. Organization d. Street Address e. City/Town	i. Fax Number	b. Last Name	
a. First Name c. Organization d. Street Address e. City/Town h. Phone Number	i. Fax Number	b. Last Name	
a. First Name c. Organization d. Street Address e. City/Town h. Phone Number Representative (if	i. Fax Number	b. Last Name f. State j. Email address	
a. First Name c. Organization d. Street Address e. City/Town h. Phone Number Representative (if	i. Fax Number any):	b. Last Name f. State j. Email address McCarthy	
a. First Name c. Organization d. Street Address e. City/Town h. Phone Number Representative (if Shawn a. First Name SOLitude Lake Mar	i. Fax Number any):	b. Last Name f. State j. Email address McCarthy	
a. First Name c. Organization d. Street Address e. City/Town h. Phone Number Representative (if Shawn a. First Name SOLitude Lake Marc. Company	i. Fax Number any):	b. Last Name f. State j. Email address McCarthy	
a. First Name c. Organization d. Street Address e. City/Town h. Phone Number Representative (if Shawn a. First Name SOLitude Lake Mar c. Company 590 Lake Street	i. Fax Number any):	b. Last Name f. State j. Email address McCarthy	
a. First Name c. Organization d. Street Address e. City/Town h. Phone Number Representative (if Shawn a. First Name SOLitude Lake Mar c. Company 590 Lake Street d. Street Address Shrewsbury	i. Fax Number any):	b. Last Name f. State j. Email address McCarthy b. Last Name	g. Zip Code g. Zip Code

b. State Fee Paid

a. Total Fee Paid

c. City/Town Fee Paid



WPA Form 3 - Notice of Intent

Massachusetts Wetlands Protection Act M.G.L. c. 131, §40

MassDE	P File Number
Docume	nt Transaction Number
Franlin	
City/Tov	vn

A. General Information (continued)

6.	General	Pro	iect D	escri.	otion:
٠.	-		0000	00011	P O

The Applicant is seeking an Order of Conditions for an Aquatic Management Program at Spruce Pond to control invasive/nuisance plant and algae growth. Utilizing regular monitoring and treatment with USEPA/MA State registered aquatic herbicides, algaecides, and other BMPs. (See Project Description)

	3. Commercial/Industrial	4 Dock/Pier
	5. <u>Utilities</u>	6. — Coastal engineering Structure
	7 Agriculture (e.g., cranberries, forestry)	8 Transportation
	9. X Other	
7b. 3.	1 Yes No 10.24 and 10.53 for a com	0.24 (coastal) or 310 CMR 10.53 (inland)? red project applies to this project. (See 310 CMR replete list and description of limited project types) red Area through the removal of aquatic invasive/nuisance vegeation ion. In Ecological Restoration Limited Project (310
٠.	Norfolk	145414
	a. County	b. Certificate # (if registered land)

- Buffer Zone Only Check if the project is located only in the Buffer Zone of a Bordering Vegetated Wetland, Inland Bank, or Coastal Resource Area.
- ∠ Inland Resource Areas (see 310 CMR 10.54-10.58; if not applicable, go to Section B.3, Coastal Resource Areas).

Check all that apply below. Attach narrative and any supporting documentation describing how the project will meet all performance standards for each of the resource areas altered, including standards requiring consideration of alternative project design or location.



For all projects affecting other Resource Areas, please attach a narrative explaining how the resource area was delineated.

Massachusetts Department of Environmental Protection

Bureau of Resource Protection - Wetlands

WPA Form 3 – Notice of Intent

Massachusetts Wetlands Protection Act M.G.L. c. 131, §40

Provided by MassDEP:

MassDEP File Number

Document Transaction Number

__Eranklin City/Town

B. Buffer Zone & Resource Area Impacts (temporary & permanent) (cont'd)

Resource Area	Size of Proposed Alteration	Proposed Replacement (if any)		
a. 🕳 🛮 Bank	1. linear feet	2. linear feet		
b.	1. square feet	2. square feet		
c. X Land Under Waterbodies and	228690 1. square feet	2. square feet		
Waterways	3. cubic yards dredged	_		
Resource Area	Size of Proposed Alteration	Proposed Replacement (if any)		
d. Bordering Land Subject to Flooding	1. square feet	2. square feet		
	3. cubic feet of flood storage lost	4. cubic feet replaced		
e. <u> </u>	1. square feet	_		
	2. cubic feet of flood storage lost	3. cubic feet replaced		
f. Riverfront Area	1. Name of Waterway (if available) - s	pecify coastal or inland		
2. Width of Riverfront A	rea (check one):			
25 ft Designate	d Densely Developed Areas only			
100 ft New agr	icultural projects only			
= 200 ft All other	projects			
3. Total area of Riverfront	Area on the site of the proposed pro	ject: square feet		
4. Proposed alteration of	the Riverfront Area:			
a. total square feet	b. square feet within 100 ft.	c. square feet between 100 ft. and 200 ft.		
5. Has an alternatives and	alysis been done and is it attached to	this NOI? Yes No		
6. Was the lot where the a	activity is proposed created prior to A	ugust 1, 1996? Yes No		
3 Coastal Resource Areas:	Coastal Resource Areas: (See 310 CMR 10.25-10.35)			

Note: for coastal riverfront areas, please complete Section B.2.f. above.

wpaform3.doc • rev. 6/18/2020



Bureau of Resource Protection - Wetlands

WPA Form 3 - Notice of Intent

Massachusetts Wetlands Protection Act M.G.L. c. 131, §40

N	MassDEP File Number
_	Occument Transaction Number

City/Town

B. Buffer Zone & Resource Area Impacts (temporary & permanent) (cont'd)

Check all that apply below. Attach narrative and supporting documentation describing how the project will meet all performance standards for each of the resource areas altered, including standards requiring consideration of alternative project design or location.

Online Users: Include your document transaction number (provided on your receipt page) with all supplementary information you submit to the Department.

Resou	rce Area	Size of Proposed Alteration	Proposed Replacement (if any)
a. 🕳	Designated Port Areas	Indicate size under Land Und	ler the Ocean, below
b. 🕳	Land Under the Ocean	1. square feet	_
		2. cubic yards dredged	_
с. 🕳	Barrier Beach	Indicate size under Coastal Be	eaches and/or Coastal Dunes below
d. 🕳	Coastal Beaches	1. square feet	2. cubic yards beach nourishment
е. 🕳	Coastal Dunes	1. square feet	2. cubic yards dune nourishment
		Size of Proposed Alteration	Proposed Replacement (if any)
f	Coastal Banks	1. linear feet	_
g. —	Rocky Intertidal Shores	1. square feet	_
h	Salt Marshes	1. square feet	2. sq ft restoration, rehab., creation
İ	Land Under Salt Ponds	1. square feet	_
		2. cubic yards dredged	_
j. —	Land Containing Shellfish	1. square feet	_
k. <u> </u>	Fish Runs		inks, inland Bank, Land Under the der Waterbodies and Waterways,
		1. cubic yards dredged	_
l	Land Subject to		_
Ba	Coastal Storm Flowage	1. square feet	
Restoration/Enhancement If the project is for the purpose of restoring or enhancing a wetland resource area is square footage that has been entered in Section B.2.b or B.3.h above, please enter amount here.			d resource area in addition to the ove, please enter the additional
a. squar	re feet of BVW	b. square feet o	f Salt Marsh
Pr	oject Involves Stream Cros	ssings	
a. numb	er of new stream crossings	b. number of re	placement stream crossings

4.

5.



Bureau of Resource Protection - Wetlands

WPA Form 3 – Notice of Intent

Massachusetts Wetlands Protection Act M.G.L. c. 131, §40

Provided	і ру ма	ISSD	EP:	
Ma	ssDFP	File	Number	_

Document Transaction Number

Franklin City/Town

C. Other Applicable Standards and Requirements

This is a proposal for an Ecological Restoration Limited Project. Skip Section C and complete Appendix A: Ecological Restoration Limited Project Checklists – Required Actions (310 CMR 10.11).

Streamlined Massachusetts Endangered Species Act/Wetlands Protection Act Review

1.	Is any portion of the proposed project located in Estimated Habitat of Rare Wildlife as indicated on the most recent Estimated Habitat Map of State-Listed Rare Wetland Wildlife published by the Natural Heritage and Endangered Species Program (NHESP)? To view habitat maps, see the <i>Massachusetts Natural Heritage Atlas</i> or go to http://maps.massgis.state.ma.us/PRI_EST_HAB/viewer.htm .
	a Yes No If yes, include proof of mailing or hand delivery of NOI to:
	Natural Heritage and Endangered Species Program Division of Fisheries and Wildlife 1 Rabbit Hill Road b. Date of map Natural Heritage and Endangered Species Program Division of Fisheries and Wildlife 1 Rabbit Hill Road Westborough, MA 01581

If yes, the project is also subject to Massachusetts Endangered Species Act (MESA) review (321 CMR 10.18). To qualify for a streamlined, 30-day, MESA/Wetlands Protection Act review, please complete Section C.1.c, and include requested materials with this Notice of Intent (NOI); OR complete Section C.2.f, if applicable. If MESA supplemental information is not included with the NOI, by completing Section 1 of this form, the NHESP will require a separate MESA filing which may take up to 90 days to review (unless noted exceptions in Section 2 apply, see below).

c. Submit Supplemental Information for Endangered Species Review*

Percentage/acreage of property to be altered:

- (a) within wetland Resource Area percentage/acreage

 (b) outside Resource Area percentage/acreage
- 2. Assessor's Map or right-of-way plan of site
- Project plans for entire project site, including wetland resource areas and areas outside of wetlands jurisdiction, showing existing and proposed conditions, existing and proposed tree/vegetation clearing line, and clearly demarcated limits of work **
 - (a) Project description (including description of impacts outside of wetland resource area & buffer zone)
 - (b) Photographs representative of the site

^{*} Some projects **not** in Estimated Habitat may be located in Priority Habitat, and require NHESP review (see https://www.mass.gov/maendangered-species-act-mesa-regulatory-review).

Priority Habitat includes habitat for state-listed plants and strictly upland species not protected by the Wetlands Protection Act.

^{**} MESA projects may not be segmented (321 CMR 10.16). The applicant must disclose full development plans even if such plans are not required as part of the Notice of Intent process.



WPA Form 3 – Notice of Intent

Massachusetts Wetlands Protection Act M.G.L. c. 131, §40

Provided	by	Mass	EP:

MassDEP File Number

Document Transaction Number

Franklin City/Town

C. Other Applicable Standards and Requirements (cont'd)

	Make o	MESA filing fee (fee information availab a-project-review). check payable to "Commonwealth of Mas address				
	Projects	s altering 10 or more acres of land, also subr	mit:			
	(d) <u> </u>	Vegetation cover type map of site				
	(e) Project plans showing Priority & Estimated Habitat boundaries					
	(f) OF	(f) OR Check One of the Following				
	1. 🕳	Project is exempt from MESA review. Attach applicant letter indicating which https://www.mass.gov/service-details/expriority-habitat; the NOI must still be see habitat pursuant to 310 CMR 10.37 and	xemptions-from-review-fo nt to NHESP if the projec	or-projectsactivities-in-		
	2. 🕳	Separate MESA review ongoing.	a. NHESP Tracking #	b. Date submitted to NHESP		
	3. 🕳	Separate MESA review completed. Include copy of NHESP "no Take" deter Permit with approved plan.	rmination or valid Conser	vation & Management		
3.	For coastal	projects only, is any portion of the propo fish run?	osed project located below	w the mean high water		
	a Not a	applicable – project is in inland resource a	area only bYes	_ No		
	If yes, inclu	ide proof of mailing, hand delivery, or ele	ctronic delivery of NOI to	either:		
	South Shore the Cape &	e - Cohasset to Rhode Island border, and Islands:	North Shore - Hull to New	Hampshire border:		
	Southeast M Attn: Environ 836 South R New Bedford	Marine Fisheries - Marine Fisheries Station Inmental Reviewer Rodney French Blvd. d, MA 02744 .envreview-south@mass.gov	Division of Marine Fisheric North Shore Office Attn: Environmental Revie 30 Emerson Avenue Gloucester, MA 01930 Email: dmf.envreview-I	ewer		
	please con	the project may require a Chapter 91 lice tact MassDEP's Boston Office. For coast s Southeast Regional Office.				
	c Is t	this an aquaculture project?	d Yes No	•		
	If yes, inclu	ide a copy of the Division of Marine Fishe	eries Certification Letter (M.G.L. c. 130, § 57).		



Bureau of Resource Protection - Wetlands

WPA Form 3 – Notice of Intent

Massachusetts Wetlands Protection Act M.G.L. c. 131, §40

Provided	by	MassDEP
----------	----	---------

MassDEP File Number

Document Transaction Number

Franklin City/Town

C. Other Applicable Standards and Requirements (cont'd)

4. Is any portion of the proposed project within an Area of Critical Environmental Concern (ACEC)?

Online Users:
Include your
document
transaction
number
(provided on your
receipt page)
with all
supplementary
information you
submit to the
Department.

a. <u> </u>	If yes, provide name of ACEC (see instructions to WPA Form 3 or MassDEF Website for ACEC locations). Note : electronic filers click on Website.
-------------	--

b. ACEC

- 5. Is any portion of the proposed project within an area designated as an Outstanding Resource Water (ORW) as designated in the Massachusetts Surface Water Quality Standards, 314 CMR 4.00?
 - a. _ Yes _ No
- 6. Is any portion of the site subject to a Wetlands Restriction Order under the Inland Wetlands Restriction Act (M.G.L. c. 131, § 40A) or the Coastal Wetlands Restriction Act (M.G.L. c. 130, § 105)?
 - a. _ Yes _ No
- 7. Is this project subject to provisions of the MassDEP Stormwater Management Standards?
 - a. _ Yes. Attach a copy of the Stormwater Report as required by the Stormwater Management Standards per 310 CMR 10.05(6)(k)-(q) and check if:
 - 1. Applying for Low Impact Development (LID) site design credits (as described in Stormwater Management Handbook Vol. 2, Chapter 3)
 - 2. A portion of the site constitutes redevelopment
 - 3. Proprietary BMPs are included in the Stormwater Management System.
 - b. No. Check why the project is exempt:
 - 1. _ Single-family house
 - 2. _ Emergency road repair
 - 3. Small Residential Subdivision (less than or equal to 4 single-family houses or less than or equal to 4 units in multi-family housing project) with no discharge to Critical Areas.

D. Additional Information

This is a proposal for an Ecological Restoration Limited Project. Skip Section D and complete Appendix A: Ecological Restoration Notice of Intent – Minimum Required Documents (310 CMR 10.12).

Applicants must include the following with this Notice of Intent (NOI). See instructions for details.

Online Users: Attach the document transaction number (provided on your receipt page) for any of the following information you submit to the Department.

- 1. __ USGS or other map of the area (along with a narrative description, if necessary) containing sufficient information for the Conservation Commission and the Department to locate the site. (Electronic filers may omit this item.)
- 2. Plans identifying the location of proposed activities (including activities proposed to serve as a Bordering Vegetated Wetland [BVW] replication area or other mitigating measure) relative to the boundaries of each affected resource area.



WPA Form 3 – Notice of Intent
Massachusetts Wetlands Protection Act M.G.L. c. 131, §40

OV	ded by MassDEP.
-	MassDEP File Number
	Document Transaction Number
	Franklin
	City/Town

D. Additional Information (cont'd)

			,			
	3	Field Data Form(s), Determ	W and other resource area boundary nination of Applicability, Order of Resolon of the methodology.			
	4	List the titles and dates for	all plans and other materials submitte	ed with this NOI.		
	a. F	Plan Title				
	b. F	Prepared By	c. Signed and Stamped	by		
	d. F	Final Revision Date	e. Scale			
	f. A	dditional Plan or Document Title		g. Date		
	5. 🕳	If there is more than one pr listed on this form.	roperty owner, please attach a list of t	these property owners not		
	6. 🕳	Attach proof of mailing for I	Natural Heritage and Endangered Sp	ecies Program, if needed.		
	7	Attach proof of mailing for Massachusetts Division of Marine Fisheries, if needed. Attach NOI Wetland Fee Transmittal Form				
	8. <u>X</u>					
	9. 🕳	Attach Stormwater Report,	if needed.			
<u> </u>	Fees			- Verteximor acceptance		
_						
	1	of the Commonwealth, fede	shall be assessed for projects of any operally recognized Indian tribe housing setts Bay Transportation Authority.			
		ants must submit the followin ansmittal Form) to confirm fe	g information (in addition to pages 1 ee payment:	and 2 of the NOI Wetland		
	2. Munic	ipal Check Number	3. Check date	1.00		
		by credit card	E Observation of			
		Check Number	5. Check date			
		tude Lake Management name on check: First Name	7. Payor name on o	check: Last Name		



Bureau of Resource Protection - Wetlands

WPA Form 3 – Notice of Intent

Massachusetts Wetlands Protection Act M.G.L. c. 131, §40

-101	nued by MassDEF.
	MassDEP File Number
	Document Transaction Number
	Franklin
	City/Town

Dravided by MassDED

F. Signatures and Submittal Requirements

I hereby certify under the penalties of perjury that the foregoing Notice of Intent and accompanying plans, documents, and supporting data are true and complete to the best of my knowledge. I understand that the Conservation Commission will place notification of this Notice in a local newspaper at the expense of the applicant in accordance with the wetlands regulations, 310 CMR 10.05(5)(a).

I further certify under penalties of perjury that all abutters were notified of this application, pursuant to the requirements of M.G.L. c. 131, § 40. Notice must be made by Certificate of Mailing or in writing by hand delivery or certified mail (return receipt requested) to all abutters within 100 feet of the property line of the project location.

Paul Langley Paul Langley (Mar 1, 2023 11:46 EST)	03/01/23
1. Signature of Applicant	2. Date
3. Signature of Property Owner (if different)	4. Date
Signature of Representative (if any)	6. Date

For Conservation Commission:

Two copies of the completed Notice of Intent (Form 3), including supporting plans and documents, two copies of the NOI Wetland Fee Transmittal Form, and the city/town fee payment, to the Conservation Commission by certified mail or hand delivery.

For MassDEP:

One copy of the completed Notice of Intent (Form 3), including supporting plans and documents, one copy of the NOI Wetland Fee Transmittal Form, and a **copy** of the state fee payment to the MassDEP Regional Office (see Instructions) by certified mail or hand delivery.

Other

If the applicant has checked the "yes" box in any part of Section C, Item 3, above, refer to that section and the Instructions for additional submittal requirements.

The original and copies must be sent simultaneously. Failure by the applicant to send copies in a timely manner may result in dismissal of the Notice of Intent.



WPA Form 3 - Notice of Intent

Appendix A: Ecological Restoration Limited Project Checklists

Massachusetts Wetlands Protection Act M.G.L. c. 131, §40

Provided by MassDEP:

MassDEP File Number

Document Transaction Number

Franklin City/Town

Eligibility Checklist

This Ecological Restoration Limited Project Eligibility Checklist guides the applicant in determining if their project is eligible to file as an Inland or Coastal Ecological Restoration Limited Project (310 CMR 10.53(4) or 310 CMR 10.24(8) respectively). These criteria must be met when submitting the Ecological Restoration Limited Project Notice of Intent to ensure that the restoration and improvement of the natural capacity of a Resource Area(s) to protect and sustain the interests identified in the WPA is **necessary** to achieve the project's ecological restoration goals.

When filling out forms on the

Important:

computer, use only the tab key to move your cursor - do not use the return key.





Note: Before completing this form consult your local Conservation Commission regarding any municipal bylaw or ordinance.

Regulatory Features of All Coastal and Inland Ecological Restoration Limited Projects

- (a) May result in the temporary or permanent loss of/or conversion of Resource Area: An Ecological Restoration Limited Project that meets the requirements of 310 CMR 10.24(8) may result in the temporary or permanent loss of Resource Areas and/or the conversion of one Resource Area to another when such loss is necessary to the achievement of the project's ecological restoration goals.
- (b) Exemption from wildlife habitat evaluation: A NOI for an Ecological Restoration Limited Project that meets the minimum requirements for Ecological Restoration Projects and for a MassDEP Combined Application outlined in 310 CMR 10.12(1) and (2) is exempt from providing a wildlife habitat evaluation (310 CMR 10.60).
- (c) The following are considerations for applicants filing an Ecological Restoration Limited Project NOI and for the issuing authority approving a project as an Ecological Restoration Limited Project:
 - The condition of existing and historic Resource Areas proposed for restoration.
 - Evidence of the extent and severity of the impairment(s) that reduce the capacity of the Resource X Areas to protect and sustain the interests identified in M.G.L. c. 131, § 40.
 - The magnitude and significance of the benefits of the Ecological Restoration Project in improving the capacity of the affected Resource Areas to protect and sustain the other interests identified in M.G.L. c. 131, § 40.
 - The magnitude and significance of the impacts of the Ecological Restoration Project on existing Resource Areas that may be modified, converted and/or lost and the interests for which said Resource Areas are presumed significant in 310 CMR 10.00, and the extent to which the project
 - avoid adverse impacts to Resource Areas and the interests identified in M.G.L. c. 131, § 40, that can be avoided without impeding the achievement of the project's ecological restoration goals.
 - minimize adverse impacts to Resource Areas and the interests identified in M.G.L. c. 131, § 40, that are necessary to the achievement of the project's ecological restoration goals.
 - utilize best management practices such as erosion and siltation controls and proper construction sequencing to avoid and minimize adverse construction impacts to resource areas and the interests identified in M.G.L. c. 131, § 40.



Bureau of Resource Protection - Wetlands

WPA Form 3 - Notice of Intent **Appendix A: Ecological Restoration Limited Project Checklists**

Massachusetts Wetlands Protection Act M.G.L. c. 131, §40

rovided by MassDEP:		
Ñ	lassDEP File Number	
Ē	Occument Transaction Number	
- -	Franklin City/Town	

Eligibility Criteria - Coastal Ecological Restoration Limited Projects (310 CMR 10.24(8))

Complete this Eligibility Criteria Checklist before filling out a Notice of Intent Application to determine if your project qualifies as a Coastal Ecological Restoration Limited Project. (310 CMR 10.24(8)) Sign the Eligibility Certification at the end of Appendix A, and attach the checklist with supporting documentation and the Eligibility Certification to your Notice of Intent Application.

General Eligibility Criteria for All Coastal Ecological Restoration Limited Projects

Notwithstanding the requirements of 310 CMR 10.25 through 10.35, 310 CMR 10.54 through 10.58, and the Wildlife Habitat evaluations in 310 CMR 10.60, the Issuing Authority may issue an Order of Conditions permitting an Ecological Restoration Project listed in 310 CMR 10.24(8)(e) as an Ecological Restoration Limited Project and impose such conditions as will contribute to the interests identified in the WPA M.G.L. provided that the project meets all the requirements in 310 CMR 10.24

(8).		the WY / W. O.E. provided that the project thesis as the requirement			
	Tidal R	estoration.			
	Shellfis	h Habitat Restoration.			
	Other E	cological Restoration Limited Project Type.			
	The project will further at least one of the WPA (M.G.L. c. 131, § 40) interests identified below.				
		Protection of public or private water supply.			
		Protection of ground water supply.			
		Flood control.			
		Storm damage prevention.			
		Prevention of pollution.			
		Protection of land containing shellfish.			
		Protection of fisheries.			
		Protection of wildlife habitat.			
	If the project will impact an area located within estimated habitat which is indicated on the most recent Estimated Habitat Map of State-Listed Rare Wetlands, a NHESP preliminary written				

determination is attached to the NOI submittal that the project will not have any adverse long-term and short-term effects on specified habitat sites of Rare Species or the project will be carried out

in accordance with an approved NHESP habitat management plan.



Bureau of Resource Protection - Wetlands

WPA Form 3 - Notice of Intent **Appendix A: Ecological Restoration Limited Project Checklists**

Massachusetts Wetlands Protection Act M.G.L. c. 131, §40

Pi	ovided by MassDEP:
	MassDEP File Number
d	Document Transaction Number
u	Franklin

City/Town

Eligibility Criteria - Coastal Ecological Restoration Limited Projects (310 CMR 10.24(8)) (Cont.)

Ge	nera	XI = 1	gibility	Chieffa for All Coastal Ecological Restoration Limited Projects (cont.)	
	If the project is located in a Coastal Dune or Barrier Beach, the project avoids and minimizes armoring of the Coastal Dune or Barrier Beach to the maximum extent practicable. The project complies with all applicable provisions of 310 CMR 10.24(1) through (6) and 310 CMR 10.24(9) and (10).				
Ad	ditic	onal	Eligibili	ty Criteria for Specific Coastal Ecological Restoration Limited Project Types	
tha	t the stain	res	toration	teria must be met to qualify as an Ecological Restoration Limited Project to ensure and improvement of the natural capacity of a Resource Area to protect and identified in the WPA is necessary to achieve the project's ecological restoration	
	This Ecological Restoration Limited Project application meets the eligibility criteria for Ecological Restoration Limited Project [310 CMR 10.24(8)(a) through (d) and as proposed, furthers at least one of the WPA interests is for the project type identified below.				
			Tidal R	estoration Projects	
			impacts	ct to restore tidal flow that will not significantly increase flooding or storm damage s to the built environment, including without limitation, buildings, wells, septic s, roads or other man-made structures or infrastructure.	
			Shellfis	sh Habitat Restoration Projects	
				oject has received a Special Projects Permit from the Division of Marine Fisheries municipality, has received a shellfish propagation permit.	
	The project is made of cultch (e.g., shellfish shells from oyster, surf or ocean clam) or is structure manufactured specifically for shellfish enhancement (e.g., reef blocks, reef ball racks, floats, rafts, suspended gear).				
	Other Ecological Restoration Projects that meet the criteria set forth in 310 CMR 10.24(8)(a) through (d).				
				Restoration, enhancement, or management of Rare Species habitat.	
				Restoration of hydrologic and habitat connectivity.	
				Removal of aquatic nuisance vegetation to impede eutrophication.	
				Thinning or planting of vegetation to improve habitat value.	
				Fill removal and re-grading.	
			П	Rinarian corridor re-naturalization.	



Bureau of Resource Protection - Wetlands

WPA Form 3 – Notice of Intent **Appendix A: Ecological Restoration Limited Project Checklists**

MassDEP	File Nu	imber	
Document	Transa	action Numb	er
Frankl			

Provided by MassDEP:

City/Town

Massachusetts Wetlands Protection Act M.G.L. c. 131, §40

River floodplain re-connection.

Eligibility Criteria - Coastal Ecological Restoration Limited Projects (310 CMR 10.24(8)) (Cont.)

Additional Eligibility Criteria for Specific Coastal Ecological Restoration Limited Project Types

			•	
				In-stream habitat enhancement.
				Remediation of historic tidal wetland ditching.
				Eelgrass restoration.
				Invasive species management.
				Installation of fish passage structures.
De	scrik	ne:		Other.
i	Thi	This project invinfrastructure (3 ☐ The NOI at infrastructu		olves the construction, repair, replacement or expansion of public or private 310 CMR 10.24(9). tachment labeled is an operation and maintenance plan to ensure that the re will continue to function as designed. ion and maintenance plan will be implemented as a continuing condition in the Ordens and the Certificate of Compliance.
		cro	ssing co	t proposes to replace an existing stream crossing (310 CMR 10.24(10). The amplies with the Massachusetts Stream Crossing Standards to the maximum extent with details provided in the NOI. The crossing type:
		pra und	Run (3: Replac elimina a minimu acticable desirable	es an existing non-tidal crossing that is part of an Anadromous/Catadromous Fish 10 CMR 10.35) es an existing tidal crossing that restricts tidal flow. The tidal restriction will be ted to the maximum extent practicable. um, in evaluating the potential to comply with the standards to the maximum extent the following criteria have been consider site constraints in meeting the standard, a effects or risk in meeting the standard, and the environmental benefit of meeting to compared to the cost, by evaluating the following:
				The potential for downstream flooding;
				Upstream and downstream habitat (in-stream habitat, wetlands);
				Potential for erosion and head-cutting;
				Stream stability;
				Habitat fragmentation caused by the crossing;
				The amount of stream mileage made accessible by the improvements;



Bureau of Resource Protection - Wetlands

CMR 10.53(4))

WPA Form 3 – Notice of Intent Appendix A: Ecological Restoration Limited Project Checklists

Provided by MassDEP:
MassDEP File Number
Document Transaction Number
Franklin

Citv/Town

Massachusetts Wetlands Protection Act M.G.L. c. 131, §40

Eligibility Criteria - Coastal Ecological Restoration Limited Projects (310 CMR 10.24(8)) (Cont.)

•		
	Additional Eligibil	lity Criteria for Specific Coastal Ecological Restoration Limited Project Types
		Engineering design constraints specific to the crossing;
		Hydrologic constraints specific to the crossing;
		Impacts to wetlands that would occur by improving the crossing;
		Potential to affect property and infrastructure; and
		Cost of replacement.
EI	gibility Criter	ria - Inland Ecological Restoration Limited Project (310

Complete this Eligibility Criteria Checklist *before* filling out a Notice of Intent Application to determine if your project qualifies as an Inland Ecological Restoration Limited Project. (310 CMR 10.53(4)) Sign the Eligibility Certification at the end of Appendix A, and attach the checklist with supporting documentation and the Eligibility Certification to your Notice of Intent Application.

General Eligibility Criteria for All Inland Ecological Restoration Limited Projects

Notwithstanding the requirements of any other provision of 310 CMR 10.25 through 10.35, 310 CMR 10.54 through 10.58, and 310 CMR 10.60, the Issuing Authority may issue an Order of Conditions permitting an Ecological Restoration Project listed in 310 CMR 10.53(4)(e) as an Ecological Restoration Limited Project and impose such conditions as will contribute to the interests identified in M.G.L. c. 131, § 40, provided that:

X	The project is an Ecological Restoration Project as defined in 310 CMR 10.04 and is a project type listed below [310 CMR 10.53(4)(e)].							
	☐ Dam Removal							
☐ Freshwater Stream Crossing Repair and Replacement								
		Stream Daylighting						
		Tidal Restoration						
		Rare Species Habitat Restoration						
		Restoring Fish Passageways						
typ	k) e):	Other (describe project Aquatic Vegetation Management						



WPA Form 3 - Notice of Intent **Appendix A: Ecological Restoration Limited Project Checklists**

Massachusetts Wetlands Protection Act M.G.L. c. 131, §40

rovi	ded by MassDEP:
	MassDEP File Number
	Document Transaction Number
	Franklin City/Town

Eligibility Criteria - Inland Ecological Restoration Limited Project (310 CMR 10.53(4)) (cont.)

General Eligibility	Criteria for	All Inland	Ecological	Restoration	Limited Project	ts

X	The project will further at least one of the WPA (M.G.L. c. 131, § 40) interests identified below.					
		Protection of public or private water supply				
		Protection of ground water supply				
		Flood control				
		Storm damage prevention				
		Prevention of pollution				
		Protection of land containing shellfish				
	X	Protection of fisheries				
	X	Protection of wildlife habitat				
	recent E determi short-te	oject will impact an area located within estimated habitat which is indicated on the most Estimated Habitat Map of State-Listed Rare Wetlands, a NHESP preliminary written nation is attached to the NOI submittal that the project will have no adverse long-term and rm effects on specified habitat sites of Rare Species or the project will be carried out in ance with an approved NHESP habitat management plan.				
	The project will be carried out in accordance with any time of year restrictions or other conditions recommended by the Division of Marine Fisheries for coastal waters and the Division of Fisheries and Wildlife in accordance with 310 CMR 10.11(3).					
		oject involves the dredging of 100 cubic yards of sediment or more or dredging of any in an Outstanding Resource Water, a Water Quality Certification has been applied for or d.				
X	The pro	ject complies with all applicable provisions of 310 CMR 10.53(1), (2), (7), and (8).				



Bureau of Resource Protection - Wetlands

WPA Form 3 – Notice of Intent Appendix A: Ecological Restoration Limited Project Checklists

Massachusetts Wetlands Protection Act M.G.L. c. 131, §40

Provided	by	MassDEP:

MassDEP File Number

Document Transaction Number

Franklin

City/Town

Eligibility Criteria - Inland Ecological Restoration Limited Project (310 CMR 10.53(4)) (cont.)

Additional Eligibility Criteria for Specific Inland Ecological Restoration Limited Project Types

These additional criteria must be met to qualify as an Ecological Restoration Limited Project to ensure that the restoration and improvement of the natural capacity of a Resource Area to protect and sustain the interests identified in the WPA is **necessary** to achieve the project's ecological restoration goals.

goa	als.			
X	acc	corda	ance witl	plication meets the eligibility criteria for Ecological Restoration Limited Project in h [310 CMR 10.53(4)(a) through (d) and as proposed, furthers at least one of the s for the project type identified below:
			Dam R	emoval
				Project is consistent with MassDEP's 2007 Dam Removal Guidance.
		Fre NO	shwate I descrit	r Stream Crossing Repair and Replacement. The project as proposed and the pes how:
			instabil	g the eligibility criteria set forth in 310 CMR 10.13 would result in significant strean ity or flooding hazard that cannot otherwise be mitigated, and site constraints impossible to meet said criteria.
				The project design ensures that the stability of the bank is NOT impaired.
			upstrea	maximum extent practicable, the project provides for the restoration of the stream and downstream of the structure as needed to restore stream continuity and te barriers to aquatic organism movement.
				The project complies with the requirements of 310 CMR 10.53(7) and (8).
			Stream	n Daylighting Projects
			CMR 1 project restora	oject meets the eligibility criteria for Ecological Restoration Limited Project [310 0.53(4)(a) through (d)] and as proposed the NOI describes how the proposed meets to the maximum extent practicable, consistent with the project's ecological tion goals, all the performance standards for Bank and Land Under Water Bodies aterways.
				oject meets the requirements of 310 CMR 10.12(1) and (2) and a wildlife habitat tion is not included in the NOI.
			Tidal R	testoration Project
				Restores tidal flow.



WPA Form 3 - Notice of Intent **Appendix A: Ecological Restoration Limited Project Checklists**

Massachusetts Wetlands Protection Act M.G.L. c. 131, §40

City/Town

MassDEP	File Nu	mber
Document	Transa	ction Numbe
Frank	lin	

								•. •	D ' 4	1040
buildings,	wells, sep	otic syst	ems, ro	ads or	other	man-ma	de stru	ctures o	or infrastruc	ture.
increase f										

☑ Other Ecological Restoration Projects that meet the criteria set forth in 310 CMR 10.53 (4)

☐ the project, including any proposed flood mitigation measures, will not significantly

Eligibility Criteria - Inland Ecolo	gical Restoration	Limited Project	(310
CMR 10.53(4)) (cont.)			

(a)	through	(d).								
		Restoration, enhancement, or management of Rare Species habitat.								
		Restoration of hydrologic and habitat connectivity.								
	X	Removal of aquatic nuisance vegetation to impede eutrophication.								
	X	Thinning or planting of vegetation to improve habitat value.								
		Riparian corridor re-naturalization.								
		River floodplain re-connection.								
		In-stream habitat enhancement.								
		Fill removal and re-grading.								
		Flow restoration.								
		Installation of fish passage structures.								
	\mathbf{x}	Invasive species management.								
		Other.								
 scribe:										
		olves the construction, repair, replacement or expansion of public or private 310 CMR 10.53(7))								
□ Th	e NOI at	tachment labeled is an operation and maintenance plan to ensure that the								
		re will continue to function as designed.								
	The operation and maintenance plan will be implemented as a continuing condition in the Or of Conditions and the Certificate of Compliance.									
This pr	oject rep	laces an existing stream crossing (310 CMR 10.53(8)). The crossing type:								
		n existing non-tidal crossing designed to comply with the Massachusetts Stream tandards to the maximum extent practicable with details provided in the NOI.								
□ Re	places a	n existing tidal crossing that restricts tidal flow. The tidal restriction will be to the maximum extent practicable.								
CIII	mateu	to the maximum extent practicable.								



WPA Form 3 – Notice of Intent **Appendix A: Ecological Restoration Limited Project Checklists**

Massachusetts Wetlands Protection Act M.G.L. c. 131, §40

Pro	vided by MassDEP:
	MassDEP File Number
	Document Transaction Number
	Franklin

City/Town

Eligibility	Criteria -	Inland	Ecological	Restoration	Limited	Project	(310
CMR 10.5	3(4)) (cont	.)					

j	practica undesi	able the following criteria have been consider site constraints in meeting the standard, rable effects or risk in meeting the standard, and the environmental benefit of meeting the rd compared to the cost, by evaluating the following:
		The potential for downstream flooding;
		Upstream and downstream habitat (in-stream habitat, wetlands);
		Potential for erosion and head-cutting;
		Stream stability;
		Habitat fragmentation caused by the crossing;
		The amount of stream mileage made accessible by the improvements;
		Storm flow conveyance;
		Engineering design constraints specific to the crossing;
		Hydrologic constraints specific to the crossing;
		Impacts to wetlands that would occur by improving the crossing;
		Potential to affect property and infrastructure; and
		Cost of replacement.



Bureau of Resource Protection - Wetlands

WPA Form 3 – Notice of Intent Appendix A: Ecological Restoration Limited Project Checklists

Massachusetts Wetlands Protection Act M.G.L. c. 131, §40

Pro	vided by MassDEP:
	MassDEP File Number
	Document Transaction Number
	Franklin

Required Actions (310 CMR 10.11)

area & buffer zone)

5.

Complete the Required Actions <u>before</u> submitting a Notice of Intent Application for an Ecological Restoration Project and submit a completed copy of this Checklist with the Notice of Intent.

Massachusetts Environmental Policy Act (MEPA) / Environmental Monitor https://www.mass.gov/service-details/the-environmental-monitor

For Ecological Restoration Limited Projects, there are no changes to MEPA requirements.

Submit written notification at least 14 days prior to the filing of a Notice of Intent (NOI) to the Environmental Monitor for publication. A copy of the written notification is attached and provides at minimum: A brief description of the proposed project. The anticipated NOI submission date to the conservation commission. The name and address of the conservation commission that will review the NOI. Specific details as to where copies of the NOI may be examined or acquired and where to obtain the date, time, and location of the public hearing. Massachusetts Endangered Species Act (MESA) /Wetlands Protection Act Review ☐ Preliminary Massachusetts Endangered Species Act Review from the Natural Heritage and Endangered Species Program (NHESP) has been met and the written determination is attached. Supplemental Information for Endangered Species Review has been submitted. ☐ Percentage/acreage of property to be altered: 1. Within Wetland Resource a. Percentage/acreage Area Outside Wetland Resource b. Percentage/acreage Area 2. Assessor's Map or right-of-way plan of site Project plans for entire project site, including wetland resource areas and areas outside of wetlands jurisdiction, showing existing and proposed conditions, existing and proposed tree/vegetation clearing line, and clearly demarcated limits of work. Project description (including description of impacts outside of wetland resource

Photographs representative of the site



Bureau of Resource Protection - Wetlands

WPA Form 3 - Notice of Intent **Appendix A: Ecological Restoration Limited Project Checklists**

ovi	ded by MassDEP:
i	MassDEP File Number
i	Document Transaction Number
	Franklin City/Town

Massachusetts Wetlands Protection Act M.G.L. c. 131, §40

MESA filing fee (fee information available at https://www.mass.gov/how-to/how-to-file-for-a-mesa-project-review)

Re

equired	Actio	ons (3	310 CN	MR 10.11) (cont.)									
NHESP:	Make	Make check payable to "Commonwealth of Massachusetts - NHESP" and mail to											
NRESP.	MA D 1 Rab	Natural Heritage & Endangered Species Program MA Division of Fisheries & Wildlife 1 Rabbit Hill Road Westborough, MA 01581											
	7.	Proje	cts alteri	ing 10 or more acres of land, also submit:									
		a.		Vegetation cover type map of site									
		b.		Project plans showing Priority & Estimated Habitat boundaries									
	OR C	heck O	ne of the	e Following:									
	1,		Proje	ect is exempt from MESA review.									
m	ust still	be sent	to NHES - see C4	rvice-details/ma-endangered-species-act-mesa-overview; the NOISP if the project is within estimated habitat pursuant to 310 CMR 4 below) arate MESA review ongoing.									
	a.	NHESP	Tracking #	b. Date submitted to NHESP									
3. de				SA review completed. Include copy of NHESP "no Take" nservation & Management Permit with approved plan.									
	Estin	nated H	abitat M	lap of State-Listed Rare Wetlands Wildlife									
on the Natura view h electro <u>https:/</u> □ A	e most real Herita habitat monically (/www.m prelimir IHESP)	ecent Es age and naps, se at: nass.gov nary writ must be ct will N	stimated Endange te the Mandele the Mandele the Mandele ten determine the obtaine of have	roject is located in Estimated Habitat of Rare Wildlife as indicated Habitat Map of State-Listed Rare Wetland Wildlife published by the ered Species Program (NHESP), complete the portion below. To assachusetts Natural Heritage Atlas or view the maps Imasswildlife-publications#-massachusetts-natural-heritage-atlas-rmination from Natural Heritage and Endangered Species Programed indicating that: Elong- or short-term adverse effect on the actual Resource Area									
				ted habitat indicated on the most recent Estimated Habitat Map of stlands Wildlife published by NHESP.									

☐ Project will have long- or short-term adverse effect on the actual Resource Area located within estimated habitat indicated on the most recent Estimated Habitat Map of



Bureau of Resource Protection - Wetlands

WPA Form 3 – Notice of Intent Appendix A: Ecological Restoration Limited Project Checklists

Provided	by	MassDEP
----------	----	---------

MassDEP File Number

Document Transaction Number

<u>Franklin</u>	
City/Town	

Massachusetts Wetlands Protection Act M.G.L. c. 131, §40

State-Listed Rare Wetlands Wildlife published by NHESP. A copy of NHESP's written preliminary determination in accordance with 310 CMR 10.11(2) is attached. This

			spe	cifies	:																	
				[Date		·														
	the r uire		∖ct	ion	s (31	.0 CI	ИR 1	0.11	L) (con	t.)											
			and	e Ra I if so ecies.	re Spe , whetl	cies ic her the	lentifie Reso	d is/aı urce <i>F</i>	ıre li Area	kely a to b	to co be al	ontii Itere	nue ed is	to l	oe lo fact _l	cate part	d or of th	n or ne h	near abita	the p t of th	oroje ne F	ect, Rare
				-	Γhat if	the pro	oject a	lters F	Res	ourc	e Ar	ea(s	s) w	ithir	the	hab	itat (of a	Rare	e Spe	cies	s:
				-	Γhe Ra	are Sp	ecies i	s iden	ntifie	ed;												
			hav	e no	short o	mmeno or long s provi	term a	advers	s or se e	cond	ditior on t	ns n the	ece hab	ssa itat	ry to of th	ens e lo	sure cal p	tha: opt	t the ulatio	proje n of t	ct w :he	/ill
Int	tent.			/	An app	roved	NHES	iP hab	bitat	t mar	nage	eme	nt p	lan	is at	tach	ed v	vith	this	Notic	e of	
	Div	Nat MA 1 R We	ural Divi abbi stbo	Herit sion t Hill rough	age & of Fish Road n, MA (or a pro Endar neries o 01581 Sheries	ngered & Wildl	Spec														
	□ Ap _l Tin	pend ne of	If th lix B Yea	e pro of the	ject w e Divis	ill occu sion of ns (TO army.r	ır withi Marine Ys) fo	e Fish r Coas	nerie Istal	es (D Alte	MF) ratio	Tec n P	chni roje	cal cts'	Repo	ort T ed A	R 4° pril :	7 "N 201	1arin 1	e Fisl	herie	
			Obt	ain a	DMF	written	deter	minati	ion :	statir	ng:											
				-	The pr	opose	d work	does	NC	T re	quir	e a	TO	Y re	stric	tion.						
						work reded co											ende	ed T	OY r	estric	tion	1
			al R	eport	s TR 1	ay affe .5 thro service	ugh 18	3, date	ed 2	2004	:						ırine	Fis	herie	s (DI	VIF)	
				(Obtain	a DM	F writte	en det	tern	ninat	ion s	stati	ng:									
				The	desigr	ı speci equirer	fication	ns and	d op	erat	iona			or tł	ne pr	ojec	t are	e co	mpa	tible \	with	the



Bureau of Resource Protection - Wetlands

WPA Form 3 – Notice of Intent **Appendix A: Ecological Restoration Limited Project Checklists**

North Shore - Hull to New Hampshire border:

MassDEP File Number
Document Transaction Number

Frankli	in
City/Town	

Massachusetts Wetlands Protection Act M.G.L. c. 131, §40

The design specifications and operational plan for the project are not compatible with the passage requirements of the fish run.

Required Actions (310 CMR 10.11) (cont.)

Send the request for a written or electronic determination to:

	South Shore – Cohasset to Rhode Island border, and the Cape & Islands:				Rhode Islar	North Shore – Hull to New Hampshire border:	
	Division of Marine Fisheries – South Coast Field Station			s –	Division of Marine Fisheries –		
				_	North Shore Field Station		
	Att	n: Env	ironment	al Revie	wer		Attn: Environmental Reviewer
			n Rodney		Blvd.		30 Emerson Avenue
			ord, MA				Gloucester, MA 01930
	Em	nail: <u>Di</u>	<u>MF.EnvR</u>	eview-Se	outh@state.r	<u>na.us</u>	Email: <u>DMF.EnvReview-North@state.ma.us</u>
	Div	ision (of Fishe	ries and	Wildlife – h	ttps://www.m	ass.gov/orgs/division-of-fisheries-and-wildlife
		strear	n and the	e in-wate	er work will no	ot occur betv	rk that will impact a non-tidal perennial river or veen May 1 and August 30. sion of Fisheries and Wildlife (DFW) as to whethe
					requires a T		
				The pr	oposed work	does NOT	require a TOY restriction.
			The pr	oposed tion and	work require other conditi	s a TOY resi ions is attach	riction. The DFW determination with TOY eed.
		Mass	DEP Wa	ter Qual	ity Certifica	tion	
		amou	nt in an C	Dutstand	ling Resourc	e Water (OR	more in a Resource Area or dredging of any W). A copy and proof of the MassDEP Water is attached to the NOI.
		This p	roject is	a Comb	ined Permit A	Application fo	or 401 Dredging and Restoration (BRP WW 26).
	Ma	ssDEF	Wetlan	ds Rest	riction Orde	r	
	ls a Re	any por strictio	tion of th n Act (M.	e site su G.L. c. 1	bject to a Wo .31, § 40A) o	etlands Rest or the Coasta	riction Order under the Inland Wetlands I Wetlands Restriction Act (M.G.L. c. 130, § 105)′
		Yes			No		
	De	partme	ent of Co	nserva	tion and Red	creation	
	Of	fice of	Dam Sai	fety			
		and R	ecreation	n Office	of Dam Safe	ty that the da	ermination from the Department of Conservation am is not subject to the jurisdiction of the Office that the dam removal does not require a permit



Bureau of Resource Protection - Wetlands

WPA Form 3 – Notice of Intent Appendix A: Ecological Restoration Limited Project Checklists

Document Transaction Number

Franklin City/Town

Massachusetts Wetlands Protection Act M.G.L. c. 131, §40

under 302 CMR 10.00 or a permit authorizing the dam removal in accordance with 302 CMR 10.00 has been issued.

Required Actions (310 CMR 10.11) (cont.)

f. Additional Plan or Document Title

	Are	eas of Critical E	nviror	nmental Concern (ACEC	s)		
	Is any portion of the proposed project within an Area of Critical Environmental Concern (ACEC)?						
		Yes No		If yes, provide name of A MassDEP Website for AC	CEC (see instructions to WPA Form 3 or CEC locations).		
	Nan	ne of ACEC					
M	inir	num Requi	red I	Documents (310 C	MR 10.12)		
	tice Thi	of Intent Applicat is Notice of Inten	ion for t meet	an Ecological Restorations all applicable requirement	I provide supporting materials <u>before</u> submitting an Project. Ints outlined in for Ecological Restoration Projects re that all documentation is included with the NOI.		
	At a	a minimum, a No	tice of	Intent for an Ecological R	estoration Project shall include the following:		
☑ Description of the project's ecological restoration goals;					n goals;		
	X	The location of	the Ec	ological Restoration Proje	ct;		
		Description of the	ne con	struction sequence for cor	mpleting the project;		
	A map of the Areas Subject to Protection Under M.G.L. c. 131, § 40, that will be temporarily or permanently altered by the project or include habitat for Rare Species, Habitat of Potential Regional and Statewide Importance, eel grass beds, or Shellfish Suitability Areas.						
☐ The method for BVW and other resource area boundary delineations (MassDEP BVW Field D Form(s), Determination of Applicability, Order of Resource Area Delineation, etc.) is attached documentation methodology.							
	\mathbf{x}	List the titles and dates for all plans and other materials submitted with this NOI.					
		Attachments : Pra. Plan Title	roject De	scription and Figures			
		SOLitude Lake M b. Prepared by	anageme	ent	c. Signed and Stamped by		
		d. Final Revision Da	ate		e. Scale		

g. Date



WPA Form 3 – Notice of Intent

Appendix A: Ecological Restoration Limited Project Checklists

MassDEP	ile Number
Document	Fransaction Numbe
Franklin	

Provided by MassDEP:

City/Town

Massachusetts Wetlands Protection Act M.G.L. c. 131, §40

- ☐ If there is more than one property owner, attach a list of these property owners not listed on this form.
- X Attach NOI Wetland Fee Transmittal Form.

Minimum Required Documents (310 CMR 10.12)

	An evaluation of any flood impacts that may affect the built environment, including without limitation, buildings, wells, septic systems, roads or other man-made structures or infrastructure as well as any proposed flood impact mitigation measures;
X	A plan for invasive species prevention and control;
	The Natural Heritage and Endangered Species Program written determination in accordance with 310 CMR 10.11(2), if needed;
	Any Time of Year restrictions and/or other conditions recommended by the Division of Marine Fisheries or the Division of Fisheries and Wildlife in accordance with 310 CMR 10.11(3), (4), (5), if needed;
X	Proof that notice was published in the Environmental Monitor as required by 310 CMR 10.11(1;
$\overline{\mathbf{x}}$	A certification by the applicant under the penalties of perjury that the project meets the eligibility criteria set forth in 310 CMR 10.13;
	If the Ecological Restoration Project involves the construction, repair, replacement or expansion of infrastructure, an operation and maintenance plan to ensure that the infrastructure will continue to function as designed;
	If the project involves dredging of 100 cubic yards or more or dredging of any amount in an Outstanding Resource Water, a Water Quality Certification issued by the Department pursuant to 314 CMR 9.00;
	If the Ecological Restoration Project involves work on a stream crossing, information sufficient to make the showing required by 310 CMR 10.24(10) for work in a coastal resource area and 310 CMR 10.53(8) for work in an inland resource area; and
	If the Ecological Restoration Project involves work on a stream crossing, baseline photo-points that capture longitudinal views of the crossing inlet, the crossing outlet and the upstream and downstream channel beds during low flow conditions. The latitude and longitude coordinates of the photo-points shall be included in the baseline data.
	This project is subject to provisions of the MassDEP Stormwater Management Standards. A copy of the Stormwater Report as required by the Stormwater Management Standards per 310 CMR 10.05(6)(k)-(q) is attached.
X	Provide information as the whether the project has the potential to impact private water supply wells including agricultural or aquacultural wells or surface water withdrawal points.



Bureau of Resource Protection - Wetlands

WPA Form 3 - Notice of Intent **Appendix A: Ecological Restoration Limited Project Checklists**

Massachusetts Wetlands Protection Act M.G.L. c. 131, §40

Provided b	y wassuep.	

MassDEP File Number

Document Transaction Number

Franklin

City/Town

Certification that the Ecological Restoration Project Meets the **Eligibility Criteria**

I hereby certify under penalties of perjury that the Ecological Restoration Project Notice of Intent application does not meet the Eligibility criteria for an Ecological Restoration Order of Conditions set forth in 310 CMR 10.13, but does meet the Eligibility Criteria for a Ecological Restoration Limited Project set forth in 10.24(8) or 10.53(4) whichever is applicable. I certify that I am familiar with the information contained in the application, and that to the best of my knowledge and belief such information is true, complete, and accurate. I further certify that I possess the authority to undertake the proposed activities.

Paul Langley Paul Langley (Mar 1, 2023 11:46 EST) Signature of Applicant or Authorized Agent 03/01/23 Paul Langley Printed Name of Applicant or Authorized Agent

The certification must be signed by the applicant; however, it may be signed by a duly authorized agent (named in Item 2) if this form is accompanied by a statement by the applicant designating the agent and agreeing to furnish upon request, supplemental information in support of the application.



Important: When filling out forms on the computer, use only the tab key to move your cursor - do not use the return

1.

2.

3.





Massachusetts Department of Environmental Protection

Bureau of Resource Protection - Wetlands

NOI Wetland Fee Transmittal Form

Massachusetts Wetlands Protection Act M.G.L. c. 131, §40

A. Applicant Information

Location of Project:		
Spruce Pond	Franklin	
a. Street Address	b. City/Town	
c. Check number	d. Fee amount	
C. ORECK HUMBER	a. i de ameant	
Applicant Mailing Address:		
	Langley	
a. First Name	b. Last Name	
Spruce Pond Village Association		*****
c. Organization		
101 Highbank Rd		
d. Mailing Address		
Franklin		02038
e. City/Town	f. State	g. Zip Code
508-528-5234	pglcov@comcast.net	
h. Phone Number i. Fax Number	j. Email Address	
Property Owner (if different):		
a. First Name	b. Last Name	

To calculate filing fees, refer to the category fee list and examples in the instructions for filling out WPA Form 3 (Notice of Intent).

B. Fees

c. Organization

e. City/Town

d. Mailing Address

h. Phone Number

Fee should be calculated using the following process & worksheet. *Please see Instructions before filling out worksheet.*

Step 1/Type of Activity: Describe each type of activity that will occur in wetland resource area and buffer zone.

Step 2/Number of Activities: Identify the number of each type of activity.

i. Fax Number

Step 3/Individual Activity Fee: Identify each activity fee from the six project categories listed in the instructions.

Step 4/Subtotal Activity Fee: Multiply the number of activities (identified in Step 2) times the fee per category (identified in Step 3) to reach a subtotal fee amount. Note: If any of these activities are in a Riverfront Area in addition to another Resource Area or the Buffer Zone, the fee per activity should be multiplied by 1.5 and then added to the subtotal amount.

Step 5/Total Project Fee: Determine the total project fee by adding the subtotal amounts from Step 4.

Step 6/Fee Payments: To calculate the state share of the fee, divide the total fee in half and subtract \$12.50. To calculate the city/town share of the fee, divide the total fee in half and add \$12.50.

g. Zip Code

f. State

j. Email Address



В

Massachusetts Department of Environmental Protection

Bureau of Resource Protection - Wetlands

NOI Wetland Fee Transmittal Form

Massachusetts Wetlands Protection Act M.G.L. c. 131, §40

Step 1/Type of Activity	Step 2/Number	Step	Step 4/Subtotal Activity
Step 1/1 ype of Activity	of Activities	3/Individual Activity Fee	Fee Fee
Category 2e	1		\$500
	Step 5/Te	otal Project Fee:	\$500
	Step 6/	Fee Payments:	
	Total	Project Fee:	\$500 a. Total Fee from Step 5
	State share	of filing Fee:	\$237.50 b. 1/2 Total Fee less \$ 12.50
	City/Town share	e of filling Fee:	\$262.50 c. 1/2 Total Fee plus \$12.50

C. Submittal Requirements

a.) Complete pages 1 and 2 and send with a check or money order for the state share of the fee, payable to the Commonwealth of Massachusetts.

Department of Environmental Protection Box 4062 Boston, MA 02211

b.) To the Conservation Commission: Send the Notice of Intent or Abbreviated Notice of Intent; a copy of this form; and the city/town fee payment.

To MassDEP Regional Office (see Instructions): Send a copy of the Notice of Intent or Abbreviated Notice of Intent; a **copy** of this form; and a **copy** of the state fee payment. (E-filers of Notices of Intent may submit these electronically.)

ATTACHMENT A

Franklin Conservation Commission Forms

- 1. Property Access Signature Form
- 2. Application Process Signature Form
- 3. Resource Area Impact Summary Form
- 4. Local Filing Fee Calculation Worksheet

Town of Franklin Conservation Commission

LOCAL FILING FEE CALCULATION WORKSHEET

1.	NOTICE OF INTENT (NOI)		
1.1.	New Individual Single Family Home (SFH) This includes all projects associated with a SFH	\$200.00	
1.2.	Work Associated with Existing Residential Propagation Above-ground pools, fences or other incidental projection involving land disturbance that are not covered by the	\$50.00 cts	
1.3.	Control of Nuisance Vegetation This category shall not apply to any non-natural deposition of material e.g. vegetative debris	\$50.00	<u>\$50.00</u>
1.4.	Subdivisions		
	Base Fee Infrastructure in Buffer Zone or Resource Area	\$600.00	Roads
	linear feet x \$2.00 = *Drainage Structures X \$10.0 Wetland Resource Area Disturbedsquare		
	(If single family homes are proposed as part of a subapplication, for each house in jurisdiction, individual I		pply.)
1.5. I	Multifamily Dwellings, including Condominium U MF	Inits : DU x \$100.00_	

	Base Fee \$6 Infrastructure in Buffer Zone or Resource Area	500.00	 Roads
	linear feet x \$2.00 = *Drainage Structures	t x \$0.50	
2.	REQUEST FOR DETERMINATION (RDA)		\$100.00
3.	MINOR BUFFER ZONE ACTIVITY (MBZA)		\$50.00
4. 5.	ABBREVIATED NOTICE OF RESOURCE AREA DETER (ANRAD) \$0.50/foot/resource are OTHER PERMITS/SERVICES		ION =
	Order of Conditions Extension \$5 Certificate of Compliance Request \$5 Certificate Re-Inspection \$5 Status Letter for Financial Institution \$1	50.00 50.00 50.00 100.00	
6.	FILING FEE CALCULATION		
	Town Share of State Fees (See NOI Wetland Fee Transmittal Form) Local Filing Fee Calculated Above TOTAL Due Town of Franklin (Check No.1) State Share of Filing Fee (See NOI Wetland Fee Transmittal Form) TOTAL Due DEP (Check No. 2)	\$_ \$_	2.50 7.50

7.

1.6. Commercial/Industrial

ADVERTISING FEE (Check No. 3)

TBD

The fee will be the exact amount the newspaper charges for that specific advertisement. Once the advertisement is placed with the paper, by the Conservation Commission, the applicant will be notified of the cost and will be expected to submit a check for that exact amount, payable to the Town of Franklin, to the Conservation Department prior to the first hearing.

*Drainage structures: catch basins, manholes, leaching basins, gutter inlet or any other man-made structure (other than a pipe) for purposes of controlling drainage.

Town of Franklin Conservation Commission

RESOURCE AREA IMPACT SUMMARY FORM

The Franklin Wetlands Protection Bylaw Franklin Town Code Section 181

Resource Area	Alteration Proposed	Mitigation Proposed
Bordering Vegetated Wetland		
(SF) Bank (LF)		
Land Under Water Bodies (SF)	1,306,800 Sq-ft	0 Sq-ft
Isolated Wetland (SF)		
Vernal Pool (SF)		
Buffer Zone (SF)		
Riverfront (SF)		
100-Year Floodplain (CF)		
(SF) = Square Feet (LF) = Linear Feet (CF) = Cubic Feet Flood Storage		

Town of Franklin Conservation Commission

APPLICATION PROCESS SIGNATURE FORM

There are three different applications that can be submitted to undertake work in a jurisdictional area: a Notice of Intent (NOI), a Request for Determination (RDA) and a Minor Buffer Zone Activity (MBZA). All three applications have different criteria for submission and approval and the NOI and RDA are governed by both the state law and the local bylaw. The MBZA is issued under the local bylaw only.

When a potential applicant requests advice from the Conservation Agent on which application to file, the opinion of the Agent is based on the information given by the potential applicant and any other information available to the Agent, e.g. the town's GIS system. The Agent has no legal right to go onto private property at any time until after an application is filed or permission of the property owner is given.

It is important that all applicants understand that after an application is filed, additional information may come to light e.g. via a field inspection or a review of the application, that may impact the scope of the submitted application and the approval process. Therefore, it is the ultimate responsibility of the applicant to decide which application to file.

In light of the above, please sign below indicating an understanding of this policy and submit it with the application.

Paul Langley Paul Langley (Mar 22, 2023 11:57 EDT)	03/22/23	
Signature of Property Owner	Date	

ATTACHMENT B

SPRUCE POND

1.0 Introduction

The "Applicant", the Spruce Pond Village Association, is seeking approval to continue an Aquatic Management Program at Spruce Pond. The ongoing objective of the management program is to 1) control the growth of nuisance and non-native aquatic plant species, in particular, variable watermilfoil (Myriophyllum heterophyllum) and purple loosestrife (Lythrum salicaria), and nuisance filamentous algae, 2) to improve and maintain open water habitat, maintain water quality, promote growth of less pervasive native plant species, and 3) to provide safe recreational access to the pond. Based on the type, distribution, and density of vegetation within Spruce Pond, it has been concluded the restoration goals of the Applicant can best be achieved through regular monitoring and the prudent use of USEPA/MA DAR registered herbicides and algaecides.

The proposed project has been filed as an Ecological Restoration Limited Project under 310 CMR 10.53(4) and will protect the interest of the Wetland Protection Act by controlling a nuisance species, improving fish habitat, improving water quality and slowing lake eutrophication.

2.0 Site Description:

Spruce Pond is a 5.25-acre waterbody with two basins separated by Quince Island Road. The larger portion of the pond is 4.75-acres, while the smaller section is 0.5-acres. The southern portion wraps around the southern end of the property. The pond's watershed is small with the main source of water being from surficial runoff from the immediate area, supplemented by a small brook that runs through undeveloped land to the south of the pond.

The entirety of the pond would be considered a littoral area, where sunlight penetrates through the water to the sediment and can support dense aquatic macrophyte growth. The pond's outlet structure is located adjacent to King Street. Outflow from the pond continues north until it enters the Beaver Pond wetlands. The shoreline of Spruce Pond Is used for fishing, irrigation, and passive wildlife viewing and the area around that supports moderate to extensive residential development.

The proposed management program is a continuation of the previously approved Order of Conditions (DEP #159-1193) and will continue the objectives of controlling invasive growth, while seeking to improve the biologic function of the waterbody. Details on the plant growth can be found in the next section.

The following observations were made during multiple surveys and site visits at the pond: During the growing season, sparse to moderate variable watermilfoil patches grow throughout both the larger and smaller basins. Benthic filamentous algae was observed growing primarily along the shoreline and on the milfoil patches. Established patches of white and yellow water lilies (Nymphaea odorafa & Nuphar variagafa) grow along the shoreline adjacent to King Street in the No-Management Area; smaller patches of waterlilies were also encountered within the Management Area. Purple loosestrife was observed scattered intermittently around the shoreline on the rip-rap of the bank. If unmanaged, dense growth of vegetation can degrade water quality, fish/wildlife habitat, and reduce recreational access to the pond.

Based on the goals of the Applicant, a management program focusing on regular monitoring and chemical treatment with USEPA/MA DAR approved herbicides and algaecides is proposed to

control the non-native and nuisance plant and algae species to maintain open water conditions and maintain desirable water quality.

3.0 Proposed Management Program

Multiple-year (5-year) approval is requested for the reimplementation of the successful Aquatic Management Program at Spruce Pond. The continued goal of the management program is to control growth of variable watermilfoil and other nuisance aquatic plant and algae species, to improve and maintain open water habitat, promote the growth of less pervasive native plant species, and provide safe recreational access to the pond through an integrated management program. This management program has been developed to be compatible with the goals of Applicant keeping in mind the regulatory responsibilities of the Franklin Conservation Commission and MA DEP.

As with any dynamic system, the ability to change and modify the management program is paramount to its success. The primary objective of the management program is to continue controlling variable watermilfoil growth. The other objectives - improving water quality and maintaining open water habitat- can be achieved through regular monitoring supplemented by the prudent use of USEP A/ MA DAR registered aquatic herbicides and algaecides. Specifically, we are requesting approval for use of diquat (trade name: Tribune) and glyphosate (Aqua Pro) herbicides, and copper-based algaecides. Additionally, we are seeking conditional approval for fluridone (Sonar), should conditions within the waterbody require different management techniques.

The proposed herbicides and algaecides specifically affect the target species to be controlled and have a negligible effect on the non-target species and wildlife when applied in accordance with the label directions. All chemicals are applied at or below suggested does according to the product label. All doses are based on plant types and densities, so that a minimum amount of the chemicals will be introduced into the waterbody.

No significant alteration to the wetland resource areas will occur as a result of the proposed pond management program; instead, the resource areas will be enhanced by controlling a non-native, invasive aquatic plant species, dense native vegetation, and improving water quality. 5.2 Proposed Products and Management Techniques

Details on Proposed Treatment Chemicals

Diquat (Tribune® - EPA # 100-1091 or equivalent)

Tribune (diquat) is an effective herbicide for partial-pond treatments due to its rapid mode of action and short herbicide concentration-exposure-time requirements. Even though diquat is considered to be a contact herbicide, longer term control may be seen as plants' root crowns will not be allowed to develop. The USEPA/MA registered herbicide diquat dibromide will be applied to the area at or below the permissible label dose. Tribune is a widely used herbicide, applied to greater than 500 lakes and ponds each year throughout the northeast, to control nuisance submersed aquatic plants. Diquat would be applied to control milfoil, curly-leaf pondweed and other nuisance submersed plants at the application rate of 1 .0- 2.0 gal/acre, if necessary.

Temporary water use restrictions for diquat are as follows: 1) No drinking or cooking for 3 days. 2) No irrigation of turf for 3 days and of food crops for 5 days, and 3) No livestock watering for 1 day. There are no restrictions on swimming, boating, or fishing, but prudent herbicide/algaecide management dictates that we should close the pond on the day of treatment. The shoreline of the pond will be posted with signs warning of these temporary water use restrictions, prior to treatment.

Diquat is translocated to some extent within the plant. Its rapid action tends to disrupt the leaf cuticle of plants and acts by interfering with photosynthesis. Upon contact with the soil, it is adsorbed immediately and thereby biologically inactivated. Residual levels of diquat in treated water declines rapidly and their reduction is due to the uptake by the targeted vegetation and adsorption to suspended soil particles in the water or on the bottom mud. Photochemical degradation accounts for some loss under conditions of high sunlight and clear waters.

Impacts Specific to the Wetlands Protection Act using Diquat

- Protection of public and private water resources Benefit (water quality improvement)
- Protection of groundwater supply Neutral no interaction as diquat is absorbed to soil particles
- Flood control Neutral (no significant interaction)
- Storm damage prevention Neutral (no significant interaction)
- Prevention of pollution Generally neutral (no significant interaction), but could be a
 detriment if plant die-off causes low oxygen at the bottom of the lake
- Protection of land containing shellfish Generally neutral (no significant interaction), but reduced algae might reduce food resources for shellfish, and direct toxicity is possible under unusual circumstances
- Protection of fisheries Possible benefit (habitat enhancement) and possible detriment (food source alteration, loss of cover)
- Protection of wildlife habitat Possible benefit (habitat enhancement) and possible detriment (food source alteration, loss of cover)

Glyphosate (Aqua Pro® - EPA # 62719-324-67690, Rodeo - EPA # 62719-324 or equivalent)

Glyphosate is used to control waterlilies, watershield and emergent plants such as purple loosestrife and common reed. It is typically applied in August/September for control of emergent species. Glyphosate would be applied at the recommended Federal/State concentration of 3 quarts/acre. There are no water use restrictions associated with the use of glyphosate other than use in the vicinity of potable water intakes, but prudent practice calls for restriction of water usage on the day of treatment as an additional safeguard. These restrictions are consistent with good pesticide practice and Massachusetts guidelines for aquatic treatments.

Glyphosate is a systemic herbicide and is foliar active. This means the herbicide is active only on contact with the plant. It has no activity in surrounding soil or water. The chemical is applied to the leaves of the target plant and is translocated down into the rhizomes or roots of the plant. Glyphosate is absorbed by plant foliage and moves throughout plant tissues. Once inside the plant, the active ingredient in glyphosate interrupts the plant's ability to produce a protein it needs to live. The protein that glyphosate targets is found only in plants. It does not exist in humans, wildlife or fish. Glyphosate binds tightly to most types of soil particles and is unavailable for root uptake. There is low potential for leaching or contamination of groundwater with glyphosate herbicide. Microorganisms in the soil and water break down into its natural components.

Impacts Specific to the Wetlands Protection Act using Glyphosate4

- Protection of public and private water supply Protection of public and private water supply - Detriment (prohibition within one quarter mile of surface drinking water supplies due to toxicity), but generally neutral where allowed
- Protection of groundwater supply Neutral (no interaction)
- Flood control Neutral (no significant interaction)
- Storm damage prevention Neutral (no significant interaction)
- Prevention of pollution Generally neutral (no significant interaction), but could be a
 detriment if plant die-off causes low oxygen at the bottom of the lake
- Protection of land containing shellfish Neutral (no significant interaction)
- Protection of fisheries Possible benefit (habitat enhancement) and possible detriment (food source alteration, loss of cover)
- Protection of wildlife habitat Possible benefit (habitat enhancement) and possible detriment (food source alteration, loss of cover)

Algaecides (Captain - EPA# 67690-9, SeClear - EPA# 67690-SS, GreenClean PRO - EPA #70299-15, or equivalent)

Approval for the use of a copper or peroxide based algaecide is requested in the event that nuisance algae conditions develop within the pond, warranting treatment.

Copper based algaecides (i.e. CuSO4, Captain, SeClear) are widely used and are applied to lakes and ponds throughout North America to control nuisance filamentous and microscopic algae. There are no water use restrictions associated with copper-based algaecides and S0Litude treats several direct, potable (drinking) water reservoirs and a number of recreation waterbodies in the Commonwealth with these algaecides, on a yearly basis. The concentrated liquid algaecides are first diluted with pond water and are then sprayed throughout the pond area. The application rate is generally 0.2 ppm or less for algae control. If applied, treatment will not exceed 50% of the pond volume.

Peroxide based algaecides (e.i. GreenClean PRO, GreenClean Liquid) are a recent addition to algae management. Similar to copper algaecides, there are no water use restrictions. The concentrated products are diluted with pond water and then sprayed evenly throughout the treatment area. The application rate is 0.5 - 1.5 gallons per acre-foot for algae control. If applied, treatment will not exceed 50% of the pond volume.

Impacts Specific to the Wetlands Protection Act using Copper5 and Peroxide algaecides

- Protection of public and private water supply Benefit (used to control algae)
- Protection of groundwater supply Neutral (no significant interaction)
- Flood control Neutral (no significant interaction)
- Storm damage prevention Neutral (no significant interaction)
- Prevention of pollution Generally neutral (no significant interaction), but could be a
 detriment if algae/plant die-off causes low oxygen at the bottom of the lake or causes
 release of taste and odor compounds or toxins
- Protection of land containing shellfish Generally neutral (no significant interaction), but reduced algae might reduce food resources for shellfish, and direct toxicity is possible under unusual circumstances.

- Protection of fisheries Possible benefit (habitat enhancement) and possible detriment (food source alteration, direct toxicity).
- Protection of wildlife habitat Possible benefit (habitat enhancement) and possible detriment (food source alteration, direct toxicity).

Fluridone (Sonar® - EPA# 67690-4 or equivalent)

Fluridone is a systemic herbicide that offers long-term control on invasive and nuisance aquatic vegetation. This herbicide hinders the ability of susceptible plants to produce carotene which protects chlorophyll from photodegradation, which results in mortality and subsequent long-term control of the targeted species (i.e., directly impacts the standing population and prevents future spread). This process is known as chlorosis and may be observed visually as the plant begins to lose its green color and take on a white or pink shade. Fluridone requires an extended contact time (45-60 days), so it has historically been used for low-dose, whole-pond treatments where dilution and contact time are more predictable, however, new granular formulations do allow for more effective spot-treatment.

Fluridone, when applied at recommended dosages, is generally viewed as having one of the most environmentally friendly toxicology profiles of all products currently on the market. In fact, the US EPA has approved a limit of 150 ppb to be allowed in water used for drinking. Ideally, fluridone treatments are initiated early in the growing season when target vegetation is low or starting emergence. Presently, liquid and granular formations of this herbicide are available and included under this management plan. For aqueous applications, this chemical will be placed into an onboard mixing tank, mixed with pond water and evenly distributed throughout the surface of the treatment area via boat. This herbicide will be injected under the water surface through trailing hoses, minimizing the chance of chemical drift and assuring accurate placement of over the target species. For granular applications, the herbicide will be placed into a Heard spreader mounted to the bow of the treatment vessel and evenly distributed over the surface of the treatment area.

Fluridone water use restrictions include no application within one-quarter mile of a potable water intake and no use of treated water for irrigation purposes within 30 days of application. Although there are no restrictions on swimming, boating or fishing, prudent use suggests that we close the pond on the day of treatment. The shoreline of the pond will be posted with signs warning of these temporary water uses restrictions, prior to treatment. impacts Specific to the Wetlands Protection Act using Fluridone6

- Protection of public and private water supply Generally neutral, but may have detriment at high doses (prohibition within 0.25-mi. of drinking water intakes at doses >20 ppb)
- Protection of groundwater supply Generally neutral (no significant interaction)
- Storm damage prevention Neutral (no significant interaction)
- Prevention of pollution Generally neutral (no significant interaction)
- Protection of land containing shellfish Generally neutral (no significant interaction)
- Protection of fisheries Possible benefit (habitat enhancement) and possible detriment (food source alteration, loss of cover)

Protection of wildlife habitat - Possible benefit (habitat enhancement) and possible detriment (food source alteration, loss of cover)

Proper herbicide application allows for targeted plant control without posing an unreasonable adverse risk to non-target species and wildlife. Written approval from the Commission will be sought should alternate products be considered in future years. All products proposed for use will be registered for aquatic use in Massachusetts.

Management Technique Descriptions

Detailed information on all the approaches proposed in this NOi can be found at the Massachusetts Department of Conservation and Recreation, Lakes and Ponds Program website. There are links under the Publications tab to the "Generic Environmental Impact Report for Eutrophication and Lake Management in Massachusetts" and the "Practical Guide to Lake Management in Massachusetts."

Monitoring

Regular inspections will be conducted in order to assess the growth phase of the target plant species and overall pond conditions. Post-management inspections will be conducted in order to assess the efficacy of the management efforts and any impacts on non-target species so future applications can be properly adjusted to minimize non-target impacts. Year-End Reports documenting our annual management efforts, observed conditions, management efficacy, and future recommendations can be provided to the Commission.

4.0 Alternatives Analysis

Alternatives to the proposed Aquatic Plant Management Plan were considered. SOLitude evaluated all available strategies for management of Spruce Pond. Findings and recommendations are based on direct experience and discussions found in the "Eutrophication and Aquatic Plant Management" in Massachusetts GEIR, EOEA 2004

Bottom Weed Barriers: Not Recommended

Physical controls, such as the use of bottom weed barriers (i.e. Aquatic Weed Net or Palco) can be effective for small dense patches of nuisance vegetation, but are not cost effective or feasible for large areas. Weed barriers are expensive to install and maintain at -\$1.75/ft2 (material & installation). Semi-annual maintenance to retrieve, clean and re-deploy the barriers would be expensive and time consuming. Additionally, covering expansive areas of the pond bottom may also have detrimental impacts on invertebrates or other types of wildlife.

Harvesting: Not Recommended

Harvesting of variable watermilfoil is not recommended because its ability to reproduce through vegetative fragmentation, leading to increased spread into previously un-infested areas or further intensifying growth rates. Additionally, harvesting would be costly and at best would only provide a season of relief from the native vegetation growth with no guarantee of success. The disruption and nontarget impacts would be more significant than with spot-treatments using aquatic herbicides.

5.0 Compliance

Massachusetts Wetlands Protection Act:

The objective of this project is to manage nuisance vegetation and algae growth. Managing densities of native species will typically not adversely affect wildlife habitat and will not negatively impact other interests of the Massachusetts Wetlands Protection Act. No significant

alteration to wetland resources areas will occur as a result of the proposed management program; instead the resource areas will be enhanced by controlling the nuisance plant and algae growth within the pond.

The proposed management activities are consistent with the guidelines in the following documents:

- Final Generic Environmental Impact Report: Eutrophication and Aquatic Plant Management in Massachusetts (June 2004)
- Guidance for Aquatic Plant Management in Lakes and Ponds: As it Relates to the Wetlands Protection Act (April 2004 DEP Policy/SOP/Guideline #RP/DWM/WW/G04-1)
- The Practical Guide to Lake Management in Massachusetts (2004)

DEP License To Apply Chemicals:

All chemical applications will be performed by Certified Applicators. The USEPA/MA registered aquatic herbicides will be applied at recommended label rates, in accordance with the "Order of Conditions" and DEP "License to Apply Chemicals" permits (BRP WM04). Prior to treatment, the shoreline will be posted with signs warning of all temporary water use restrictions. A site specific "License to Apply Chemicals" for the proposed treatment will be filed with Massachusetts DEP, Office of Watershed Management.

Massachusetts Environmental Policy Act:

The strategies proposed in this NOI are options approved under the Massachusetts Environmental Protection Act (MEPA) process that was approved in 2004 with the issuance of the FGEIR and the Practical Guide to Lake and Pond Management in Massachusetts. These approaches do not require individual MEPA review.

Massachusetts Endangered Species Act:

According to the most recent Natural Heritage maps provided by MA GIS (Figure 3), Spruce Pond is not located within an area designated as Priority Habitats of Rare Species as determined by the Massachusetts Natural Heritage & Endangered Species Program (NHESP). A formal review by NHESP is not required.

6.0 Impacts of the Proposed Management Plan Specific to the Wetlands Protection Act:

Protection of public and private water supply – Spruce Pond is not used directly as a drinking water supply. Aquatic herbicide treatment at the pond will not have any adverse impacts on the public or private water supply, when used in accordance with the project label and conditions of the MA DEP License to Apply Chemicals.

Protection of groundwater supply – According to available studies, there is no reason to believe that the groundwater supply will be adversely impacted by the proposed management strategies, specifically the application of the chemicals at the proposed rates to Spruce Pond, when used in accordance with the product labels. Contamination of groundwater by aquatic herbicides is limited by their low rate of application, rapid rate of degradation for the chemicals, and uptake by target plants. SŌLitude's State licensed applicators take all necessary precautions when mixing and disposing of all chemical containers.

Flood control and storm damage prevention – No construction, dredging or alterations of the existing floodplain and storm damage prevention characteristics of the pond are proposed. However, in some instances, abundant and excessive aquatic plant growth can contribute to high water and flooding. Most commonly this occurs in the vicinity of waterbody outlets or water conveyance channels and structures. The unmanaged, annual growth and decomposition of abundant plant growth is also known to increase sediment deposition at an accelerated rate. Therefore, the proposed management approaches may increase the capacity of the resource area over the long-term to provide flood protection.

Prevention of pollution – No degradation of water quality or increased pollution is expected by the proposed management approaches. The proposed herbicides are relatively slow-acting in controlling the nuisance vegetation. This results in a slow release of nutrients from the decaying plants, reducing the potential for increases in nutrients that can cause algae blooms. Removal of the excessive growth of aquatic vegetation will contribute to improved water circulation and a reduction in the potential for anoxic conditions. The post-treatment decrease in plant biomass will help to decrease the rate of eutrophication currently caused by the decomposing of excessive plant material.

Protection of fisheries and shellfisheries – Contiguous, dense beds of aquatic vegetation provide poor habitat for most species of fish. Dense plant cover frequently results in significant diurnal fluctuations in dissolved oxygen as well as oxygen depletion during certain times of the year. While temporary effects on some desirable submersed and floating-leafed species may occur following the application of an aquatic herbicide, non-target plants typically rebound quickly. Shoreline emergent plants will not be impacted following the use of aquatic herbicides.

Protection of wildlife and wildlife habitat – In general, excessive and abundant plant growth, especially non-native plants, provides poor wildlife habitat for fish and other wildlife. The proposed management plan is expected to help prevent further degradation of the waterbody through excessive weed growth and improve the wildlife habitat value of the pond in the long-term. Maintaining a balance of open water and vegetated areas is intended.

ATTACHMENT C

<u>To</u>: The Environmental Monitor

From: SŌLitude Lake Management

Date: March 14th, 2023

Re: Notification of filing an NOI for Spruce Pond

Anticipated date of submission: March 16th, 2023

The proposed project is seeking approval to initiate an Aquatic Management Program at Spruce Pond in Franklin, MA. USEPA/State registered herbicides will be applied/used to manage invasive/and or non native aquatic vegetation to protect the interests of the Wetlands Protection Act by impeding eutrophication and improving habitat value.

Reviewing Conservation Commission(s):

Franklin Conservation Commission 355 East Central Street,

Franklin, MA 02038

Copies of the NOI may be examined or acquired from the Conservation Commission, or by contacting the applicant's representative, SŌLitude Lake Management, at info@solitudelake.com, or 508-865-1000, Monday - Friday between 9AM and 4PM.

See Conservation Commission website for the meeting schedule for exact dates and agendas.

Town of Franklin Conservation Commission

AFFIDAVIT OF SERVICE

Under the Massachusetts Wetlands Protection Act

(To be submitted to the Massachusetts Department of Environmental Protection and the Franklin Conservation Commission when filing a Notice of Intent)

I, Mary Nickerson hereby certify under the pains and penalties of perjury that on March 14th, 2023, I gave Notification to Abutters in compliance with second paragraph of Massachusetts General Laws Chapter 131, Section 40 in connection with the following matter:

A Notice of Intent filed under the Massachusetts Wetlands Protection Act by SOLitude Lake Management with the Franklin Conservation Commission on March 15th, 2023 for property located on Spruce Pond in Franklin, MA.

The Notification to Abutters form and list of the abutters to whom it was given and their addresses are attached to the Affidavit of Service.

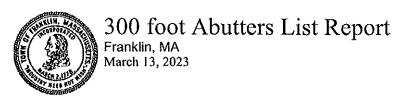
Mey Aucheron	811512033	
Signature O	Date	

Town of Franklin Conservation Commission

NOTIFICATION TO ABUTTERS

Under the Massachusetts Wetlands Protection Act And The Franklin Wetlands Protection Bylaw

In accordance with the second paragraph of Massachusetts General Laws Chapter 131, Section 40, you are hereby notified of the following proposed project:
SOLitude Lake Managementhas filed a Notice of Intent with the Franklin
Conservation Commission for the <u>Spruce Pond Village Association</u> on <u>March 14th, 2023</u> , under the Wetlands Protection Act (M.G.L c.131 §40).
Copies of the Notice of Intent may be examined during regular office hours at SOLitude Lake Management at 590 Lake Street, Shrewsbury, MA 01545
Copies may also be examined by contacting the Franklin Conservation Department located at 355 East Central Street, Franklin, MA, (508) 520-4929.
Notice of the public hearing including the date, time, and place will be published at least five (5) days in advance in the Milford Daily News.
Notice of the public hearing including the date, time, and place will be posted in the Franklin Town Hall at least forty eight (48) hours in advance of the public hearing.
The public hearing will be held on Thursday, March 23rd, 2023, at
You may also contact the Massachusetts Department of Environmental Protection, Central Regional Office, Worcester, MA at (508) 792-7650.



Subject Properties:

Parcel Number:

303-045-000

CAMA Number:

303-045-000-000

Property Address: 1-4 SPRUCE POND RD

Parcel Number:

303-045-000

CAMA Number:

303-045-000-001

Property Address: 1 SPRUCE POND RD

Parcel Number: CAMA Number:

303-045-000 303-045-000-002

Property Address: 2 SPRUCE POND RD

Parcel Number: CAMA Number: 303-045-000

Property Address: 3 SPRUCE POND RD

303-045-000-003

Parcel Number:

303-045-000

CAMA Number:

303-045-000-004

Property Address: 4 SPRUCE POND RD

Parcel Number:

303-045-000

CAMA Number:

303-045-000-005

Property Address: 5 SPRUCE POND RD

Parcel Number:

303-045-000

CAMA Number:

303-045-000-006

Property Address: 6 SPRUCE POND RD

Parcel Number:

303-045-000

CAMA Number:

303-045-000-007

Property Address: 7 SPRUCE POND RD

Parcel Number:

303-045-000

CAMA Number:

303-045-000-008

Property Address: 8 SPRUCE POND RD

Parcel Number:

303-045-000

CAMA Number:

303-045-000-009

Property Address: 29 QUINCE ISLAND RD

Mailing Address: SPRUCE POND VILLAGE C/O LANGLEY

PAUL G

13 SPRUCE POND RD FRANKLIN, MA 02038

Mailing Address: RUSCETTI ROBERT E

1 SPRUCE POND RD

FRANKLIN, MA 02038

Mailing Address: KASPER KAZMIER J

PO BOX 81

BELLINGHAM, MA 02019

Mailing Address: FEGAN MICHAEL J

3 SPRUCE POND RD

FRANKLIN, MA 02038

Mailing Address: KELSO WILLIAM F WILLIAM&JUNE

KELSO REVOC TRUST 4 SPRUCE POND RD FRANKLIN, MA 02038

Mailing Address: LONGO KELLY

5 SPRUCE POND RD FRANKLIN, MA 02038

Mailing Address: CURTIS HOLLIS WAYNE CURTIS

PAMELA J

6 SPRUCE POND RD FRANKLIN, MA 02038

Mailing Address: LANK ANNE C TR LANK REVOCABLE

TRUST

7 SPRUCE POND RD FRANKLIN, MA 02038

Mailing Address:

RUTKOWSKI RONALD A RUTKOWSKI

PHYLLIS A

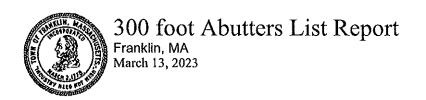
8 SPRUCE POND RD FRANKLIN, MA 02038

Mailing Address: CLORAN MARTHA TR THE MARTHA

CLORAN LIVING TRUST

29 QUINCE ISLAND RD FRANKLIN, MA 02038





Parcel Number: 303-045-000 303-045-000-010 CAMA Number:

Property Address: 30 QUINCE ISLAND RD

Mailing Address: HANSEN SHANNON M TR SHANNON M

HANSEN LIVING TR 30 QUINCE ISLAND RD FRANKLIN, MA 02038

Parcel Number: 303-045-000 CAMA Number: 303-045-000-011

Property Address: 31 QUINCE ISLAND RD

Mailing Address: EBEL JENNIFER S

31 QUINCE ISLAND RD FRANKLIN, MA 02038

Parcel Number: CAMA Number:

303-045-000 303-045-000-012

Property Address: 32 QUINCE ISLAND RD

Mailing Address: ZAHORSKY JOHN, TR JOHN R

ZAHORSKY REVOCABLE TR 32 QUINCE ISLAND RD FRANKLIN, MA 02038

Parcel Number: CAMA Number: 303-045-000 303-045-000-013

Mailing Address: DALTON KAREN E DALTON MICHAEL J

33 QUINCE LANDING FRANKLIN, MA 02038

Parcel Number: CAMA Number:

303-045-000 303-045-000-014 Property Address: 34 QUINCE LNDG

Mailing Address: BARADARAN KATHLEEN 34 QUINCE LANDING

FRANKLIN, MA 02038

Parcel Number:

303-045-000

CAMA Number: 303-045-000-015 Property Address: 35 QUINCE LNDG

Property Address: 33 QUINCE LNDG

Mailing Address: NUGENT PATRICK J NUGENT DONNA K

35 QUINCE LANDING FRANKLIN, MA 02038

Parcel Number:

303-045-000

CAMA Number: 303-045-000-016 Property Address: 36 QUINCE LNDG

Mailing Address: DUBOWSKI KAREN M 36 QUINCE LANDING

FRANKLIN, MA 02038

Parcel Number:

303-045-000

CAMA Number: Property Address: 37 QUINCE LNDG

303-045-000-017

Mailing Address: BATES MARGARET E & GARY TRS

GARY AND MARGARET BATES L TR

37 QUINCE LANDING FRANKLIN, MA 02038

Parcel Number:

303-045-000

CAMA Number: 303-045-000-018 Property Address: 38 QUINCE LNDG

Mailing Address: KRAVATAS MAUREEN T TR MAUREEN T

KRAVATAS REVOC TRUST 38 QUINCE LANDING

Parcel Number:

303-045-000

CAMA Number: 303-045-000-019 Property Address: 39 QUINCE LNDG

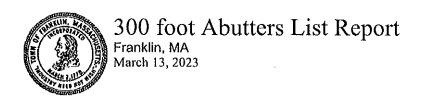
Mailing Address: DOUGHERTY BRIAN J DOUGHERTY

LYNN M

39 QUINCE LANDING FRANKLIN, MA 02038

FRANKLIN, MA 02038





Parcel Number:

303-045-000

CAMA Number:

303-045-000-020

Property Address: 40 QUINCE LNDG

Mailing Address: SPINNEY SHIRLEY A TR SPINNEY

REALTY TRUST

40 QUINCE LANDING FRANKLIN, MA 02038

Parcel Number:

303-045-000

CAMA Number:

303-045-000-021

Property Address: 41 QUINCE LNDG

Mailing Address: PALMER SANDRA K

41 QUINCE LANDING

FRANKLIN, MA 02038

Parcel Number: CAMA Number: 303-045-000

303-045-000-022

Property Address: 42 QUINCE LNDG

Mailing Address: SCHNITZER JAMIE I SCHNITZER

REALTY TRUST

42 QUINCE LANDING FRANKLIN, MA 02038

Parcel Number:

CAMA Number:

303-045-000 303-045-000-023

Property Address: 43 QUINCE LNDG

Mailing Address: WEBSTER LORI ANN

43 QUINCE LANDING FRANKLIN, MA 02038

Parcel Number:

303-045-000

CAMA Number: 303-045-000-024 Property Address: 44 QUINCE LNDG

Mailing Address: KILROY NANCY J

44 QUINCE LANDING FRANKLIN, MA 02038

Parcel Number:

303-045-000

CAMA Number:

303-045-000-025

Property Address: 45 QUINCE LNDG

Mailing Address: JOHANSEN WAYNE ELLIOT JOHANSEN

NANCY CHRISTIE **45 QUINCE LANDING** FRANKLIN, MA 02038

Parcel Number:

CAMA Number:

303-045-000

303-045-000-026 Property Address: 46 QUINCE LNDG Mailing Address:

MCMANUS JR THOMAS E MCMANUS

NATALIYA

46 QUINCE LANDING FRANKLIN, MA 02038

Parcel Number:

303-045-000

CAMA Number:

303-045-000-027

Property Address: 47 QUINCE LNDG

Mailing Address: POTTER JOHN H & GAIL P POTTER

REVOCABLE TRUST 47 QUINCE LANDING FRANKLIN, MA 02038

Parcel Number: CAMA Number: 303-045-000

Property Address: 48 QUINCE LNDG

303-045-000-028

Mailing Address: LEON KENNETH D LEON CATHERINE C

48 QUINCE LANDING FRANKLIN, MA 02038

Parcel Number: CAMA Number:

303-045-000

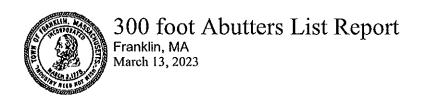
303-045-000-029 Property Address: 49 QUINCE LNDG

Mailing Address: BERG PAULA A & ERIC A TRS PAULA A

BERG LIFE TRUST 159 TEMI ROAD

BELLINGHAM, MA 02019





Parcel Number: **CAMA Number:** 303-045-000

303-045-000-030

Property Address: 50 QUINCE LNDG

Mailing Address: OLSEN CHRISTINE A

50 QUINCE LANDING

FRANKLIN, MA 02038

Parcel Number:

303-045-000

CAMA Number:

303-045-000-031

Property Address: 51 QUINCE LNDG

Mailing Address: KLEIN STEVEN KLEIN EDITH

51 QUINCE LANDING

FRANKLIN, MA 02038

Parcel Number:

303-045-000

CAMA Number:

303-045-000-032 Property Address: 52 QUINCE LNDG

Mailing Address: NUNES JOHN NUNES MARY LEE

52 QUINCE LANDING FRANKLIN, MA 02038

Parcel Number: CAMA Number: 303-045-000

303-045-000-033

Property Address: 53 QUINCE LNDG

Mailing Address: CASEY MICHAEL J CASEY KATHLEEN A

53 QUINCE LANDING FRANKLIN, MA 02038

Parcel Number:

303-045-000

CAMA Number:

303-045-000-034

Property Address: 54 QUINCE LNDG

Mailing Address: PENDLETON JOHN E & NANCY SHAW

TRS 54 QUINCE LNDG REAL ESTATE TR

54 QUINCE LANDING FRANKLIN, MA 02038

Parcel Number:

303-045-000

CAMA Number:

303-045-000-035 Property Address: 55 QUINCE LNDG

Mailing Address: BURR CHARLES H BURR NORMA L L/E

55 QUINCE LANDING FRANKLIN, MA 02038

Parcel Number: CAMA Number:

303-045-000

Property Address: 56 QUINCE LNDG

303-045-000-036

Mailing Address: WICKER LYLE T & CAROL J TRS

WICKER FAMILY 2015 REV TRUST

56 QUINCE LANDING FRANKLIN, MA 02038

Parcel Number:

303-045-000

CAMA Number: Property Address: 69 HIGHBANK RD

303-045-000-037

Mailing Address: REEBENACKER HELEN

69 HIGHBANK DR FRANKLIN, MA 02038

Parcel Number: CAMA Number:

303-045-000

303-045-000-038

Property Address: 70 HIGHBANK RD

Mailing Address: DUGGAN KATHLEEN P DUGGAN DORIS

70 HIGHBANK RD FRANKLIN, MA 02038

Parcel Number: **CAMA Number:**

303-045-000

303-045-000-039

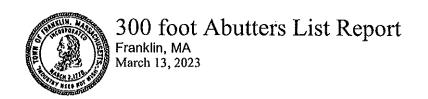
Property Address: 71 HIGHBANK RD

Mailing Address: COX PAMELA J TR COX LIVING TRUST

71 HIGHBANK RD

FRANKLIN, MA 02038





Parcel Number:

303-045-000

CAMA Number:

303-045-000-040

Property Address: 72 HIGHBANK RD

Parcel Number: CAMA Number:

303-045-000

303-045-000-041

Property Address: 73 HIGHBANK RD

Parcel Number:

303-045-000

CAMA Number:

303-045-000-042 Property Address: 74 HIGHBANK RD

Parcel Number: CAMA Number: 303-045-000

Property Address: 75 HIGHBANK RD

303-045-000-043

Parcel Number:

303-045-000

CAMA Number:

303-045-000-044

Property Address: 76 HIGHBANK RD

303-045-000

Parcel Number: CAMA Number:

303-045-000-045 Property Address: 77 HIGHBANK RD

Parcel Number: CAMA Number: 303-045-000 303-045-000-046

Property Address: 78 HIGHBANK RD

Parcel Number: CAMA Number:

303-045-000 303-045-000-047

Property Address: 79 HIGHBANK RD

Parcel Number: CAMA Number:

303-045-000 303-045-000-048

Property Address: 80 HIGHBANK RD

Parcel Number: CAMA Number:

303-045-000 303-045-000-049

Property Address: 81 HIGHBANK RD

Mailing Address: HOFFMAN SAMUEL HOFFMAN JACLYN

72 HIGHBANK RD

FRANKLIN, MA 02038

Mailing Address: HAMMER KARILYN E TR KARILYN

HAMMER REVOCABLE TRUST

73 HIGHBANK RD FRANKLIN, MA 02038

Mailing Address: JONES IRENE S, TR WEST STREET

REALTY

74 HIGHBANK RD FRANKLIN, MA 02038

Mailing Address:

MAURO EUGENIO M MAURO PAOLA S

75 HIGHBANK RD FRANKLIN, MA 02038

Mailing Address: AUCOIN MICHELLE C 76 HIGHBANK RD FRANKLIN, MA 02038

Mailing Address: VROMAN TODD E TR VROMAN FAMILY

IRREVOC TRUST 80 MIDDLE ROAD

SOUTHBOROUGH, MA 01772-1512

Mailing Address:

MCELMAN RONALD G& ELIZABETH L

TRS MCELMAN LIVING TRUST

78 HIGHBANK RD FRANKLIN, MA 02038

Mailing Address: MACPHEE RONALD F

79 HIGHBANK RD FRANKLIN, MA 02038

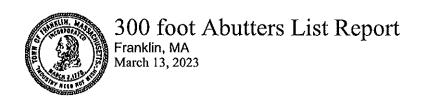
Mailing Address: ARMINIO EDWARD M ARMINIO LINDA M

80 HIGHBANK RD FRANKLIN, MA 02038

Mailing Address: DOHERTY GENEVA C TR GENEVA C

DOHERTY REVO TR 81 HIGHBANK RD FRANKLIN, MA 02038





Parcel Number: 303-045-000 CAMA Number: 303-045-000-050

Property Address: 82 HIGHBANK RD

Mailing Address: COMERCI CAROL A

82 HIGHBANK RD FRANKLIN, MA 02038

Parcel Number:

303-045-000

303-045-000-051

CAMA Number: Property Address: 83 HIGHBANK RD Mailing Address: BOYD JOAN C TR JOAN C BOYD REV

TRUST

83 HIGHBANK RD FRANKLIN, MA 02038

Parcel Number: CAMA Number: 303-045-000 303-045-000-052

Property Address: 84 HIGHBANK RD

Mailing Address: MULLEN JOY S

84 HIGHBANK RD FRANKLIN, MA 02038

Parcel Number:

303-045-000

CAMA Number: 303-045-000-053 Property Address: 85 HIGHBANK RD Mailing Address: OPEN 18 LLC

18 OPEN SPACE DRIVE SANDWICH, MA 02563

Parcel Number: CAMA Number: 303-045-000 303-045-000-054

Property Address: 86 HIGHBANK RD

Mailing Address: ENGSTROM SHELLY EAGER TR

ENGSTROM REALTY TRUST

86 HIGHBANK RD FRANKLIN, MA 02038

Parcel Number:

303-045-000

303-045-000-055 CAMA Number:

Property Address: 87 HIGHBANK RD

Mailing Address: ALLISON IRENE H & SCOTT W TRS

ALLISON FAMILY REALTY TRUST

87 HIGHBANK RD FRANKLIN, MA 02038

Parcel Number:

303-045-000

CAMA Number: 303-045-000-056 Property Address: 88 HIGHBANK RD

Mailing Address: MACKENZIE JAMES D

88 HIGHBANK RD FRANKLIN, MA 02038

Parcel Number:

303-045-000

CAMA Number: 303-045-000-057 Property Address: 89 HIGHBANK RD

Mailing Address: PEDERSEN JOYCE ANN TR PEDERSEN

REALTY TRUST 89 HIGHBANK RD FRANKLIN, MA 02038

Parcel Number:

303-045-000

CAMA Number:

303-045-000-058 Property Address: 90 HIGHBANK RD

Mailing Address: LANNON JEFFREY W LANNON LAUREN

90 HIGHBANK RD FRANKLIN, MA 02038

Parcel Number:

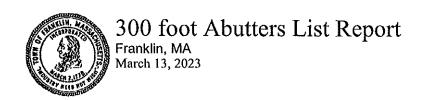
303-045-000

CAMA Number: 303-045-000-059 Property Address: 91 HIGHBANK RD

Mailing Address: SUN HUA YUNG SUN PING ZHI

91 HIGHBANK RD FRANKLIN, MA 02038





Parcel Number:

303-045-000

CAMA Number:

303-045-000-060

Property Address: 92 HIGHBANK RD

Mailing Address: WOOD JUDITH

6 BLANCHARD ST

FOXBORO, MA 02035

Parcel Number:

303-045-000

CAMA Number: Property Address: 93 HIGHBANK RD

303-045-000-061

Mailing Address: CLEMENT MARK I DELEKTA CHERYL A

93 HIGHBANK RD

FRANKLIN, MA 02038

Parcel Number: CAMA Number: 303-045-000 303-045-000-062

Mailing Address: QUINN JR JOHN R QUINN, MARGARET

HELEN WHEELER, EILEEN

94 HIGHBANK RD FRANKLIN, MA 02038

Parcel Number:

CAMA Number:

303-045-000

Property Address: 94 HIGHBANK RD

303-045-000-063 Property Address: 95 HIGHBANK RD

Mailing Address: SPINIELLO CHRISTINA M TR SPINIELLO

REALTY TRUST 95 HIGHBANK RD FRANKLIN, MA 02038

Parcel Number:

CAMA Number:

303-045-000

303-045-000-064

Property Address: 96 HIGHBANK RD

Mailing Address: FARETRA ROBERT & CHRISTINE TRS

FARETRA FAMILY NOMINEE TRUST

96 HIGHBANK RD FRANKLIN, MA 02038

Parcel Number:

303-045-000

CAMA Number: Property Address: 97 HIGHBANK RD

303-045-000-065

Mailing Address: REDWINE JOHN REDWINE JULIE

97 HIGHBANK RD FRANKLIN, MA 02038

Parcel Number:

CAMA Number: Property Address: 98 HIGHBANK RD

303-045-000

303-045-000-066

Mailing Address: MALEY CYNTHIA

98 HIGHBANK RD FRANKLIN, MA 02038

Parcel Number:

303-045-000

CAMA Number:

303-045-000-067 Property Address: 99 HIGHBANK RD

Mailing Address: DIGIOIA THOMAS TR THOMAS DIGIOIA

TRUST

99 HIGHBANK RD FRANKLIN, MA 02038

Parcel Number: CAMA Number: 303-045-000

Property Address: 100 HIGHBANK RD

303-045-000-068

Mailing Address: CHAFFEE MARY V TR MARY V CHAFFEE

REVOCABLE TRUST 100 HIGHBANK ROAD FRANKLIN, MA 02038

Parcel Number: CAMA Number:

303-045-000 303-045-000-069

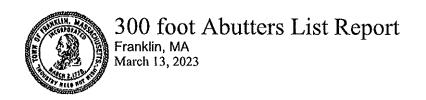
Property Address: 57 BAYBERRY CMN

Mailing Address: VARSANI SPARSH JIGNESHBHAI

VARSANI VARSHA

57 BAYBERRY COMMON FRANKLIN, MA 02038





Parcel Number: CAMA Number: 303-045-000

303-045-000-070

Property Address: 58 BAYBERRY CMN

Mailing Address: SULLIVAN BERNARD & REGINA TRS

SULLIVAN LEGACY TR BERNIE &

REGINA

58 BAYBERRY COMMON FRANKLIN, MA 02038

Parcel Number:

303-045-000

CAMA Number:

303-045-000-071 Property Address: 59 BAYBERRY CMN

Mailing Address: REILLY JOANNE G

59 BAYBERRY COMMON FRANKLIN, MA 02038

Parcel Number:

303-045-000

CAMA Number:

303-045-000-072

Property Address: 60 BAYBERRY CMN

Mailing Address: KOKE RYAN KOKE STEPHANIE

60 BAYBERRY CMN FRANKLIN, MA 02038

Parcel Number:

303-045-000

CAMA Number: 303-045-000-073

Property Address: 61 BAYBERRY CMN

Mailing Address: MCCARTHY ELAINE TR THE ELAINE

MCCARTHY REVOC TRST KEPPLE,

JOHN S TR

61 BAYBERRY COMMON FRANKLIN, MA 02038

Parcel Number:

303-045-000

CAMA Number: 303-045-000-074 Property Address: 62 BAYBERRY CMN

Mailing Address: BOBLAK FRANK J BOBLAK JOANNE

62 BAYBERRY COMMON FRANKLIN, MA 02038

Parcel Number:

303-045-000

CAMA Number: 303-045-000-075

Property Address: 63 BAYBERRY CMN

Mailing Address: MORGANELLI MATTHEW

63 BAYBERRY COMMON FRANKLIN, MA 02038

Parcel Number:

303-045-000

CAMA Number: 303-045-000-076 Property Address: 64 BAYBERRY CMN

Mailing Address: CLAUSER RICHARD J & EILEEN TRS

CLAUSER FAMILY TRUST **64 BAYBERRY COMMON** FRANKLIN, MA 02038

Parcel Number:

303-045-000

CAMA Number:

303-045-000-077 Property Address: 65 BAYBERRY CMN Mailing Address: BURNS PAUL

65 BAYBERRY COMMON FRANKLIN, MA 02038

Parcel Number:

303-045-000

CAMA Number: Property Address: 66 BAYBERRY CMN

303-045-000-078

Mailing Address: MCELMAN RONALD WILLIAM MCELMAN

KRISTINE R

66 BAYBERRY COMMON FRANKLIN, MA 02038

Parcel Number:

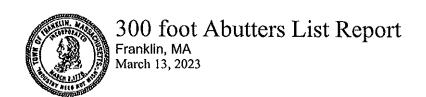
303-045-000

CAMA Number: 303-045-000-079 Property Address: 67 BAYBERRY CMN

Mailing Address: BOLUCH STEPHEN FLETCHER CAROL

67 BAYBERRY COMMON FRANKLIN, MA 02038





Parcel Number:

303-045-000

CAMA Number:

303-045-000-080

Property Address: 68 BAYBERRY CMN

Mailing Address: HICKOX LYNNE G TR LYNNE G. HICKOX

REVO TR

68 BAYBERRY COMMON FRANKLIN, MA 02038

Parcel Number:

303-045-000

CAMA Number:

303-045-000-081

Property Address: 9 SPRUCE POND RD

Mailing Address: GILBERT MICHAEL K JOHNSTON SARAH

9 SPRUCE POND RD FRANKLIN, MA 02038

Parcel Number: CAMA Number: 303-045-000

Property Address: 10 SPRUCE POND RD

303-045-000-082

Mailing Address: BERGER EDWARD H BERGER NANCY D

10 SPRUCE POND RD FRANKLIN, MA 02038

Parcel Number: CAMA Number:

303-045-000

303-045-000-083

Property Address: 11 SPRUCE POND RD

Mailing Address: SHAW KAREN A TR KAREN A SHAW

LIVING TRUST

11 SPRUCE POND RD FRANKLIN, MA 02038

Parcel Number:

303-045-000

CAMA Number:

303-045-000-084

Property Address: 12 SPRUCE POND RD

Mailing Address: CORMIER FRANCIS J TR FRANCIS

CORMIER FAMILY TRUST 12 SPRUCE POND RD FRANKLIN, MA 02038

Parcel Number:

303-045-000

CAMA Number:

303-045-000-085

Property Address: 13 SPRUCE POND RD

Mailing Address: LANGLEY PAUL G

13 SPRUCE POND RD FRANKLIN, MA 02038

Parcel Number:

303-045-000

CAMA Number:

303-045-000-086

Property Address: 14 SPRUCE POND RD

Mailing Address: WHITON MARY JANE G

14 SPRUCE POND RD FRANKLIN, MA 02038

Parcel Number:

303-045-000

CAMA Number:

303-045-000-087

Property Address: 15 SPRUCE POND RD

Mailing Address: RIVERA DENISE A

15 SPRUCE POND

FRANKLIN, MA 02038

Parcel Number: CAMA Number: 303-045-000

303-045-000-088

Property Address: 16 SPRUCE POND RD

Mailing Address: BISCAIA CATARINA R TRS CATARINA R

BISCIA REV TR

16 SPRUCE POND RD FRANKLIN, MA 02038

Parcel Number:

303-045-000

CAMA Number:

303-045-000-089

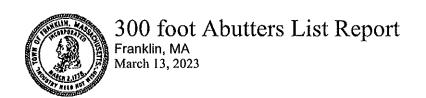
Property Address: 17 SPRUCE POND RD

Mailing Address: DENGOS ANDREW F JR DENGOS

KATHY L

17 SPRUCE POND RD FRANKLIN, MA 02038





CAMA Number:

Parcel Number: 303-045-000 Mailing Address: LIPOVSKY ALEX LIPOVSKY JENNIFER

CAMA Number: 303-045-000-090 18 SPRUCE POND RD Property Address: 18 SPRUCE POND RD

FRANKLIN, MA 02038

303-045-000 Mailing Address: COLEMAN PAUL CAFFERKY BRIAN Parcel Number:

303-045-000-091 19 SPRUCE POND RD Property Address: 19 SPRUCE POND RD

FRANKLIN, MA 02038

Parcel Number: 303-045-000 Mailing Address: KELLEY SUSAN R

303-045-000-092 CAMA Number: 20 SPRUCE POND RD Property Address: 20 SPRUCE POND RD FRANKLIN, MA 02038

Parcel Number: 303-045-000 Mailing Address: MANNING BARBARA L TR FRANCIS &

CAMA Number: 303-045-000-093 BARBARA FAMILY IRREV Property Address: 21 SPRUCE POND RD 21 SPRUCE POND RD FRANKLIN, MA 02038

Parcel Number: 303-045-000 Mailing Address: DELEON NIURKA E CAMA Number: 303-045-000-094 22 SPRUCE POND RD

Property Address: 22 SPRUCE POND RD FRANKLIN, MA 02038

Parcel Number: 303-045-000 Mailing Address: PADULA DIANE M

CAMA Number: 303-045-000-095 23 SPRUCE POND RD FRANKLIN, MA 02038 Property Address: 23 SPRUCE POND RD

Mailing Address: BLAINE VALERIE I L/E BLAINE LOUIS P Parcel Number: 303-045-000

CAMA Number: 303-045-000-096 24 SPRUCE POND RD

Property Address: 24 SPRUCE POND RD FRANKLIN, MA 02038

Parcel Number: 303-045-000 Mailing Address: NARDONE MARILYN

25 SPRUCE POND RD CAMA Number: 303-045-000-097 Property Address: 25 SPRUCE POND RD FRANKLIN, MA 02038

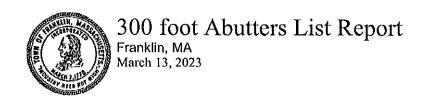
Parcel Number: 303-045-000 Mailing Address: MCNAMARA EDWARD P & DEBRA L 26

SPRUCE POND RD REALTY TRUST CAMA Number: 303-045-000-098

26 SPRUCE POND RD Property Address: 26 SPRUCE POND RD FRANKLIN, MA 02038

Mailing Address: MCVANE MARILYN F Parcel Number: 303-045-000

303-045-000-099 27 SPRUCE POND RD CAMA Number: Property Address: 27 SPRUCE POND RD FRANKLIN, MA 02038



Parcel Number:

303-045-000

CAMA Number:

303-045-000-100 Property Address: 28 SPRUCE POND RD

Mailing Address: MACKLIN KENNETH P

28 SPRUCE POND RD FRANKLIN, MA 02038

Abutters:

Parcel Number:

297-050-000

CAMA Number:

297-050-000-000

Property Address: 235 WACHUSETT ST

Parcel Number:

303-023-000

CAMA Number: Property Address: 303-023-000-000

326 KING ST

Parcel Number:

303-024-000

CAMA Number: Property Address: 2 LOCKEWOOD DR

303-024-000-000

Parcel Number:

303-025-000

CAMA Number:

303-025-000-000

Property Address: 4 LOCKEWOOD DR

Parcel Number: 303-026-000

CAMA Number: 303-026-000-000

Property Address: 6 LOCKEWOOD DR

Parcel Number:

303-027-000 **CAMA Number:** 303-027-000-000

Property Address: 8 LOCKEWOOD DR

Parcel Number:

303-028-000

CAMA Number:

303-028-000-000

Property Address: 10 LOCKEWOOD DR

Parcel Number: .

303-029-000

CAMA Number:

303-029-000-000

Property Address:

12 LOCKEWOOD DR

Parcel Number:

303-034-000

CAMA Number: Property Address:

303-034-000-000 14 LOCKEWOOD DR

Parcel Number:

303-035-000

CAMA Number: Property Address: 16 LOCKEWOOD DR

303-035-000-000

Mailing Address: FRANKLIN TOWN OF GERALD M

PARMENTER ELEMENTARY 355 EAST CENTRAL STREET

FRANKLIN, MA 02038

Mailing Address: LACOURSE DONALD R LACOURSE

PATRICIA

326 KING ST

FRANKLIN, MA 02038

Mailing Address: WILLIAMS PAULINE R

2 LOCKEWOOD DR

FRANKLIN, MA 02038

Mailing Address: BARTEK MARA TRAVERS MATTHEW R

4 LOCKEWOOD DR FRANKLIN, MA 02038

Mailing Address: BEAUREGARD KELLY ANN GULLA

CHRISTOPHER STEPHEN 6 LOCKEWOOD DR FRANKLIN, MA 02038

Mailing Address: KHUC TAM H KHUC XUAN HA

8 LOCKEWOOD DRIVE FRANKLIN, MA 02038

Mailing Address: COLON YASMANI ESPECIAL LUCIANA

ALVES

10 LOCKEWOOD DR FRANKLIN, MA 02038

Mailing Address: HOULIHAN PETER J HOULIHAN

MICHELLE M

12 LOCKEWOOD DR FRANKLIN, MA 02038

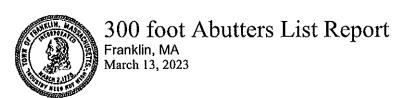
Mailing Address: GATEWOOD STEPHEN T JR

GATEWOOD KELLY A 14 LOCKEWOOD DR FRANKLIN, MA 02038

Mailing Address: SENTURK JAMES SENTURK BRIDGET

16 LOCKEWOOD DR

FRANKLIN, MA 02038



303-037-000-000

Property Address: 11 LOCKEWOOD DR

CAMA Number:

Parcel Number: 303-036-000 Mailing Address: FRASCA ROBERT J III FRASCA JILLIAN **CAMA Number:**

303-036-000-000 Property Address: 13 LOCKEWOOD DR

13 LOCKEWOOD DR FRANKLIN, MA 02038

Parcel Number: 303-037-000 SHOVAK DANIEL PULIE MATTHEW Mailing Address:

11 LOCKEWOOD DR FRANKLIN, MA 02038

Parcel Number: MOLL GREGORY A MOLL SUSAN D 303-038-000 Mailing Address:

9 LOCKEWOOD DR **CAMA Number:** 303-038-000-000 Property Address: 9 LOCKEWOOD DR FRANKLIN, MA 02038

Mailing Address: FRANKLIN TOWN OF Parcel Number: 303-039-000

355 EAST CENTRAL STREET CAMA Number: 303-039-000-000

FRANKLIN, MA 02038 Property Address: 7 LOCKEWOOD DR

Mailing Address: ZUB GEOFFREY S Parcel Number: 303-039-001

CAMA Number: 303-039-001-000 356 KING ST

FRANKLIN, MA 02038 Property Address: LOCKEWOOD DR

Mailing Address: FRANKLIN TOWN OF Parcel Number: 303-039-002

355 EAST CENTRAL STREET CAMA Number: 303-039-002-000

FRANKLIN, MA 02038 Property Address: LOCKEWOOD DR

Mailing Address: ZUB GEOFFREY S Parcel Number: 303-040-000

356 KING ST CAMA Number: 303-040-000-000 FRANKLIN, MA 02038 Property Address: 356 KING ST

MARGUERITE MARGARET, TR Parcel Number: 303-041-000 Mailing Address: 303-041-000-000 PO BOX 1990 CAMA Number:

370 KING ST N FALMOUTH, MA 02556 Property Address:

Parcel Number: MARGUERITE MARGARET, TR 303-042-000 Mailing Address:

MARGUERITE FAMILY TRUST **CAMA Number:** 303-042-000-000 PO BOX 1990 Property Address: 380 KING ST

N FALMOUTH, MA 02556

MARGUERITE MARGARET, TR C/O Parcel Number: 303-043-000 Mailing Address:

BEAU GRASSIA- KING ST CAFE **CAMA Number:** 303-043-000-000

Property Address: 390 KING ST 390 KING ST FRANKLIN, MA 02038

DECOY INC Mailing Address: Parcel Number: 303-044-000

PO BOX 1990 **CAMA Number:** 303-044-000-000

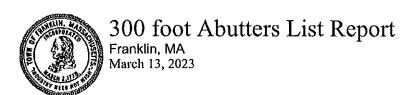
N FALMOUTH, MA 02556 Property Address: 400 KING ST

Mailing Address: SPRUCE POND VILLAGE C/O LANGLEY Parcel Number: 303-045-000

CAMA Number: 303-045-000-000 PAUL G

13 SPRUCE POND RD Property Address: 1-4 SPRUCE POND RD FRANKLIN, MA 02038





Parcel Number: 303-045-000 **CAMA Number:** 303-045-000-001 Property Address: 1 SPRUCE POND RD Mailing Address: RUSCETTI ROBERT E 1 SPRUCE POND RD

FRANKLIN, MA 02038

Parcel Number: **CAMA Number:**

Property Address:

303-045-000 303-045-000-002 Mailing Address: KASPER KAZMIER J

PO BOX 81

BELLINGHAM, MA 02019

Parcel Number:

303-045-000

Mailing Address: FEGAN MICHAEL J

3 SPRUCE POND RD FRANKLIN, MA 02038

CAMA Number:

303-045-000-003 Property Address: 3 SPRUCE POND RD

2 SPRUCE POND RD

Mailing Address:

KELSO WILLIAM F WILLIAM&JUNE

Parcel Number: 303-045-000 **CAMA Number:** 303-045-000-004 Property Address: 4 SPRUCE POND RD

KELSO REVOC TRUST

4 SPRUCE POND RD FRANKLIN, MA 02038

Parcel Number: **CAMA Number:**

303-045-000 303-045-000-005 Property Address: 5 SPRUCE POND RD Mailing Address: LONGO KELLY

5 SPRUCE POND RD FRANKLIN, MA 02038

Parcel Number: **CAMA Number:** 303-045-000

303-045-000-006

Mailing Address: CURTIS HOLLIS WAYNE CURTIS

PAMELA J

6 SPRUCE POND RD FRANKLIN, MA 02038

Parcel Number: **CAMA Number:** 303-045-000

303-045-000-007 Property Address: 7 SPRUCE POND RD

Property Address: 8 SPRUCE POND RD

Property Address: 6 SPRUCE POND RD

Mailing Address:

LANK ANNE C TR LANK REVOCABLE

TRUST

7 SPRUCE POND RD FRANKLIN, MA 02038

Parcel Number: **CAMA Number:**

303-045-000

303-045-000-008

Mailing Address: RUTKOWSKI RONALD A RUTKOWSKI

PHYLLIS A

8 SPRUCE POND RD FRANKLIN, MA 02038

Parcel Number: **CAMA Number:**

303-045-000

303-045-000-009

Property Address: 29 QUINCE ISLAND RD

Mailing Address:

CLORAN MARTHA TR THE MARTHA

CLORAN LIVING TRUST 29 QUINCE ISLAND RD FRANKLIN, MA 02038

Parcel Number: **CAMA Number:** 303-045-000

303-045-000-010

Property Address: 30 QUINCE ISLAND RD Mailing Address:

HANSEN SHANNON M TR SHANNON M

HANSEN LIVING TR 30 QUINCE ISLAND RD FRANKLIN, MA 02038

Parcel Number: **CAMA Number:** 303-045-000 303-045-000-011

Property Address: 31 QUINCE ISLAND RD

Mailing Address: EBEL JENNIFER S 31 QUINCE ISLAND RD

FRANKLIN, MA 02038

Parcel Number: CAMA Number:

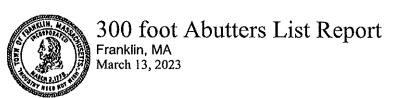
303-045-000

303-045-000-012 Property Address: 32 QUINCE ISLAND RD

Mailing Address: ZAHORSKY JOHN, TR JOHN R ZAHORSKY REVOCABLE TR

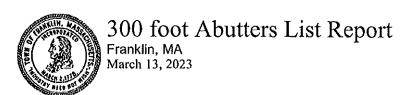
> 32 QUINCE ISLAND RD FRANKLIN, MA 02038





Parcel Number: 303-045-000 Mailing Address: DALTON KAREN E DALTON MICHAEL J CAMA Number: 303-045-000-013 33 QUINCE LANDING Property Address: 33 QUINCE LNDG FRANKLIN, MA 02038 Parcel Number: 303-045-000 Mailing Address: BARADARAN KATHLEEN CAMA Number: 303-045-000-014 34 QUINCE LANDING Property Address: 34 QUINCE LNDG FRANKLIN, MA 02038 Parcel Number: 303-045-000 NUGENT PATRICK J NUGENT DONNA K Mailing Address: CAMA Number: 303-045-000-015 35 QUINCE LANDING Property Address: 35 QUINCE LNDG FRANKLIN, MA 02038 Parcel Number: 303-045-000 Mailing Address: DUBOWSKI KAREN M CAMA Number: 303-045-000-016 36 QUINCE LANDING Property Address: 36 QUINCE LNDG FRANKLIN, MA 02038 Parcel Number: 303-045-000 Mailing Address: **BATES MARGARET E & GARY TRS** 303-045-000-017 CAMA Number: GARY AND MARGARET BATES L TR Property Address: 37 QUINCE LNDG 37 QUINCE LANDING FRANKLIN, MA 02038 Parcel Number: 303-045-000 KRAVATAS MAUREEN T TR MAUREEN T Mailing Address: **CAMA Number:** 303-045-000-018 KRAVATAS REVOC TRUST Property Address: 38 QUINCE LNDG 38 QUINCE LANDING FRANKLIN, MA 02038 Parcel Number: DOUGHERTY BRIAN J DOUGHERTY 303-045-000 Mailing Address: **CAMA Number:** LYNN M 303-045-000-019 Property Address: 39 QUINCE LNDG 39 QUINCE LANDING FRANKLIN, MA 02038 SPINNEY SHIRLEY A TR SPINNEY Parcel Number: 303-045-000 Mailing Address: **CAMA Number:** 303-045-000-020 **REALTY TRUST** Property Address: 40 QUINCE LNDG 40 QUINCE LANDING FRANKLIN, MA 02038 Parcel Number: 303-045-000 PALMER SANDRA K Mailing Address: **CAMA Number:** 303-045-000-021 41 QUINCE LANDING Property Address: 41 QUINCE LNDG FRANKLIN, MA 02038 Parcel Number: 303-045-000 Mailing Address: SCHNITZER JAMIE I SCHNITZER **CAMA Number:** 303-045-000-022 REALTY TRUST Property Address: 42 QUINCE LNDG **42 QUINCE LANDING** FRANKLIN, MA 02038 Parcel Number: 303-045-000 WEBSTER LORI ANN Mailing Address: **CAMA Number:** 303-045-000-023 43 QUINCE LANDING Property Address: 43 QUINCE LNDG FRANKLIN, MA 02038 Parcel Number: 303-045-000 Mailing Address: KILROY NANCY J 303-045-000-024 **CAMA Number:** 44 QUINCE LANDING Property Address: 44 QUINCE LNDG FRANKLIN, MA 02038





Parcel Number: CAMA Number: Property Address:	303-045-000 303-045-000-025 45 QUINCE LNDG	Mailing Address:	JOHANSEN WAYNE ELLIOT JOHANSEN NANCY CHRISTIE 45 QUINCE LANDING FRANKLIN, MA 02038
Parcel Number: CAMA Number: Property Address:	303-045-000 303-045-000-026 46 QUINCE LNDG	Mailing Address:	MCMANUS JR THOMAS E MCMANUS NATALIYA 46 QUINCE LANDING FRANKLIN, MA 02038
Parcel Number: CAMA Number: Property Address:	303-045-000 303-045-000-027 47 QUINCE LNDG	Mailing Address:	POTTER JOHN H & GAIL P POTTER REVOCABLE TRUST 47 QUINCE LANDING FRANKLIN, MA 02038
Parcel Number:	303-045-000	Mailing Address:	LEON KENNETH D LEON CATHERINE C
CAMA Number:	303-045-000-028		48 QUINCE LANDING
Property Address:	48 QUINCE LNDG		FRANKLIN, MA 02038
Parcel Number: CAMA Number: Property Address:	303-045-000 303-045-000-029 49 QUINCE LNDG	Mailing Address:	BERG PAULA A & ERIC A TRS PAULA A BERG LIFE TRUST 159 TEMI ROAD BELLINGHAM, MA 02019
Parcel Number:	303-045-000	Mailing Address:	OLSEN CHRISTINE A
CAMA Number:	303-045-000-030		50 QUINCE LANDING
Property Address:	50 QUINCE LNDG		FRANKLIN, MA 02038
Parcel Number:	303-045-000	Mailing Address:	KLEIN STEVEN KLEIN EDITH
CAMA Number:	303-045-000-031		51 QUINCE LANDING
Property Address:	51 QUINCE LNDG		FRANKLIN, MA 02038
Parcel Number:	303-045-000	Mailing Address:	NUNES JOHN NUNES MARY LEE
CAMA Number:	303-045-000-032		52 QUINCE LANDING
Property Address:	52 QUINCE LNDG		FRANKLIN, MA 02038
Parcel Number:	303-045-000	Mailing Address:	CASEY MICHAEL J CASEY KATHLEEN A
CAMA Number:	303-045-000-033		53 QUINCE LANDING
Property Address:	53 QUINCE LNDG		FRANKLIN, MA 02038
Parcel Number: CAMA Number: Property Address:	303-045-000 303-045-000-034 54 QUINCE LNDG	Mailing Address:	PENDLETON JOHN E & NANCY SHAW TRS 54 QUINCE LNDG REAL ESTATE TR 54 QUINCE LANDING FRANKLIN, MA 02038
Parcel Number:	303-045-000	Mailing Address:	BURR CHARLES H BURR NORMA L L/E
CAMA Number:	303-045-000-035		55 QUINCE LANDING
Property Address:	55 QUINCE LNDG		FRANKLIN, MA 02038
Parcel Number: CAMA Number: Property Address:	303-045-000 303-045-000-036 56 QUINCE LNDG	Mailing Address:	WICKER LYLE T & CAROL J TRS WICKER FAMILY 2015 REV TRUST 56 QUINCE LANDING FRANKLIN, MA 02038





Parcel Number: 303-045-000 Mailing Address: REEBENACKER HELEN
CAMA Number: 303-045-000-037 69 HIGHBANK DR
Property Address: 69 HIGHBANK RD FRANKLIN, MA 02038

Parcel Number: 303-045-000 Mailing Address: DUGGAN KATHLEEN P DUGGAN DORIS

CAMA Number: 303-045-000-038 A
Property Address: 70 HIGHBANK RD 70 HIGHBANK RD
FRANKLIN, MA 02038

Parcel Number: 303-045-000 Mailing Address: COX PAMELA J TR COX LIVING TRUST

CAMA Number: 303-045-000-039 71 HIGHBANK RD
Property Address: 71 HIGHBANK RD FRANKLIN, MA 02038

Parcel Number: 303-045-000 Mailing Address: HOFFMAN SAMUEL HOFFMAN JACLYN 72 HIGHBANK RD

Property Address: 72 HIGHBANK RD FRANKLIN, MA 02038

Parcel Number: 303-045-000 Mailing Address: HAMMER KARILYN E TR KARILYN

CAMA Number: 303-045-000-041 HAMMER REVOCABLE TRUST
Property Address: 73 HIGHBANK RD 73 HIGHBANK RD
FRANKLIN, MA 02038

Parcel Number: 303-045-000 Mailing Address: JONES IRENE S, TR WEST STREET

CAMA Number: 303-045-000-042 REALTY
Property Address: 74 HIGHBANK RD 74 HIGHBANK RD
FRANKLIN, MA 02038

Parcel Number: 303-045-000 Mailing Address: MAURO EUGENIO M MAURO PAOLA S

CAMA Number: 303-045-000-043 75 HIGHBANK RD
Property Address: 75 HIGHBANK RD FRANKLIN, MA 02038

Parcel Number: 303-045-000 Mailing Address: AUCOIN MICHELLE C

CAMA Number: 303-045-000-044 76 HIGHBANK RD Property Address: 76 HIGHBANK RD FRANKLIN, MA 02038

Parcel Number: 303-045-000 Mailing Address: VROMAN TODD E TR VROMAN FAMILY

CAMA Number: 303-045-000-045 IRREVOC TRUST
Property Address: 77 HIGHBANK RD 80 MIDDLE ROAD

SOUTHBOROUGH, MA 01772-1512

Parcel Number: 303-045-000 Mailing Address: MCELMAN RONALD G& ELIZABETH L CAMA Number: 303-045-000-046 TRS MCELMAN LIVING TRUST

Property Address: 78 HIGHBANK RD 78 HIGHBANK RD FRANKLIN, MA 02038

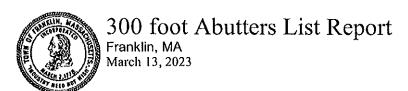
Parcel Number: 303-045-000 Mailing Address: MACPHEE RONALD F CAMA Number: 303-045-000-047 79 HIGHBANK RD

Property Address: 79 HIGHBANK RD FRANKLIN, MA 02038

Parcel Number: 303-045-000 Mailing Address: ARMINIO EDWARD M ARMINIO LINDA M

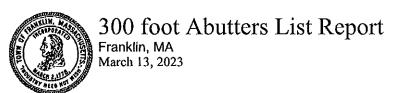
CAMA Number: 303-045-000-048 80 HIGHBANK RD Property Address: 80 HIGHBANK RD FRANKLIN, MA 02038





Parcel Number: 303-045-000 Mailing Address: DOHERTY GENEVA C TR GENEVA C **CAMA Number:** 303-045-000-049 DOHERTY REVO TR Property Address: 81 HIGHBANK RD 81 HIGHBANK RD FRANKLIN, MA 02038 Parcel Number: 303-045-000 Mailing Address: COMERCI CAROL A **CAMA Number:** 303-045-000-050 82 HIGHBANK RD Property Address: 82 HIGHBANK RD FRANKLIN, MA 02038 Parcel Number: 303-045-000 Mailing Address: BOYD JOAN C TR JOAN C BOYD REV CAMA Number: 303-045-000-051 **TRUST** Property Address: 83 HIGHBANK RD 83 HIGHBANK RD FRANKLIN, MA 02038 Parcel Number: 303-045-000 Mailing Address: MULLEN JOY S **CAMA Number:** 303-045-000-052 84 HIGHBANK RD Property Address: 84 HIGHBANK RD FRANKLIN, MA 02038 Parcel Number: 303-045-000 Mailing Address: OPEN 18 LLC **CAMA Number:** 303-045-000-053 18 OPEN SPACE DRIVE Property Address: 85 HIGHBANK RD SANDWICH, MA 02563 Parcel Number: 303-045-000 Mailing Address: ENGSTROM SHELLY EAGER TR **CAMA Number:** 303-045-000-054 **ENGSTROM REALTY TRUST** Property Address: 86 HIGHBANK RD **86 HIGHBANK RD** FRANKLIN, MA 02038 Parcel Number: 303-045-000 Mailing Address: ALLISON IRENE H & SCOTT W TRS **CAMA Number:** 303-045-000-055 ALLISON FAMILY REALTY TRUST Property Address: 87 HIGHBANK RD 87 HIGHBANK RD FRANKLIN, MA 02038 Parcel Number: 303-045-000 Mailing Address: MACKENZIE JAMES D **CAMA Number:** 303-045-000-056 88 HIGHBANK RD Property Address: 88 HIGHBANK RD FRANKLIN, MA 02038 Parcel Number: 303-045-000 Mailing Address: PEDERSEN JOYCE ANN TR PEDERSEN **CAMA Number:** 303-045-000-057 REALTY TRUST Property Address: 89 HIGHBANK RD 89 HIGHBANK RD FRANKLIN, MA 02038 Parcel Number: Mailing Address: LANNON JEFFREY W LANNON LAUREN 303-045-000 **CAMA Number:** 303-045-000-058 Property Address: 90 HIGHBANK RD 90 HIGHBANK RD FRANKLIN, MA 02038 Parcel Number: 303-045-000 Mailing Address: SUN HUA YUNG SUN PING ZHI **CAMA Number:** 303-045-000-059 91 HIGHBANK RD Property Address: 91 HIGHBANK RD FRANKLIN, MA 02038 Parcel Number: 303-045-000 Mailing Address: WOOD JUDITH CAMA Number: 303-045-000-060 6 BLANCHARD ST Property Address: 92 HIGHBANK RD FOXBORO, MA 02035





Parcel Number: 303-045-000 Mailing Address: CLEMENT MARK I DELEKTA CHERYL A **CAMA Number:** 303-045-000-061 93 HIGHBANK RD FRANKLIN, MA 02038 Property Address: 93 HIGHBANK RD Parcel Number: 303-045-000 QUINN JR JOHN R QUINN, MARGARET Mailing Address: **CAMA Number:** 303-045-000-062 HELEN WHEELER, EILEEN Property Address: 94 HIGHBANK RD 94 HIGHBANK RD FRANKLIN, MA 02038 SPINIELLO CHRISTINA M TR SPINIELLO Parcel Number: 303-045-000 Mailing Address: **CAMA Number:** 303-045-000-063 REALTY TRUST Property Address: 95 HIGHBANK RD 95 HIGHBANK RD FRANKLIN, MA 02038 Mailing Address: FARETRA ROBERT & CHRISTINE TRS Parcel Number: 303-045-000 CAMA Number: 303-045-000-064 **FARETRA FAMILY NOMINEE TRUST** Property Address: 96 HIGHBANK RD 96 HIGHBANK RD FRANKLIN, MA 02038 Parcel Number: Mailing Address: REDWINE JOHN REDWINE JULIE 303-045-000 CAMA Number: 97 HIGHBANK RD 303-045-000-065 FRANKLIN, MA 02038 Property Address: 97 HIGHBANK RD 303-045-000 Parcel Number: Mailing Address: MALEY CYNTHIA CAMA Number: 303-045-000-066 98 HIGHBANK RD Property Address: 98 HIGHBANK RD FRANKLIN, MA 02038 Parcel Number: Mailing Address: DIGIOIA THOMAS TR THOMAS DIGIOIA 303-045-000 CAMA Number: 303-045-000-067 TRUST Property Address: 99 HIGHBANK RD 99 HIGHBANK RD FRANKLIN, MA 02038 Mailing Address: CHAFFEE MARY V TR MARY V Parcel Number: 303-045-000 CHAFFEE REVOCABLE TRUST CAMA Number: 303-045-000-068 100 HIGHBANK ROAD Property Address: 100 HIGHBANK RD FRANKLIN, MA 02038 Parcel Number: 303-045-000 Mailing Address: VARSANI SPARSH JIGNESHBHAI CAMA Number: 303-045-000-069 VARSANI VARSHA **57 BAYBERRY COMMON** Property Address: 57 BAYBERRY CMN FRANKLIN, MA 02038 Parcel Number: 303-045-000 Mailing Address: **SULLIVAN BERNARD & REGINA TRS SULLIVAN LEGACY TR BERNIE &** CAMA Number: 303-045-000-070 Property Address: 58 BAYBERRY CMN REGINA 58 BAYBERRY COMMON FRANKLIN, MA 02038 Parcel Number: 303-045-000 Mailing Address: REILLY JOANNE G CAMA Number: 303-045-000-071 59 BAYBERRY COMMON FRANKLIN, MA 02038 Property Address: 59 BAYBERRY CMN



Mailing Address: KOKE RYAN KOKE STEPHANIE 60 BAYBERRY CMN

FRANKLIN, MA 02038

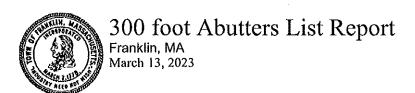
Parcel Number:

CAMA Number:

303-045-000

Property Address: 60 BAYBERRY CMN

303-045-000-072



Parcel Number: 303-045-000 CAMA Number: 303-045-000-073

Property Address: 61 BAYBERRY CMN

Mailing Address: MCCARTHY ELAINE TR THE ELAINE

MCCARTHY REVOC TRST KEPPLE,

JOHN S TR

61 BAYBERRY COMMON FRANKLIN, MA 02038

Parcel Number: CAMA Number:

303-045-000 303-045-000-074 Property Address: 62 BAYBERRY CMN Mailing Address:

BOBLAK FRANK J BOBLAK JOANNE

62 BAYBERRY COMMON FRANKLIN, MA 02038

Parcel Number: **CAMA Number:**

303-045-000 303-045-000-075 Property Address: 63 BAYBERRY CMN Mailing Address:

MORGANELLI MATTHEW **63 BAYBERRY COMMON**

FRANKLIN, MA 02038

Parcel Number: CAMA Number:

303-045-000 303-045-000-076 Property Address: 64 BAYBERRY CMN

Mailing Address: CLAUSER RICHARD J & EILEEN TRS

CLAUSER FAMILY TRUST 64 BAYBERRY COMMON FRANKLIN, MA 02038

Parcel Number: **CAMA Number:**

303-045-000 303-045-000-077 Property Address: 65 BAYBERRY CMN Mailing Address:

BURNS PAUL

65 BAYBERRY COMMON FRANKLIN, MA 02038

Parcel Number: **CAMA Number:**

303-045-000 303-045-000-078 Property Address: 66 BAYBERRY CMN

Mailing Address: MCELMAN RONALD WILLIAM MCELMAN

KRISTINE R

66 BAYBERRY COMMON FRANKLIN, MA 02038

Parcel Number:

CAMA Number:

303-045-000 303-045-000-079

Property Address: 67 BAYBERRY CMN

Mailing Address: BOLUCH STEPHEN FLETCHER CAROL

67 BAYBERRY COMMON FRANKLIN, MA 02038

Parcel Number: CAMA Number:

303-045-000 303-045-000-080 Property Address: 68 BAYBERRY CMN Mailing Address:

HICKOX LYNNE G TR LYNNE G. HICKOX

REVO TR

68 BAYBERRY COMMON FRANKLIN, MA 02038

Parcel Number: CAMA Number:

303-045-000 303-045-000-081 Property Address: 9 SPRUCE POND RD

Mailing Address:

GILBERT MICHAEL K JOHNSTON

SARAH J

9 SPRUCE POND RD FRANKLIN, MA 02038

Parcel Number: **CAMA Number:**

303-045-000

303-045-000-082 Property Address: 10 SPRUCE POND RD

Mailing Address: BERGER EDWARD H BERGER NANCY D

10 SPRUCE POND RD FRANKLIN, MA 02038

Parcel Number:

303-045-000 303-045-000-083

CAMA Number: Property Address: 11 SPRUCE POND RD Mailing Address:

SHAW KAREN A TR KAREN A SHAW

LIVING TRUST

11 SPRUCE POND RD FRANKLIN, MA 02038

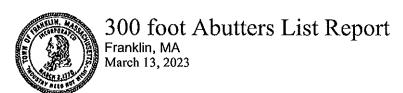
Parcel Number: **CAMA Number:** 303-045-000 303-045-000-084

Property Address: 12 SPRUCE POND RD

Mailing Address: CORMIER FRANCIS J TR FRANCIS

CORMIER FAMILY TRUST 12 SPRUCE POND RD FRANKLIN, MA 02038





Parcel Number: CAMA Number: 303-045-000

303-045-000-085

Property Address: 13 SPRUCE POND RD

Parcel Number: 303-045-000 **CAMA Number:** 303-045-000-086

Property Address: 14 SPRUCE POND RD

Parcel Number: 303-045-000 **CAMA Number:**

303-045-000-087

Property Address: 15 SPRUCE POND RD

Parcel Number:

303-045-000

CAMA Number: 303-045-000-088 Property Address: 16 SPRUCE POND RD

Parcel Number:

303-045-000

CAMA Number: 303-045-000-089

Property Address: 17 SPRUCE POND RD

Parcel Number:

303-045-000

CAMA Number: 303-045-000-090 Property Address: 18 SPRUCE POND RD

Parcel Number:

303-045-000 **CAMA Number:** 303-045-000-091

Property Address: 19 SPRUCE POND RD

Parcel Number:

303-045-000 CAMA Number: 303-045-000-092

Property Address: 20 SPRUCE POND RD

Parcel Number:

303-045-000

CAMA Number: 303-045-000-093 Property Address: 21 SPRUCE POND RD

Parcel Number:

303-045-000

CAMA Number: 303-045-000-094 Property Address: 22 SPRUCE POND RD

Parcel Number: 303-045-000 **CAMA Number:** 303-045-000-095

Property Address: 23 SPRUCE POND RD

Parcel Number:

303-045-000

CAMA Number: 303-045-000-096 Property Address: 24 SPRUCE POND RD Mailing Address: LANGLEY PAUL G

13 SPRUCE POND RD FRANKLIN, MA 02038

WHITON MARY JANE G Mailing Address:

> 14 SPRUCE POND RD FRANKLIN, MA 02038

Mailing Address: RIVERA DENISE A

15 SPRUCE POND FRANKLIN, MA 02038

Mailing Address: BISCAIA CATARINA R TRS CATARINA R

BISCIA REV TR

16 SPRUCE POND RD FRANKLIN, MA 02038

DENGOS ANDREW F JR DENGOS Mailing Address:

KATHY L

17 SPRUCE POND RD FRANKLIN, MA 02038

LIPOVSKY ALEX LIPOVSKY JENNIFER Mailing Address:

18 SPRUCE POND RD FRANKLIN, MA 02038

Mailing Address: COLEMAN PAUL CAFFERKY BRIAN

19 SPRUCE POND RD FRANKLIN, MA 02038

Mailing Address: KELLEY SUSAN R

> 20 SPRUCE POND RD FRANKLIN, MA 02038

Mailing Address: MANNING BARBARA L TR FRANCIS &

BARBARA FAMILY IRREV 21 SPRUCE POND RD FRANKLIN, MA 02038

Mailing Address: **DELEON NIURKA E**

22 SPRUCE POND RD FRANKLIN, MA 02038

Mailing Address: PADULA DIANE M

> 23 SPRUCE POND RD FRANKLIN, MA 02038

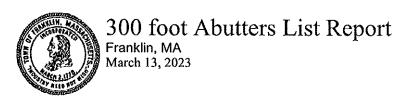
Mailing Address: BLAINE VALERIE I L/E BLAINE LOUIS P

24 SPRUCE POND RD FRANKLIN, MA 02038



and the same of th			
Parcel Number: CAMA Number: Property Address:	303-045-000 303-045-000-097 25 SPRUCE POND RD	Mailing Address:	NARDONE MARILYN 25 SPRUCE POND RD FRANKLIN, MA 02038
Parcel Number: CAMA Number: Property Address	303-045-000 303-045-000-098 26 SPRUCE POND RD	Mailing Address:	MCNAMARA EDWARD P & DEBRA L 26 SPRUCE POND RD REALTY TRUST 26 SPRUCE POND RD FRANKLIN, MA 02038
Parcel Number: CAMA Number: Property Address:	303-045-000 303-045-000-099 27 SPRUCE POND RD	Mailing Address:	MCVANE MARILYN F 27 SPRUCE POND RD FRANKLIN, MA 02038
Parcel Number: CAMA Number: Property Address:	303-045-000 303-045-000-100 28 SPRUCE POND RD	Mailing Address:	MACKLIN KENNETH P 28 SPRUCE POND RD FRANKLIN, MA 02038
Parcel Number: CAMA Number: Property Address	303-046-000 303-046-000-000 700 UNION ST	Mailing Address:	750 UNION ST LLC C/O ROGER KALDAWY 9 TRAILSIDE WAY NORFOLK, MA 02056
Parcel Number: CAMA Number: Property Address	303-047-000 303-047-000-000 UNION ST	Mailing Address:	750 UNION ST LLC C/O ROGER KALDAWY 9 TRAILSIDE WAY NORFOLK, MA 02056
Parcel Number: CAMA Number: Property Address	303-048-000 303-048-000-000 466 KING ST	Mailing Address:	HOTEL BUILDING CORPORATION ATTN: TAGE PO BOX 386 WESTON, MA 02493
Parcel Number: CAMA Number: Property Address	303-099-000 303-099-000-000 7 ODYSSEY LN	Mailing Address:	HEALY MAGGI S HEALY RICHARD J 7 ODYSSEY LN FRANKLIN, MA 02038
Parcel Number: CAMA Number: Property Address	303-100-000 303-100-000-000 5 ODYSSEY LN	Mailing Address:	SHUMWAY STUART D 5 ODYSSEY LN FRANKLIN, MA 02038
Parcel Number: CAMA Number: Property Address	303-106-000 303-106-000-000 407 KING ST	Mailing Address:	BARTLETT PAUL J & VICTORIA J TRS BARTLETT FAMILY REVOC TRUST 407 KING ST FRANKLIN, MA 02038
Parcel Number: CAMA Number: Property Address	303-107-000 303-107-000-000 405 KING ST	Mailing Address:	LAVALLEE RAYMOND R 405 KING ST FRANKLIN, MA 02038
Parcel Number: CAMA Number: Property Address	303-108-000 303-108-000-000 403 KING ST	Mailing Address:	GARDNER WILLIAM J TR WILLIAM J GARDNER FAM TRUST 403 KING ST FRANKLIN, MA 02038





Parcel Number: 303-109-000 Mailing Address: MORRISON PATRICIA

CAMA Number: 303-109-000-000 401 KING ST Property Address: 401 KING ST

FRANKLIN, MA 02038

Parcel Number: 314-001-000 Mailing Address: FAIRWEATHER DINA M

CAMA Number: 314-001-000-000 18 LOCKEWOOD DR Property Address: 18 LOCKEWOOD DR FRANKLIN, MA 02038

Parcel Number: 314-002-000 Mailing Address: CHELOTTI JASON CHELOTTI

CAMA Number: 314-002-000-000 KATHERINE L

Property Address: 19 LOCKEWOOD DR 19 LOCKEWOOD DR FRANKLIN, MA 02038

Parcel Number: 314-003-000 Mailing Address: DADDARIO JOHN L JR DADDARIO

CAMA Number: 314-003-000-000 CAROL M

Property Address: 17 LOCKEWOOD DR 17 LOCKEWOOD DR FRANKLIN, MA 02038

Parcel Number: 314-004-000 FUSI KEVIN M FUSI CHRISTIE N Mailing Address:

CAMA Number: 314-004-000-000 15 LOCKEWOOD DR Property Address: 15 LOCKEWOOD DR FRANKLIN, MA 02038

Parcel Number: 314-005-000 Mailing Address: 750 REALTY MEDICAL LLC C/O ROGER

CAMA Number: 314-005-000-000 **KALDAWY**

Property Address: 750 UNION ST 9 TRAILSIDE WAY NORFOLK, MA 02056

Parcel Number: 314-006-000 UNION HOMES CONDO ASSOC C/O Mailing Address:

CAMA Number: 314-006-000-000 CADORETTE AMBER M Property Address: 758 UNION ST 758 UNION ST UT 1A FRANKLIN, MA 02038

Parcel Number: 314-006-000 SANCHEZ ARYANY C Mailing Address: CAMA Number: 314-006-000-001 758 UNION ST UT 1A

Property Address: 758 UNION ST FRANKLIN, MA 02038

Parcel Number: 314-006-000 Mailing Address: NAMILE RAJESH

CAMA Number: 314-006-000-002 760 UNION ST

FRANKLIN, MA 02038 Property Address: 760 UNION ST

Parcel Number: 314-007-000 Mailing Address: UNION HOMES CONDO ASSOC C/O

CAMA Number: 314-007-000-000 VANLOAN DAVID& KIMBERLY

Property Address: 762 UNION ST 762 UNION ST FRANKLIN, MA 02038

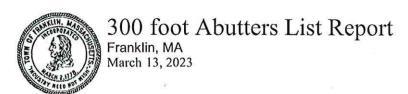
Parcel Number: 314-007-000 Mailing Address: VANLOAN DAVID VANLOAN KIMBERLY

CAMA Number: 314-007-000-001 762 UNION ST

Property Address: 762 UNION ST FRANKLIN, MA 02038

Parcel Number: 314-007-000 Mailing Address: MOURA RONILDA DORNELES

CAMA Number: 314-007-000-002 **764 UNION ST #2B** Property Address: 764 UNION ST FRANKLIN, MA 02038



Parcel Number: **CAMA Number:** 314-008-000

314-008-000-000

Property Address:

766 UNION ST

Mailing Address: MAGGIO MARK GALVIN MARYKATE

766 UNION ST

FRANKLIN, MA 02038

Parcel Number: **CAMA Number:** 314-009-000 314-009-000-000

Property Address: UNION ST

Mailing Address:

HILL DANIEL P

1004 WESTERN AVE DIXMONT, ME 04932-3416

Parcel Number: **CAMA Number:**

314-010-000 314-010-000-000

Property Address: UNION ST

Mailing Address:

FRANKLIN TOWN OF

355 EAST CENTRAL STREET

FRANKLIN, MA 02038

Parcel Number: CAMA Number:

314-013-000 314-013-000-000 Property Address: 759 UNION ST

Mailing Address:

PVG ONE LLC

164 WASHINGTON ST PLAINVILLE, MA 025762

Parcel Number: CAMA Number:

314-014-000 314-014-000-000 Property Address: 755 UNION ST

Mailing Address:

MILFORD WHITINSVILLE REG HOSP

DIRECTOR OF FISCAL SERVICES

14 PROSPECT ST MILFORD, MA 01757

Parcel Number: CAMA Number:

314-015-000

314-015-000-000 Property Address: 735 UNION ST

Mailing Address:

735 UNION FRANKLIN LLC JHM LLC

735 UNION ST

FRANKLIN, MA 02038

Parcel Number: CAMA Number:

314-016-000 314-016-000-000 Property Address: 725 UNION ST

Mailing Address:

4SQ FRANKLIN REALTY LLC

83 HARTWELL AVE LEXINGTON, MA 02421

Parcel Number: CAMA Number:

315-045-000 315-045-000-000

Property Address: 121 FALL LN

Mailing Address:

PATEL BHAVNABEN D PATEL

DINESHKUMAR A 121 FALL LANE FRANKLIN, MA 02038

Parcel Number: **CAMA Number:**

315-046-000 315-046-000-000 Property Address: 117 FALL LN

Mailing Address:

GAVRILLES PETER EVAN GAVRILLES

CHRISTINE VIRGINIA 117 FALL LANE FRANKLIN, MA 02038

Parcel Number: **CAMA Number:**

315-047-000 315-047-000-000 Property Address: 113 FALL LN

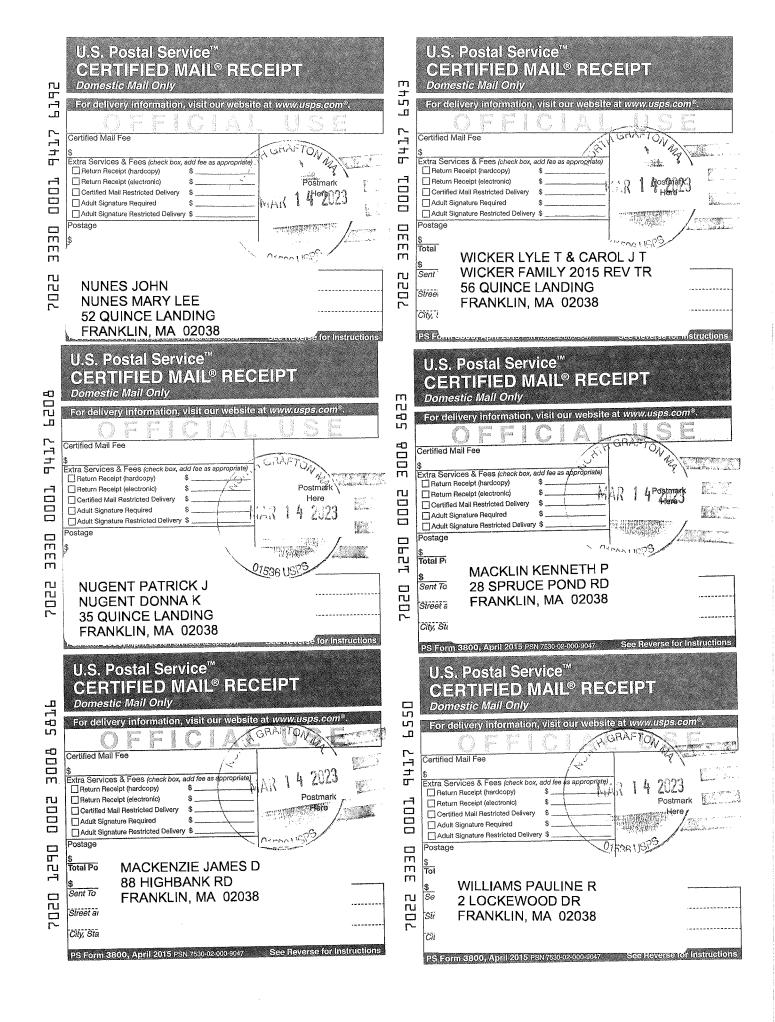
Mailing Address:

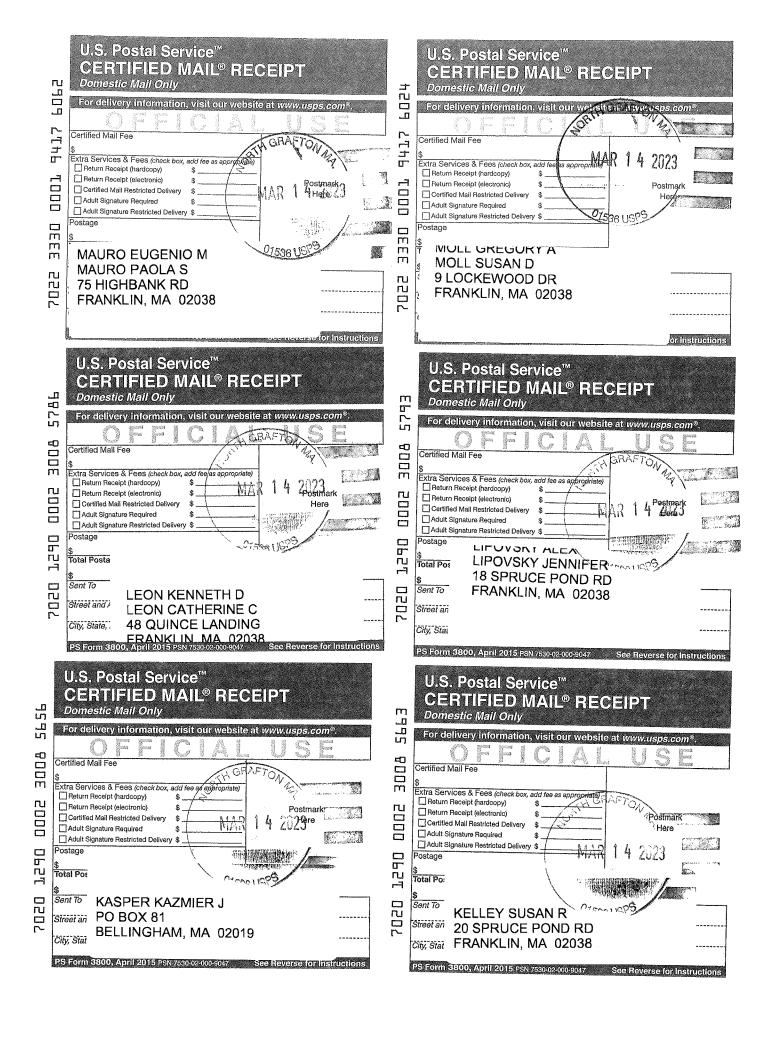
MAPLE KEVIN M MAPLE KIM M

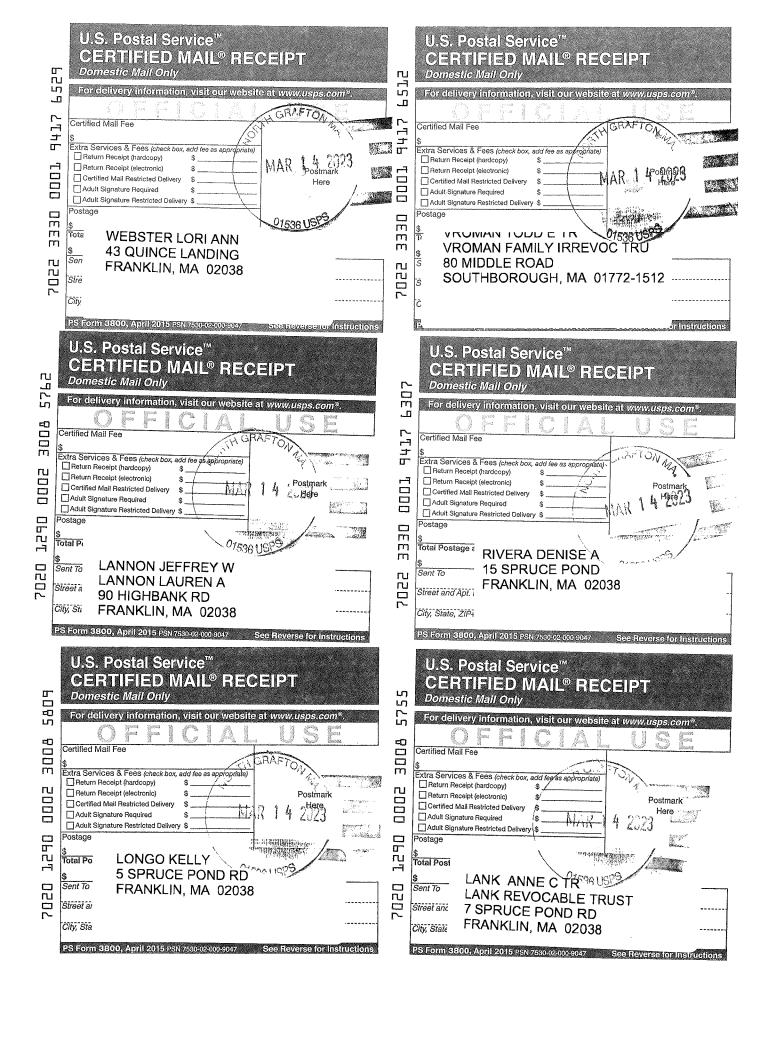
113 FALL LANE FRANKLIN, MA 02038

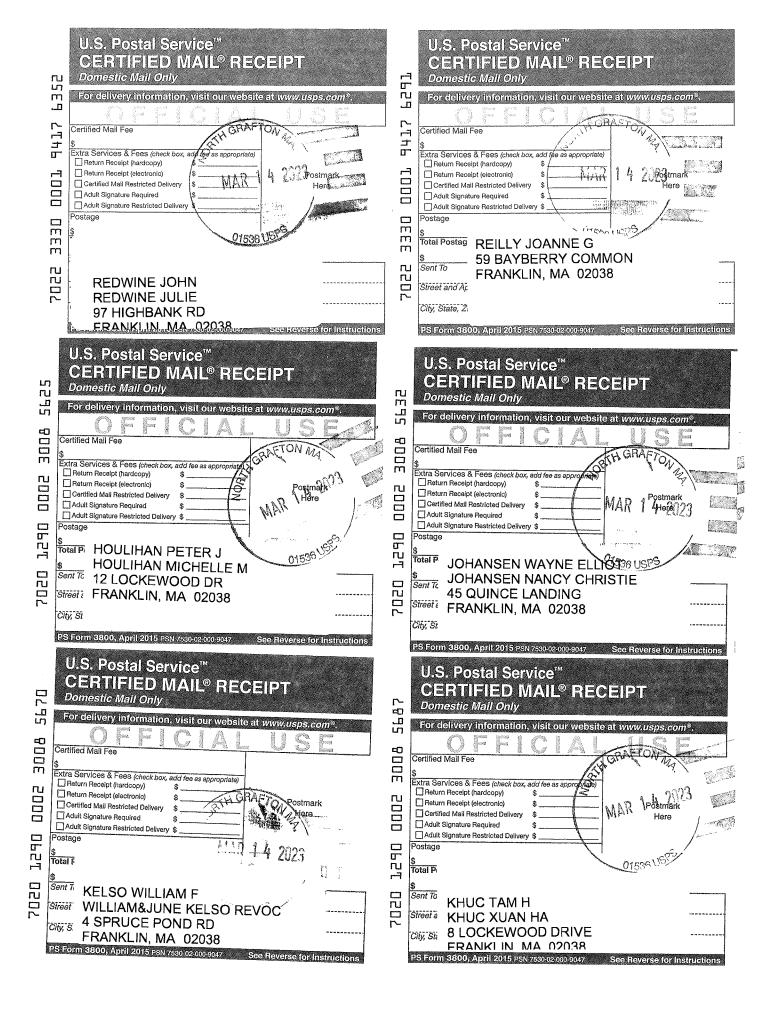
Devri MA Voyle, 3-13-2023

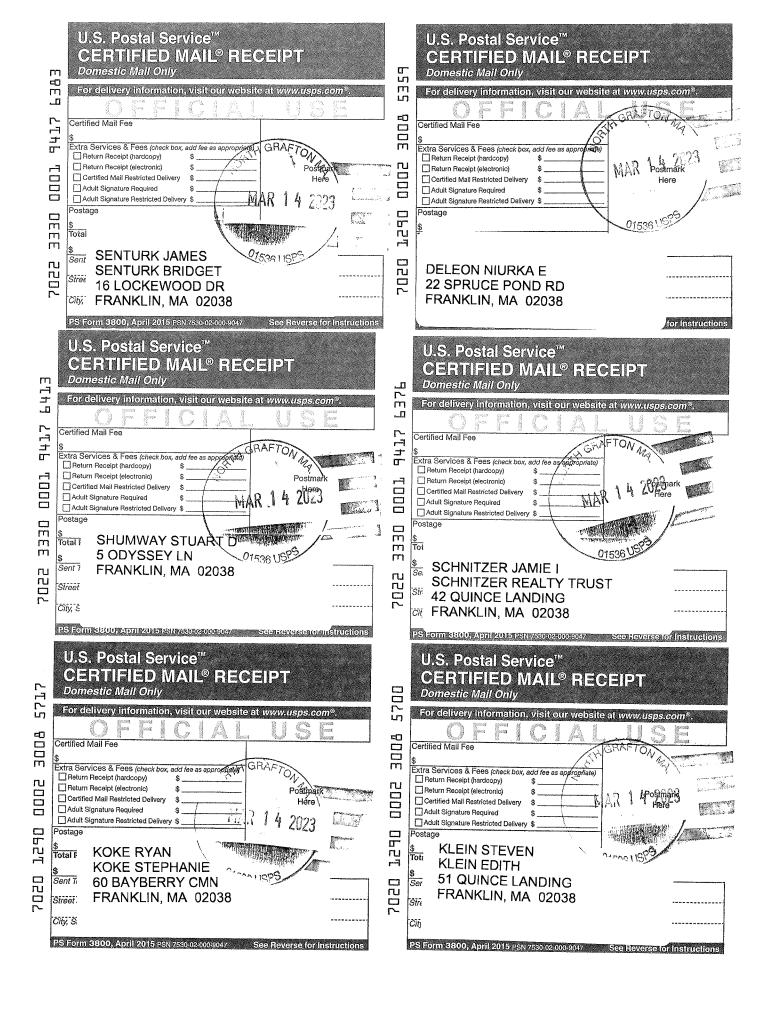
			4
	·		

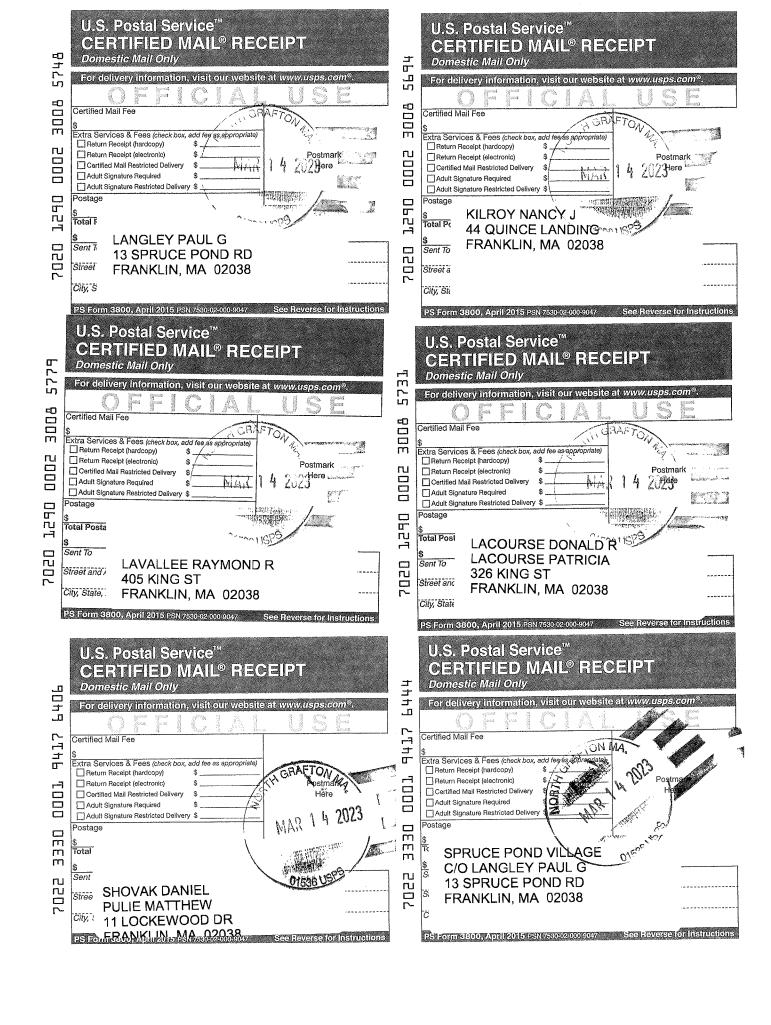


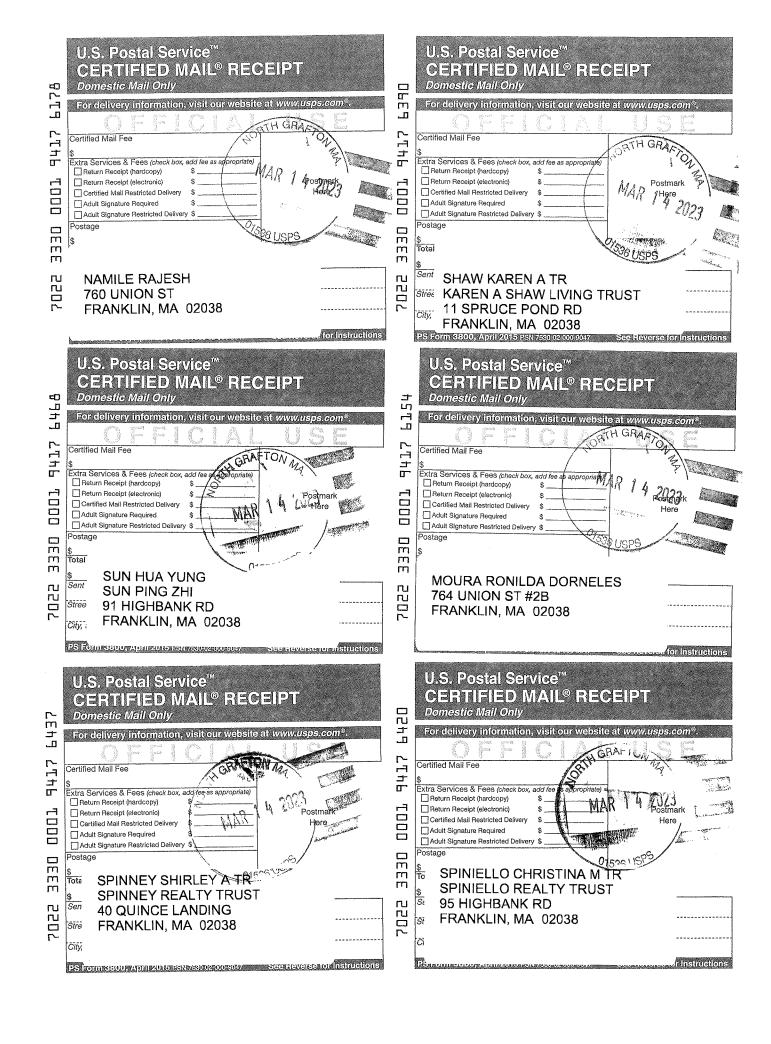


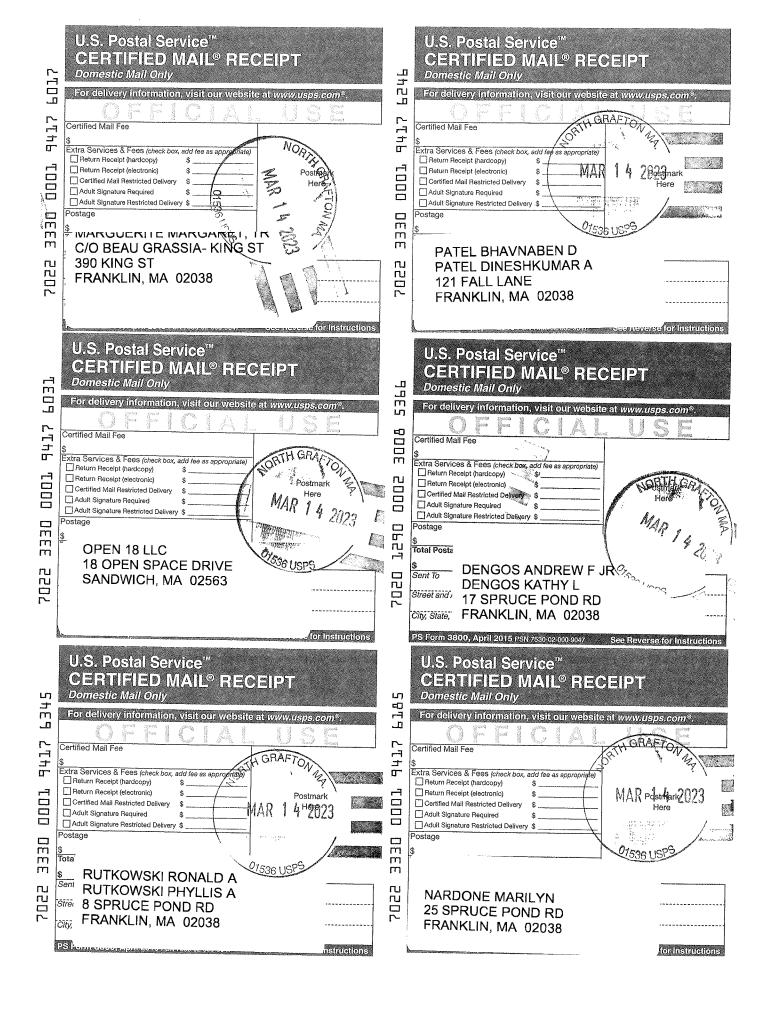


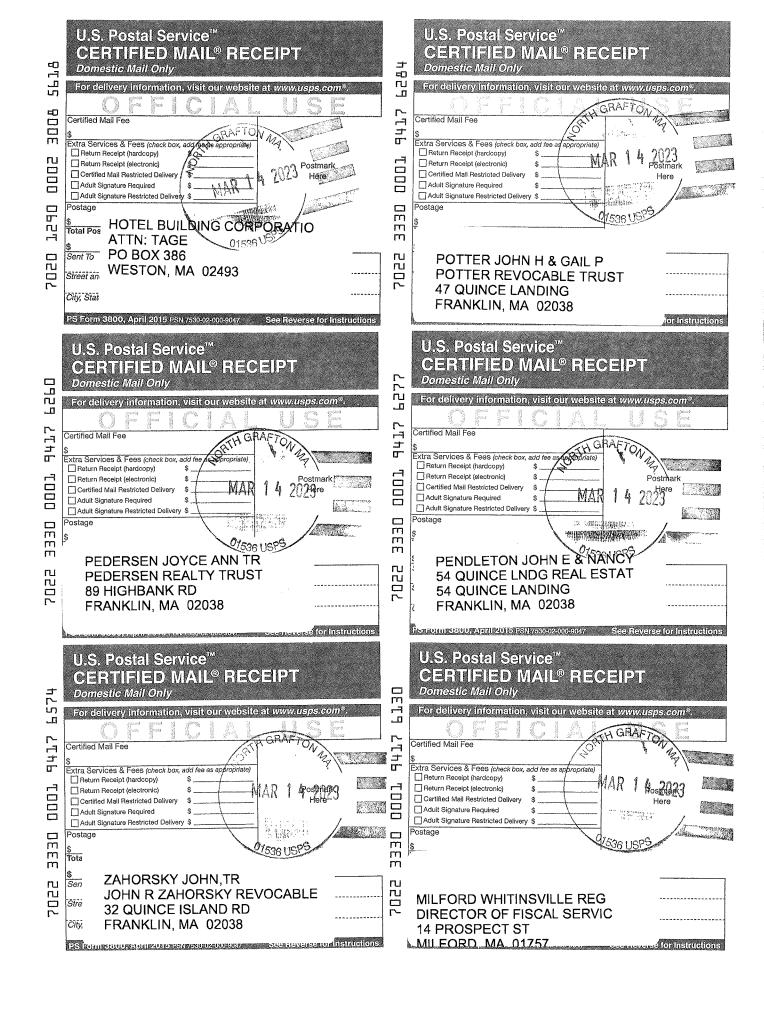


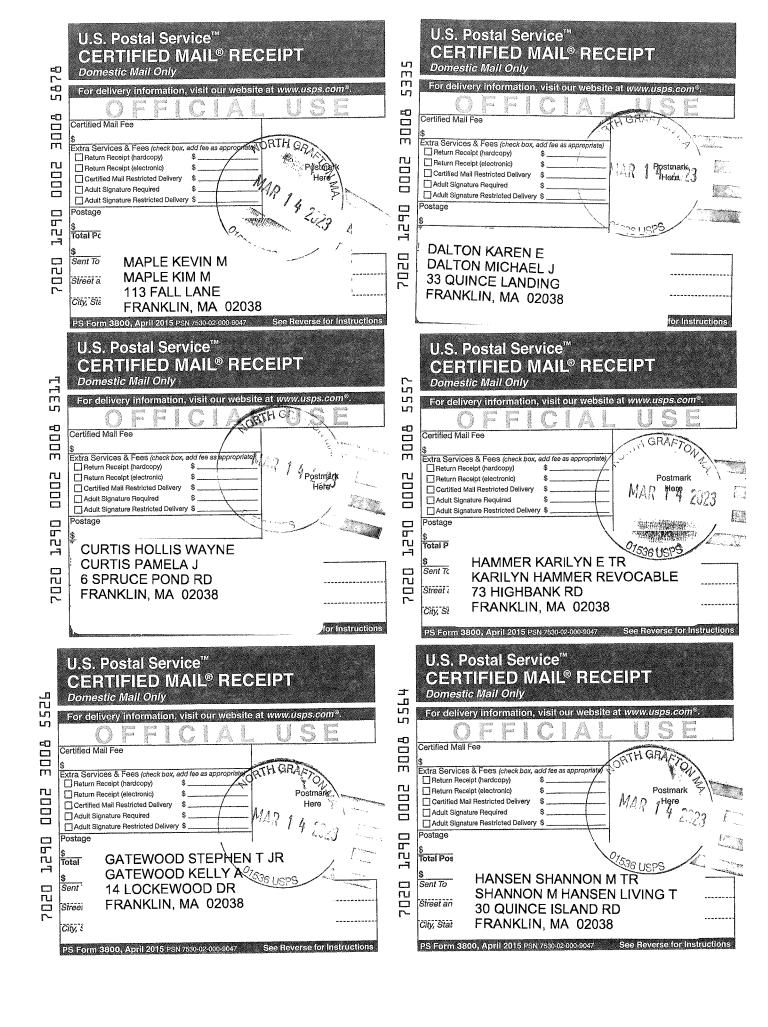


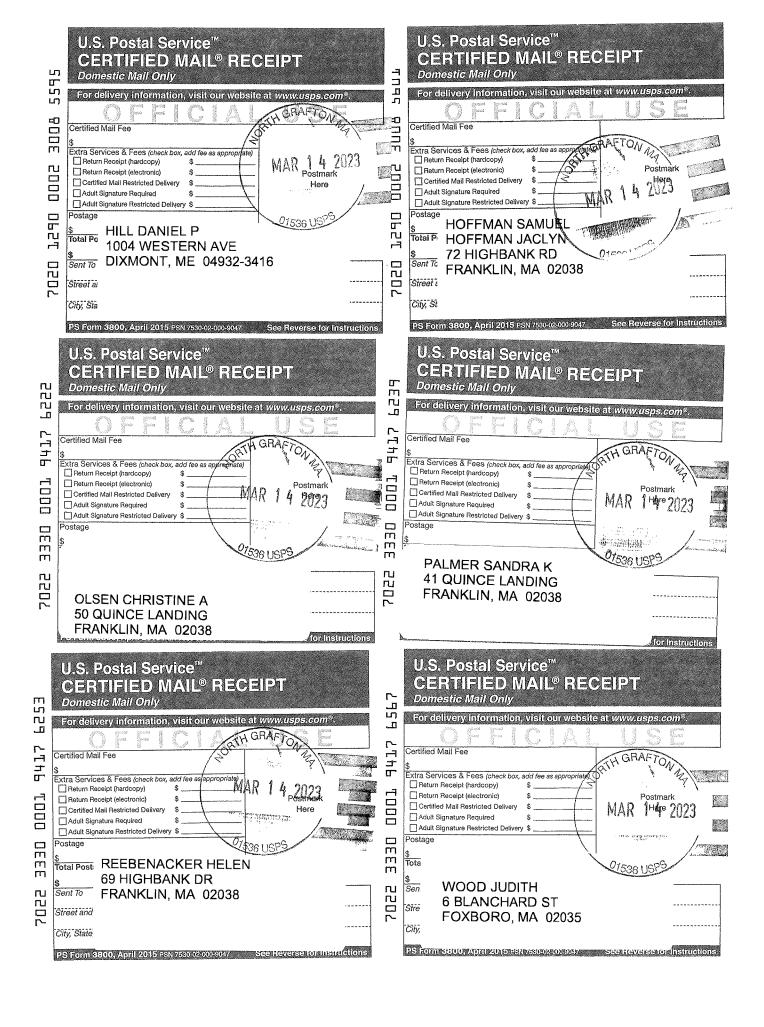


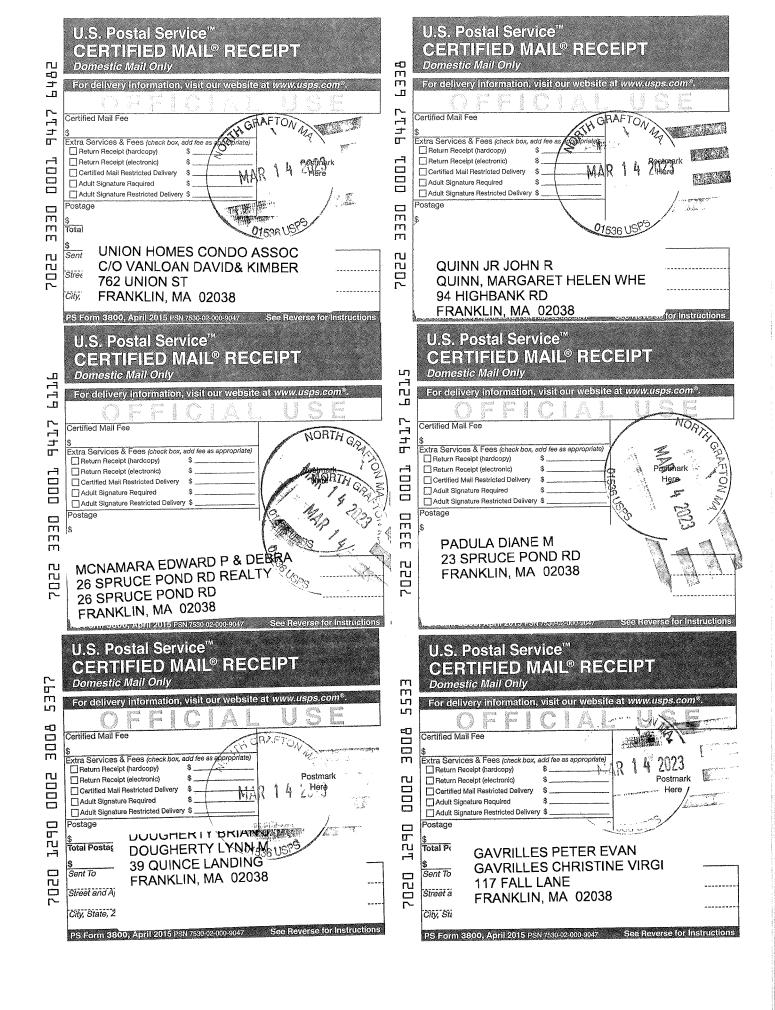


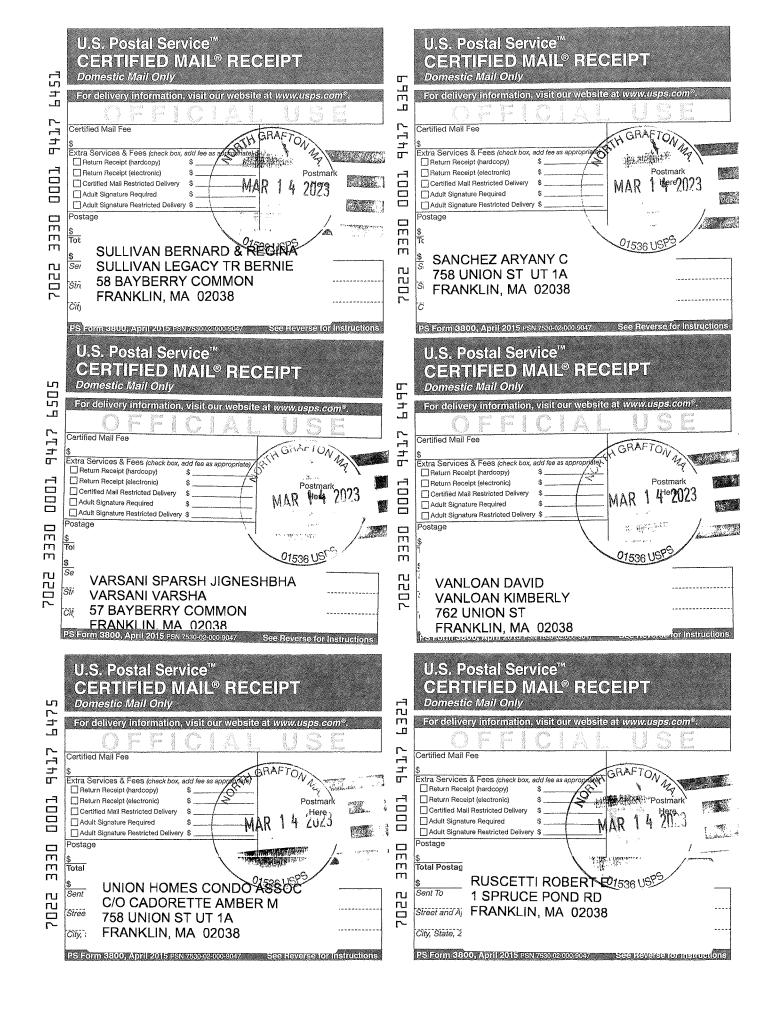


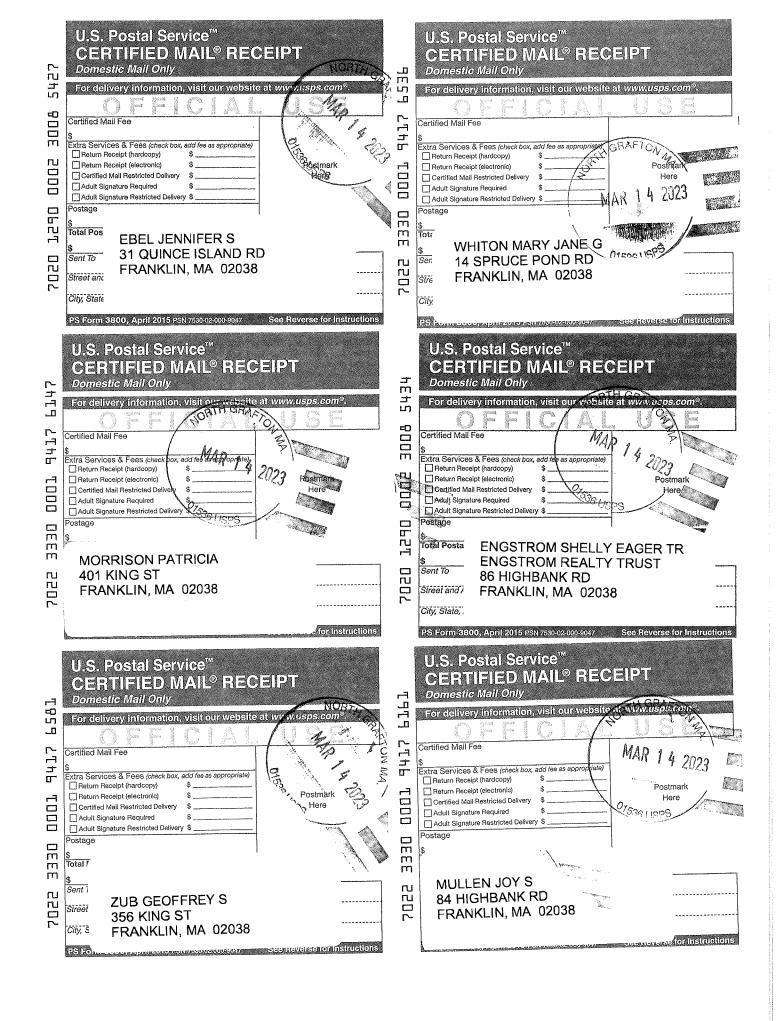


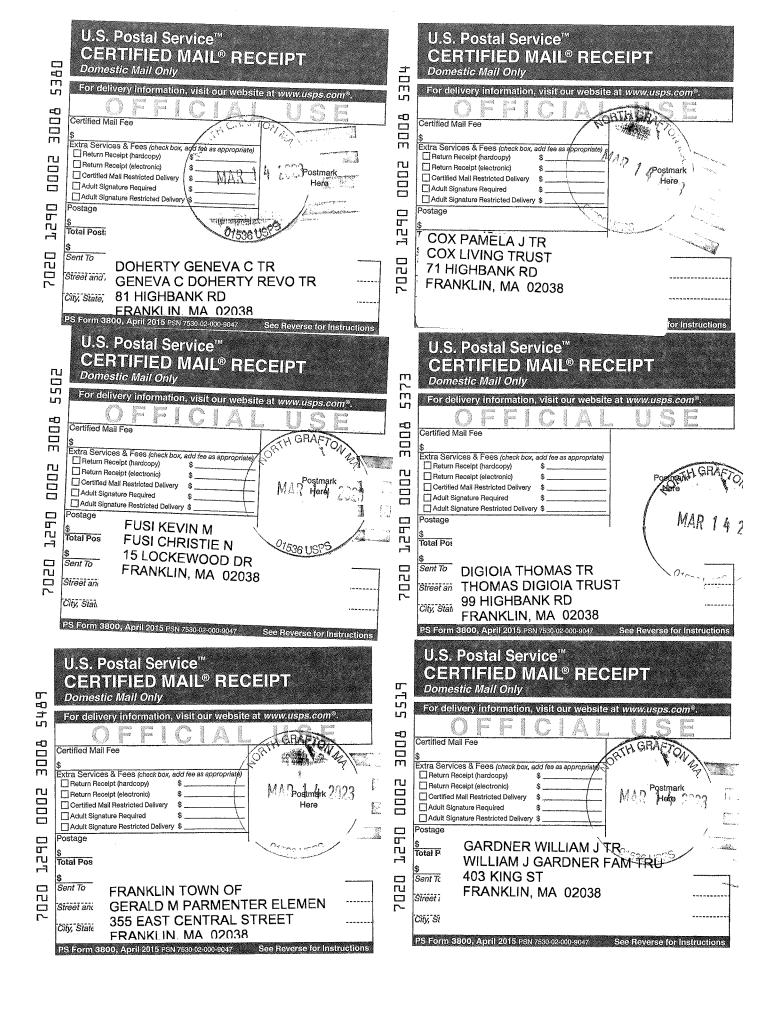


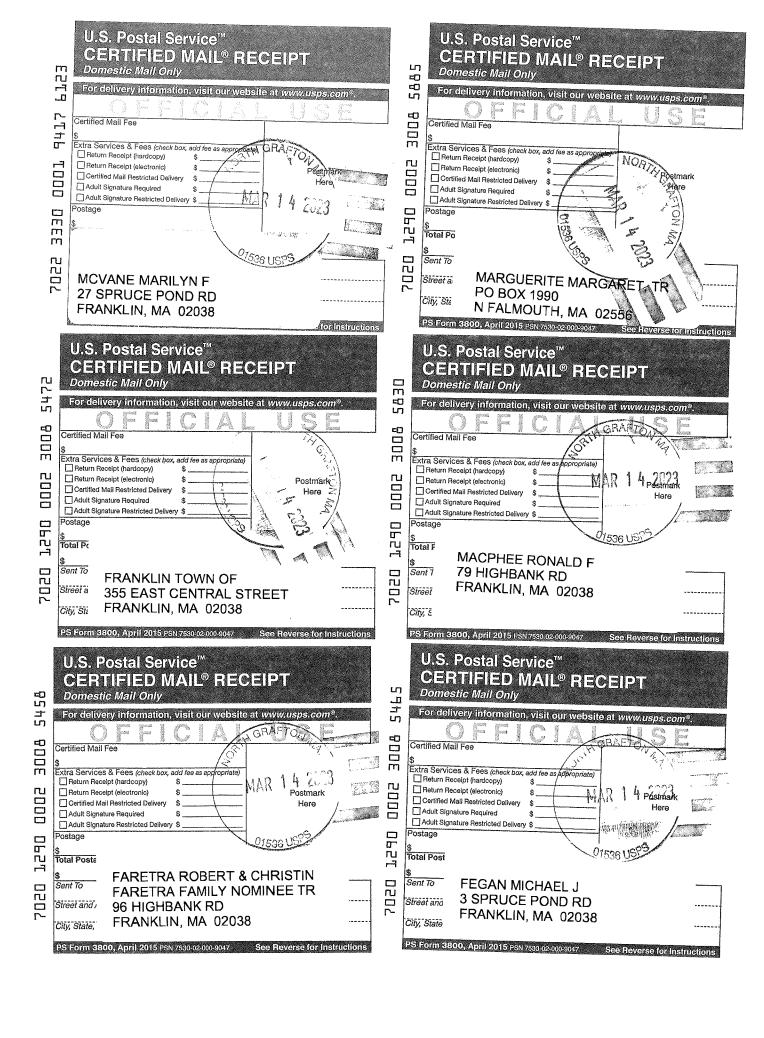


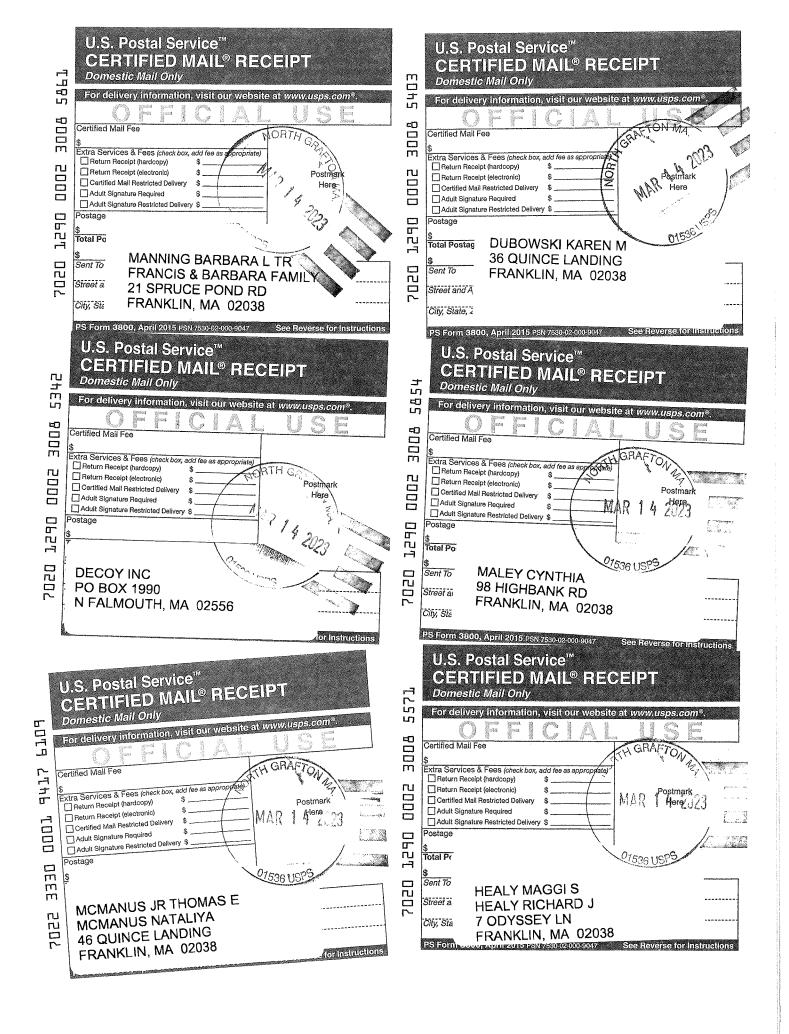


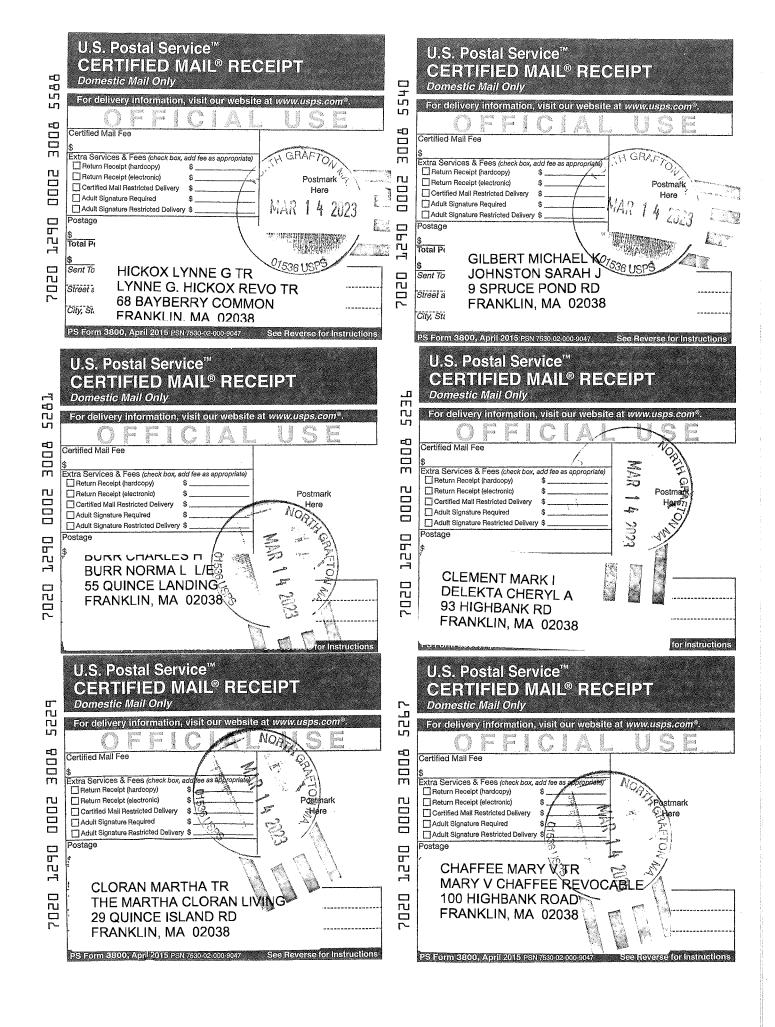


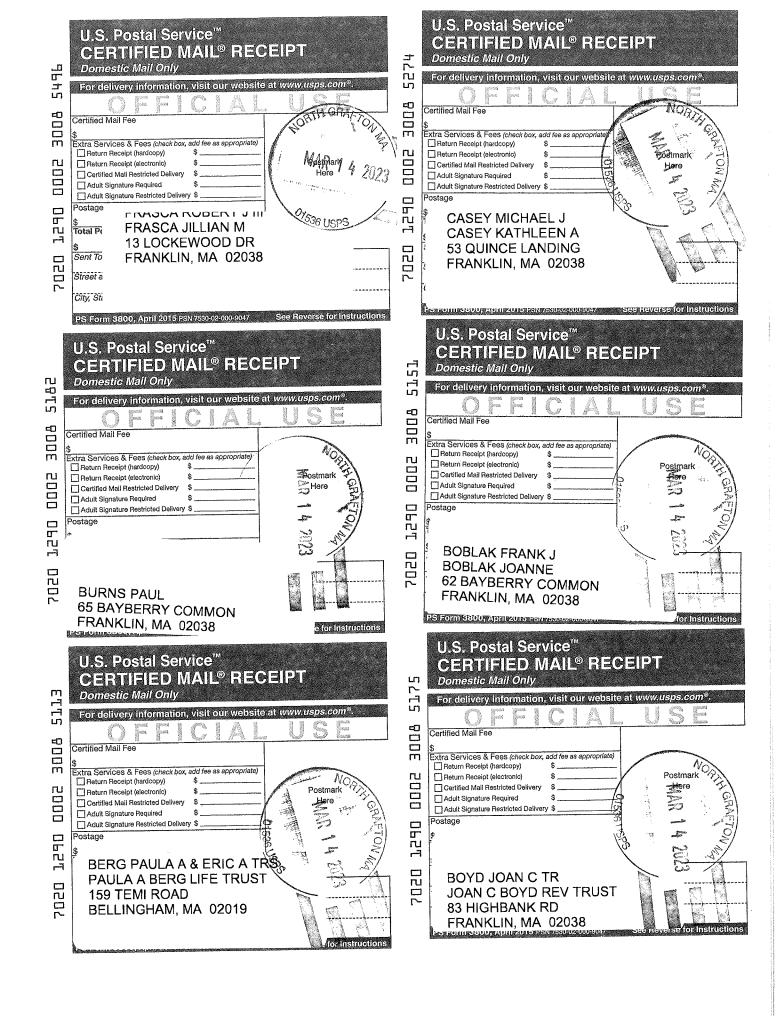


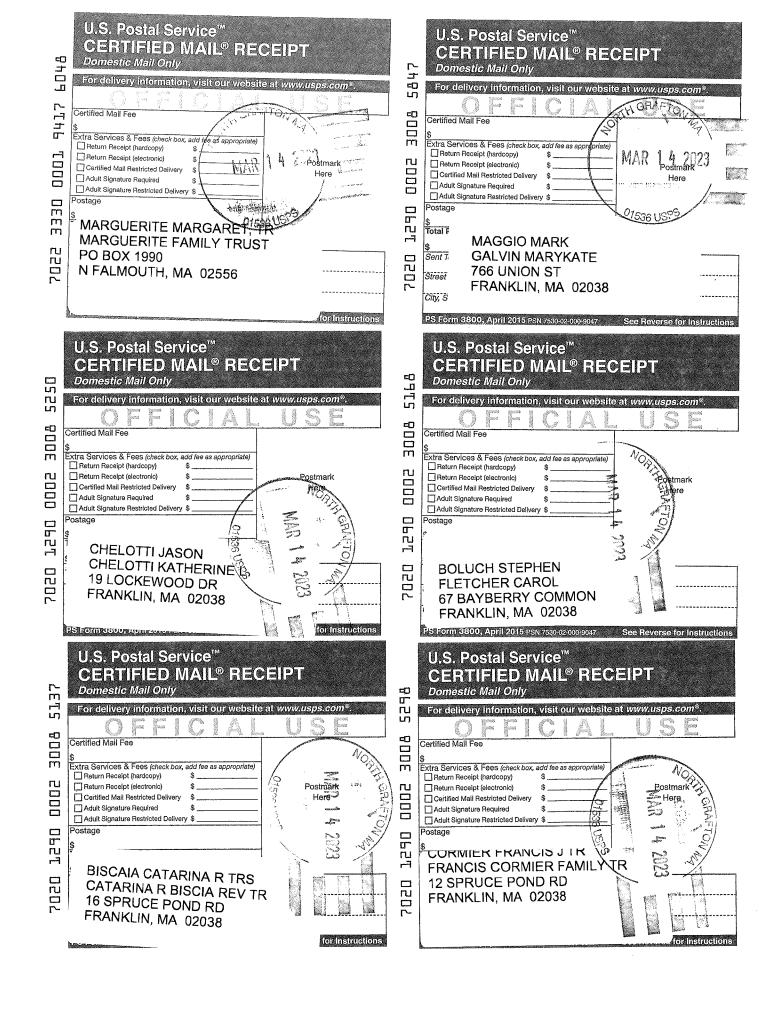


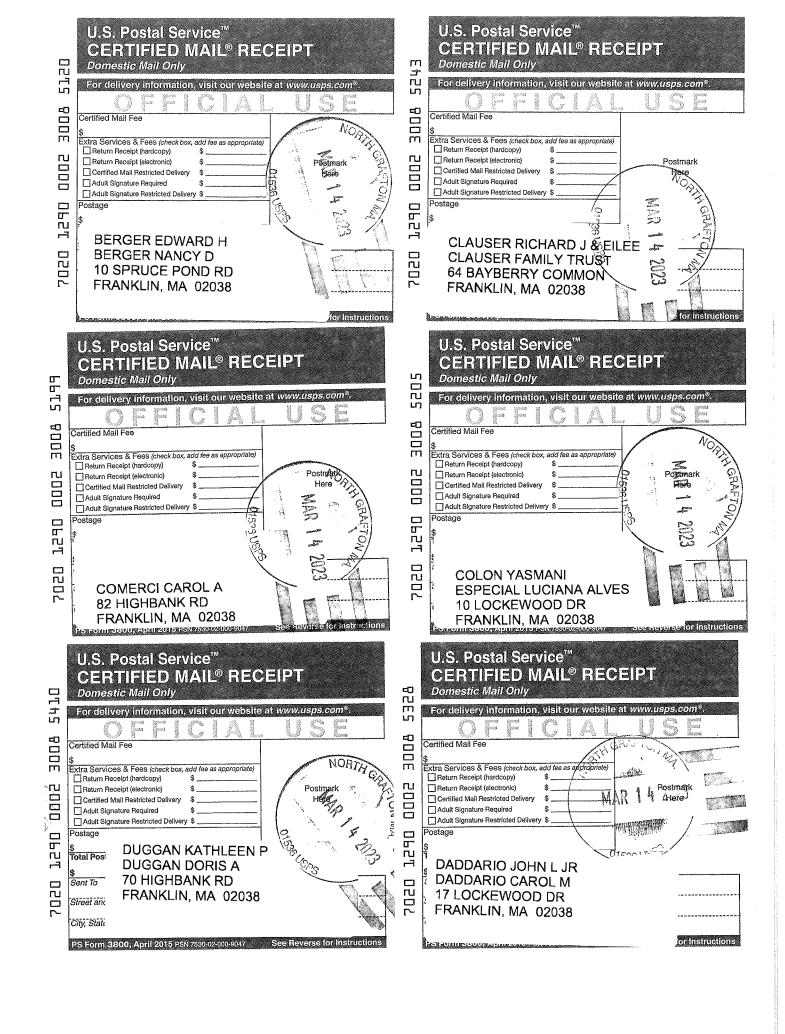


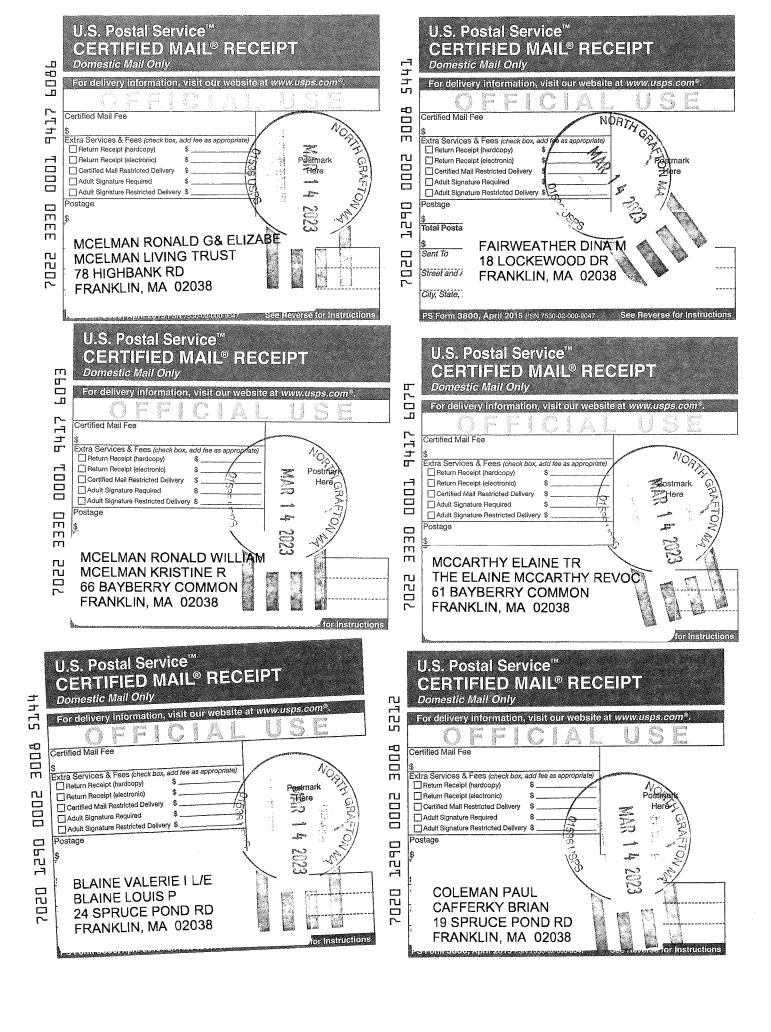


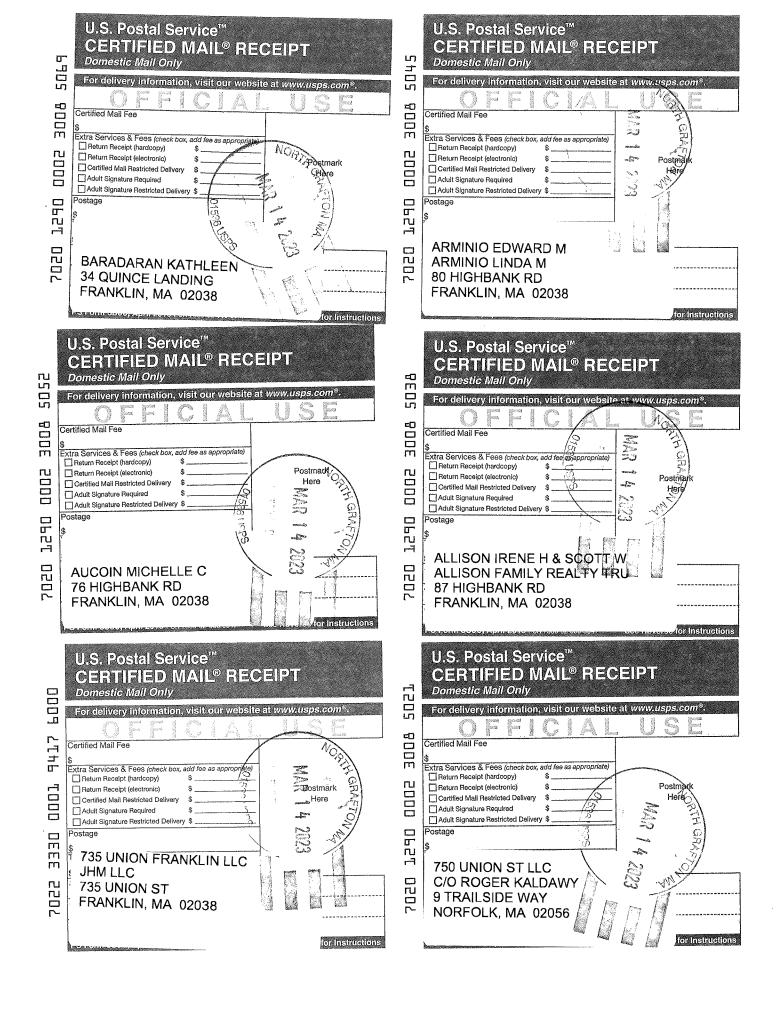


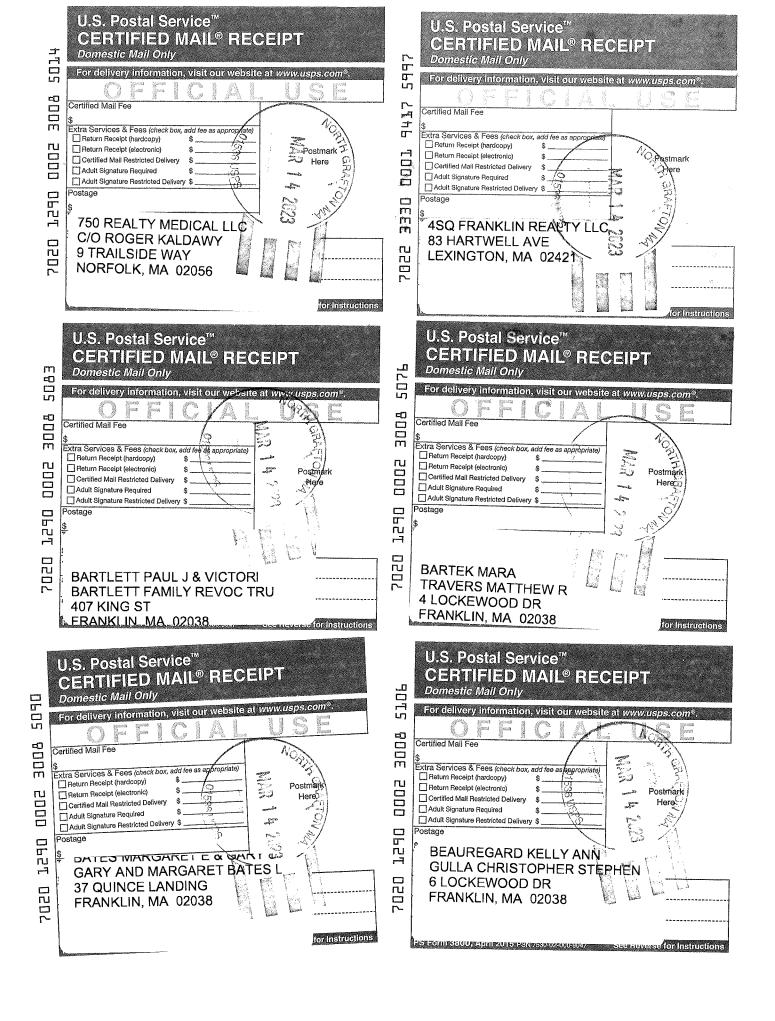










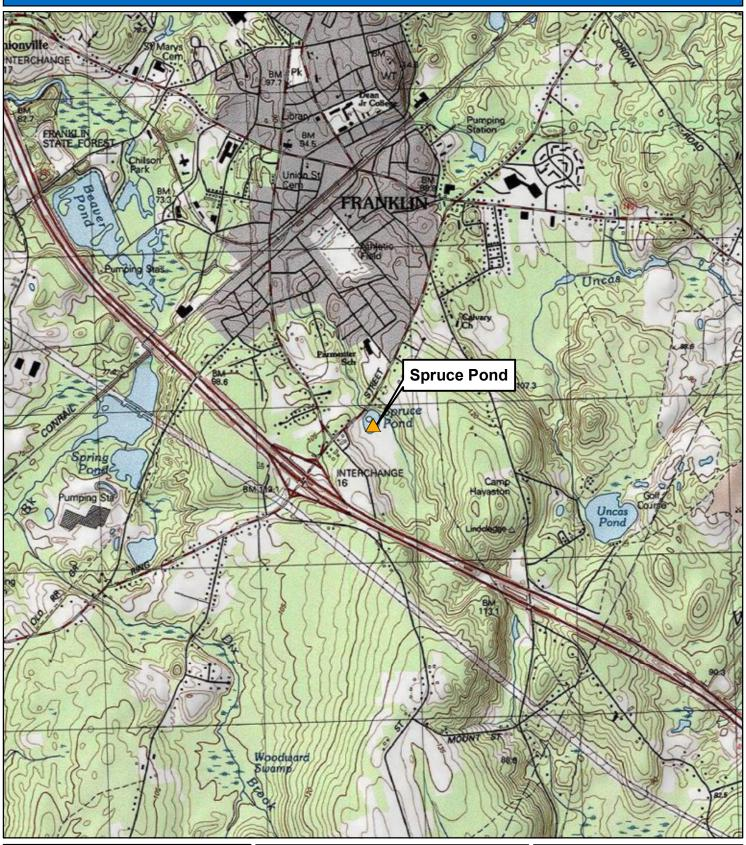


5724 1290 3008 5649 7020 0002 1540 0002 3008 7020 Total Po ☐ Return Receipt (electronic) \$...
☐ Certified Mail Restricted Delivery \$...
☐ Adult Signature Required \$...
☐ Adult Signature Restricted Delivery \$... Sent To Certified Mail Fee Total Po Street au Extra Services & Fees (check box, PS Form 3800, April 2015 PSN 7500-02-000-9047 City, Sta ☐ Return Receipt (hardcopy)
☐ Return Receipt (electronic) City, Stat Street an Postage Certified Mail Fee ostage Certified Mail Restricted Delivery PS (#0) (II) 33:000, April 2015 PSN 7530-02-000-9047. xtra Services & Fees (check box, add fee as appro Domestic Mail Only Return Receipt (hardcopy) For delivery information, visit our website at www.usps.com CERTIFIED MAIL® RECEIPT U.S. Postal Service[™] For delivery information, visit our website at www.usps.com® Domestic Mail Only CERMIFIED WAIL® RECEIP! U.S. Postal Service" WEST STREET REALTY JONES IRENE S, TR 74 HIGHBANK RD KRAVATAS MAUREEN T TR MAUREEN T KRAVATAS REVOC FRANKLIN, MA 02038 FRANKLIN, MA 02038 38 QUINCE LANDING See Reverse for Instructions See Reverse for Instructions 9417 9417 7022 3330 0001 6314 6055 3330 0001 7022 Certified Mail Fee Postage Certified Mail Fee Postage Certified Mail Restricted Delivery \$

Adult Signature Required
Adult Signature Restricted Delivery \$ extra Services & Fees (check box, add fee as appropriate) Adult Signature Restricted Delivery Certified Mail Restricted Delivery ☐ Return Receipt (electronic) Extra Services & Fees (check box, add fee as appropriat Adutt Signature Required Return Receipt (electronic) Return Receipt (hardcopy) For delivery information, visit our website at www.usps.com® For delivery information, visit our website at www.usps.com®. U.S. Postal Service" OERTHED WAIL® U.S. Postal Service" Domestic Mail Only FRANKLIN, MA 02038 **63 BAYBERRY COMMON** MORGANELLI MATTHEW PLAINVILLE, MA 025762 164 WASHINGTON ST PVG ONE LLC 10000 KGRAFTOW. 01506 150 Hers 3 for Instructions for instructions

ATTACHMENT D





Spruce Pond Franklin, MA Norfolk County 42.06784°, -71.39565°



Spruce Pond

0 1,500 3,000 Feet Map Date: 05/31/18 Prepared by: MS Office: SHREWSBURY, MA

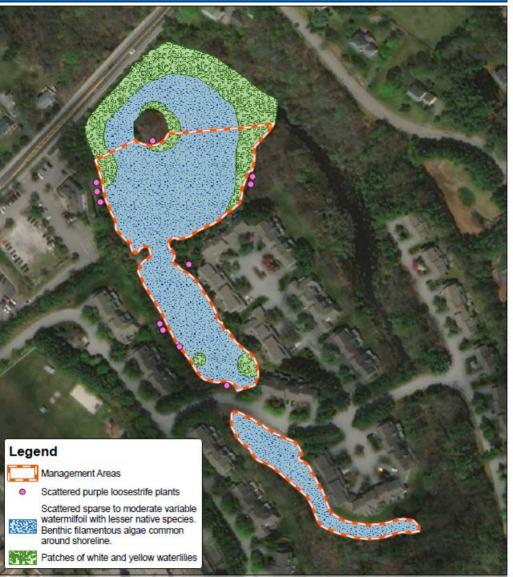
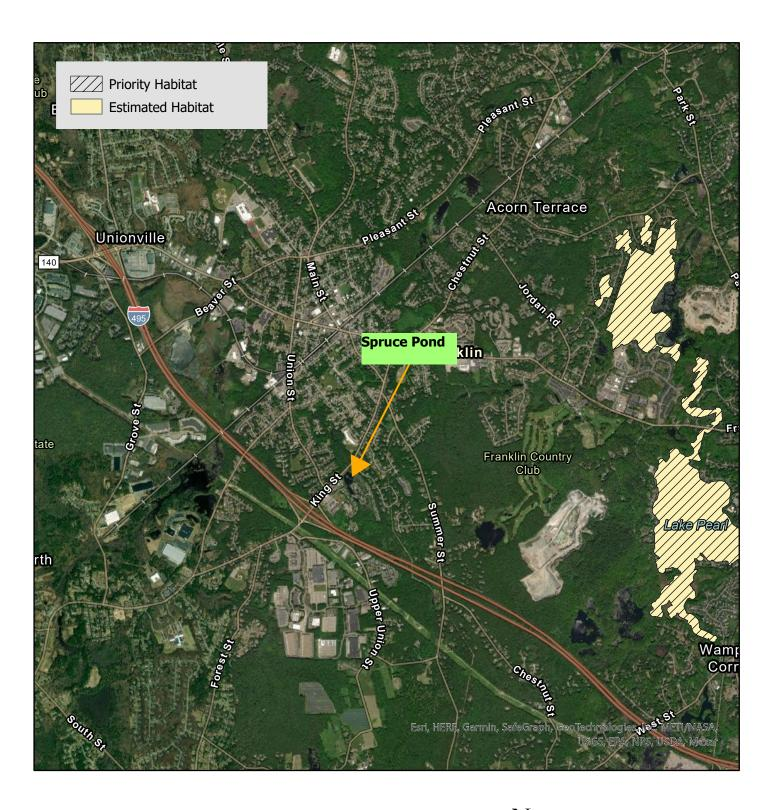


Figure: NHESP MAP





Spruce Pond Franklin, MA 42.06825/-71.395806

Spruce Pond

0 0.25 0.5 1 Miles



Map Date: 2/23/2023 Created By: MN

Office: Shrewsbury, MA

ATTACHMENT E

Herbicide/Algaecide Information

Detailed information herbicides proposed in this NOI can be found at the **Massachusetts Department of Conservation and Recreation**, **Lakes and Ponds Program website**. There are links under the Publications tab to the "Generic Environmental Impact Report for Eutrophication and Lake Management in Massachusetts" and the "Practical Guide to Lake Management in Massachusetts."

http://www.mass.gov/eea/agencies/dcr/water-res-protection/lakes-and-ponds/

Additional information on these herbicides can be found at the **Massachusetts Department of Agricultural Resources website**

http://www.mass.gov/eea/agencies/agr/pesticides/aquatic-vegetation-management.html